
NEVADA FISHING REGULATIONS



Trout to Table: Fish Recipes – Page 6
RV-Friendly Fishing Spots Along Interstate 80 – Page 10
Fly Fishing for Beginners – Page 14

GET OUTSIDE

BUYING YOUR FISHING AND HUNTING LICENSE OR REGISTERING YOUR BOAT HAS NEVER BEEN EASIER WITH NDOW'S LICENSE SIMPLIFICATION AND STREAMLINED LICENSING WEBSITE.

SCAN THE QR CODE TO PURCHASE YOUR LICENSE FROM YOUR SMART DEVICE.

NDOWLICENSING.COM



NEVADA FISHING REGULATIONS

CONTENTS

2022

| Licenses, Permits, and Fees4 |
|--|
| Trout to Table |
| RV-Friendly Fishing Spots10 |
| Fly Fishing For Beginners14 |
| Selected Game Fish of Nevada16 |
| Regional Fish Stocking Reports18 |
| Fishable Waters Maps20 |
| Species List by Region, ADA locations, |
| and AIS Inspection Stations |
| Statewide Regulations32 |
| Reglas de Pesca35 |
| Accessible (ADA) Fishing in Nevada |
| Eastern |
| Southern42 |
| Western44 |
| Wildlife Management Area Regulations48 |
| Boating Regulations50 |
| Eagle Valley Reservoir53 |
| Nevada "Native Fish Slam" Entry Form54 |
| Trophy Fish Entry55 |
| Record Fish of Nevada56 |

STATE OF NEVADA

Steve Sisolak, Governor

STATE BOARD OF WILDLIFE COMMISSIONERS

Tiffany East, **Chairwoman** Tom Barnes, **Vice Chairman** Jon Almberg, Tommy Caviglia, Casey D. Kiel, David McNinch, Ron Pierini, Shane Rogers, and Alana Wise.

NEVADA DEPARTMENT OF WILDLIFE

Tony Wasley, **Director** Chris Crookshanks, **Fisheries Division Chief** Chris Vasey, **Conservation Education Division Chief** Mike Maynard, **Chief Game Warden**

Advertising in this publication lowers production costs. NDOW does not benefit financially from the advertising in this or any other NDOW publication.

ON THE COVER:

Brown trout occur in about 112 waterways in Nevada, and can weigh more than 20 pounds.

NOTE: Changes to regulations are marked in *blue*, *bold italics*.

CONGRATULATIONS

to the winners of the 2021 Nevada Free Fishing Day Poster Contest!







JOEE RIVERA

REMY GUECO

FREE FISHING DAY June 11, 2022





MESSAGE

The passion and fervor conjured by something so simple as a person and a fish being briefly connected by a rod, line, and hook is astonishing. But is the connection really that simple? Many of us have deeply meaningful fishing memories, whether it be finally landing that whop-

per or seeing the wonder and overwhelming gratification on a child's face as they reel in their first fish. There's just something special about how people from all across this state—using an abundance of different methods on an incredibly diverse selection of bodies of water—can all gain similar satisfaction from the art of fishing.

Fishing isn't just about what nature gives us, though; it's also about what we give in return. Our relationship with the fish—and all animals in this great state—is so deeply reciprocal. Time spent fishing with family, friends, or even just in the solace and company of Mother Nature is a great gift, and we must return this gift to nature by doing things like practicing leave-no-trace ethics, ensuring sustainable fishing methods, and respecting and enjoying the catch.

Speaking of enjoying the catch, as more and more people rely on sourcing their own sustainable, local, and organic food sources from nature, we wanted to share with you some of our favorite recipes for preparing and cooking wild-caught Nevada gamefish; check out that story on page 6. We're also embracing travel this year with an article about RV-friendly fishing spots along Interstate 80 on page 10, and helping those interested in learning how to fly fish to select their gear on page 14. Plus, flip to page 53 for an article about one of southeastern Nevada's most-historic fishing locales.

I hope this issue provides a wealth of helpful information that inspires your next Nevada fishing adventure. And while you're out there, remember everything that nature gives us. What will you give back?

Tony Wasley Director, Nevada Department of Wildlife



EST. S 2004 J.E. GRIFFIN PUBLISHING Williamstown, MA | Birmingham, AL

About This Guide

This high-quality guide is offered to you by the Nevada Department of Wildlife through its unique partnership with J.F. Griffin Publishing, LLC.

The revenue generated through ad sales significantly lowers production costs and generates savings. These savings translate into additional funds for other important agency programs.

If you have any feedback or are interested in advertising, please contact us at 413.884.1001 or at www.JFGriffin.com

Graphic Design: Jon Gulley, Dane Fay, John Corey, Evelyn Haddad, Chris Sobolowski



This guide is also available online at eRegulations.com

REGIONAL OFFICES

Western Region

allo

Winnemucca

Esmeralda

WESTERN REGION OFFICE

1100 Valley Rd. Reno, NV 89512 (775) 688-1506

EASTERN REGION OFFICE

60 Youth Center Rd. Elko, NV 89801 (775) 777-2300

SOUTHERN REGION OFFICE

3373 Pepper Lane Las Vegas, NV 89120 (702) 486-5127

ELY OFFICE

1218 N. Alpha St. Ely, NV 89301 Phone: (775) 289-1655 ext. 21 (Hours subject to change, please call ahead.)

FALLON OFFICE

380 West B. St. Fallon, NV 89406 (775) 423-3171 (Hours subject to change, please call ahead.)

WINNEMUCCA OFFICE

705 4th St., Suite A Winnemucca, NV 89445 (775) 623-6565 (Hours subject to change, please call ahead.)

HOW TO USE THIS GUIDE

- 1. The first part of the guide has stories about where to fish, and what NDOW has been doing to improve fishing in Nevada.
- 2. The center of the Guide includes our Fishable Water Maps for each region.
- 3. The back of the Guide has our general regulations, as well as regulations by region.

Thanks for reading! Still want more?

Visit ndow.org or follow us on social media!



This publication receives federal funding through the Sport Fish Restoration Program as educational material. Federal Laws prohibit discrimination on the basis of race, color, national origin, age, disability, and sex. If you believe you have been discriminated against in any NDOW program, activity, or facility, please write to the following:

Director Nevada Department of Wildlife 6980 Sierra Center Parkway, Suite 120 Reno, NV 89511 U.S. Fish and Wildlife Service Diversity Program Manager 4401 North Fairfax Drive, MS: 7072-43 Arlington, VA 22203



This publication contains only a synopsis of the fishing laws for the state of Nevada. Complete text of the laws and regulations may be obtained by contacting the Nevada Department of Wildlife or by checking our website at *ndow.org.* Fishing regulations are effective Jan. 1, 2022 - Dec. 31, 2022.

Lincoln

Vegas

Eastern Region

Southern Resion

LICENSES, PERMITS, AND FEES

Purchase your license at ndowlicensing.com.

RESIDENT COMBINATION LICENSE FEES

Combination licenses are valid for fishing and hunting. Hunter privileges are not valid without completing a certified hunter education course, and proper documentation has been submitted to NDOW.

| LICENSE | DESCRIPTION | TOTAL VALUE |
|---|--|-------------|
| Combination License | Valid for 1 year beginning the date of purchase. For persons 18 years of age and older at the time of purchase. | \$75 |
| Serviceman's Specialty Combination License | Valid for 1 year beginning the date of purchase. For Nevada residents who are on active duty outside of Nevada. Applicant must show evidence of his or her duty assignment or show leave papers to the license agent. | \$15 |
| Severe Disability Specialty Combination License * | Valid for 1 year beginning the date of purchase. Initial application through NDOW only. | \$15 |
| Native American Specialty Combination License * | Valid for 1 year beginning the date of purchase. Resident Native American as defined in NRS 502.280. Must supply a letter of eligibility. Initial application through NDOW only. | \$10 |
| Disabled Veteran Specialty Combination License * | Valid for 1 year beginning the date of purchase. Nevada Resident and veteran who has incurred a service- connected disability of 50 percent or more. Initial application through NDOW only. | \$15 |
| Youth Combination License ** Youth Fishing License | Valid for 1 year beginning the date of purchase. For persons at least 12 years of age but less than 18 years of age at time of purchase. Youth Fishing License is offered only as the Youth Combination License. | \$15 |
| Senior Specialty Combination License | Valid for 1 year beginning the date of purchase. For persons 65 years of age or older with 6 months of continuous Nevada residency at the time of purchase. | \$15 |

* - Require first-time applicants to apply through NDOW offices only. Once their application is on file, these license holders will then be able to apply for future year's licenses online at *ndowlicensing.com*.

** – Hunter privileges are not valid without completing a certified hunter education course, and proper documentation has been submitted to NDOW.

RESIDENT FISHING LICENSE FEES

| LICENSE | DESCRIPTION | TOTAL VALUE |
|----------------------|--|-------------|
| Fishing License | Valid for 1 year beginning the date of purchase. For persons 18 years of age or older at the time of purchase. | \$40 |
| 1 Day Fishing Downit | Valid until midnight of the date specified. | \$9 |
| 1-Day Fishing Permit | Each Consecutive Day Added to a 1-Day Permit | \$3 |

Youth Fishing License is offered only as the Youth Combination License. See Resident Combination License Fees above.

NONRESIDENT COMBINATION LICENSE FEES

Combination licenses are valid for fishing and hunting. Hunter privileges are not valid without completing a certified hunter education course, and proper documentation has been submitted to NDOW.

| LICENSE | DESCRIPTION | TOTAL VALUE |
|--|---|-------------|
| Combination License | Valid for 1 year beginning the date of purchase. For persons 18 years of age and older at the time of purchase. | \$155 |
| Youth Combination License * Youth Fishing License | Valid for 1 year beginning the date of purchase. For persons at least 12 years of age but less than 18 years of age upon payment. Youth Fishing License is offered only as the Youth Combination License. | \$15 |
| 1-Day Permit to Fish and hunt | Valid until midnight of the date specified. | \$23 |
| upland game birds and migra- tory game birds | Each Consecutive Day Added to 1-Day Permit to Fish and Hunt Upland and Migratory Game Birds. | \$8 |

* - Hunter privileges are not valid without completing a certified hunter education course, and proper documentation has been submitted to NDOW.

| NONRESIDENT | FISHING LICENSE FEES | |
|----------------------|--|-------------|
| LICENSE | DESCRIPTION | TOTAL VALUE |
| Fishing License | Valid for 1 year beginning the date of purchase. For persons 18 years of age and older at the time of purchase. | \$80 |
| Interstate Boundary | Valid for 1 year beginning the date of purchase. | \$30 |
| Water License | (To fish solely in the reciprocal waters of the Colorado River, Lake Mead, Lake Mohave, Lake Tahoe and Topaz Lake) | \$30 |
| 1-Day Fishing Permit | Valid until midnight of the date specified. | \$18 |
| 1-Day Fishing Permit | Each Consecutive Day Added to a 1-Day Permit | \$7 |

NEVADA SPECIAL FISHING PERMIT

| LICENSE | DESCRIPTION | TOTAL VALUE |
|-------------------------------|---|-------------|
| Nevada Special Fishing Permit | Eligible non-profits include: clubs, foundations, programs, educational institutions or other social groups oper- ated for the benefit of children or that will use the permit for the benefit of adults with disabilities; for mental health facilities, facilities for juveniles, rehabilitation, older persons, and foster care facilities. Permits for entire non-profit organization when supervised by the non-profit officer or employee with a valid fishing license. New applicants submit descriptive letter of services provided by their institution or organization, and documented proof of non-profit status. Issued through NDOW Headquarters Office only. | |

LICENSES, PERMITS, AND FEES

QUALIFICATIONS FOR RESIDENT LICENSES, TAGS AND PERMITS

A person is considered a resident of the State of Nevada if they maintained permanent residence in the state for the past six months and did not purchase a resident license from any other state. (Refer to NRS 502.015)

A nonresident student attending an institution of higher learning within Nevada is eligible for a resident license if they were physically present in Nevada for the past six months and did not purchase a resident license from any other state. (Refer to NRS 502.015)

SOCIAL SECURITY NUMBER

Laws regarding child support mandate that any person who is required by federal law to have a social security number must provide the number to obtain a business, occupational or recreational license. Federal Law – Public Law 104 – 193; Nevada Statute – NRS 502.063, 503.5833, 504.390.

ACTIVE MEMBERS OF THE ARMED FORCES

Active members, permanently assigned to the state of Nevada and spouses and dependents, may obtain a fishing license at the same cost as Nevada residents. (Refer to NRS 502.070)

DID YOU KNOW?

Nevada may be the driest state, but it is home to more than 200 lakes and reservoirs and 600 streams and rivers, which provide nearly 400,000 surface acres of fishing opportunities!



CLEAN, DRAIN & DRY YOUR WATERCRAFT

PULL YOUR PLUG – NAC 488.526 requires the owner, operator or person in control of any vessel must ensure that the drain plugs, drain valves and any other devices used to control the draining of water remain open while transporting the vessel on public roads in the State of Nevada.

CLEAN Remove all mud, plants and animals from every part of your boat. DRAIN Remove all drain plugs and water from your boat including live-wells, ballast, hull, and engine-cooling water when you leave the waterbody

DRY Allow boat, equipment, and gear to completely dry before deploying into another waterway.

TOTABLE

SUSTAINABLE FINNED FOOD SOURCES AWAIT IN THE SILVER STATE

By Eric Cachinero

Long after the 5 a.m. alarm; long after beating the earliest rays of dawn to a favorite fishing spot; long after the explosive elation of a bouncing rod and a successful catch; long after the stringer, and the cleaning, and the old Coleman cooler; long after the cold one at the end of a day's "hard work" fishing comes the real work—preparing and cooking a meal. The experience is as sacred and special as the catch, and even with a million recipes for preparing a fresh-caught meal, many anglers find themselves without the culinary resources necessary to cook their catch.

The best part: It doesn't have to be gourmet to be delicious. Sure, the trout tomato bouillabaisse or Chilean sea bass with black truffle beurre blanc might exist in the repertoire of the fanciest chef, but here in Nevada, we make a little go a long way, especially when it comes to using simple ingredients to prepare a sustainable, local, organic, and—most importantly—tasty food source.

The following recipes have been hand-selected with these standards in mind. All the angler needs to do is to grab some fishing gear, purchase a license, and catch some fish. Try these recipes as-is or add your own flare or ingredients, but most importantly, remember that some of nature's tastiest harvest can be found right out your back door, or in this case, right off your back dock.

TROUT TO TABLE | 7

PAN-FRIED TROUT

Recipe provided by NDOW Public Information Officer Eric Cachinero

I like cooking my trout straight in the pan (cast iron works best), with the skin still on, heads and tails attached, and bones still in the fish. If the fish are too large for your pan (lucky you), they can be cut to fit. This recipe also works well when cooked over the campfire, either in cast iron or on a food-safe grate. Once cooked, if the meat is pulled at a 45-degree angle toward the tail, the inedible bones will stay intact and not end up in your mouth.

INGREDIENTS

- 3-4 trout whole
- 1 teaspoon Salt
- 1 teaspoon Black Pepper
- 1/2 teaspoon Rosemary
- 1/2 teaspoon Sage
- 1/2 teaspoon Garlic Powder
- 1/2 teaspoon Onion Powder
- 1/2 teaspoon Dill
- 1/2 teaspoon Paprika
- 1/4 teaspoon Cayenne Pepper (if desired)
- A couple squeezes of fresh lemon
- 1/4 cup olive oil

тне соок

- 1. On a plate, mix salt, pepper, rosemary, sage, garlic powder, onion powder, dill, and paprika so they're well blended.
- 2. Add 1/4 cup or so of olive oil to a cast iron pan and heat over mediumhigh heat.
- 3. Rub fish down with a light coat of olive oil before setting them on your seasoning plate and applying a generous amount of spice blend, both to the inside and outside of the fish.
- 4. Once the olive oil becomes less viscous and begins to shimmer, lay seasoned fish on its side in the pan and let cook for 4-8 minutes, depending on thickness of the fish. Once golden brown, flip the fish with a spatula and cook another 4-8 minutes.
- 5. Check inside the belly to make sure the fish is cooked on the inside and flakes easily with a fork.
- 6. Plate and add a couple squeezes of lemon juice over the top and serve with rice, salad, and/or a baked potato.





Above: The trout is seasoned before cooking. Below: Pan-fried trout is served with grilled venison backstrap, sautéed onions, and steamed broccoli.





HONEY-SOY MARINADE

Recipe provided by NDOW Wildlife Staff Specialist Jasmine Kleiber

This is a versatile recipe you can use while in the field or once you're home. Whole fish, fillets, head on or off-it's great no matter what! This marinade works well with any wild-caught fish and can be used as a quick marinade or left on overnight in the fridge. I highly recommend using salted butter and a local darker honey (alfalfa honey is my favorite) to add fat and flavor. The grill marks from an open fire or smoker will caramelize the honey and taste wonderful, but you can cook the fish in a skillet too and it's great.

8 ounces shredded Mexican cheese blend

8 ounces red pepper hummus

INGREDIENTS

- 1 pound fresh fish filet or pieces
- 2 tablespoons melted salted butter (Use real butter! Don't sub olive oil)
- 2 tablespoons local alfalfa honey .
- 1/2 lemon, juiced
- 1 tablespoon reduced-sodium soy sauce
- 1/2 teaspoon fresh ground pepper
- 3 cloves garlic, crushed and minced
- 1/8 teaspoon fresh ground ginger (optional)

THE COOK

- 1. Mix butter, honey, lemon, soy sauce, pepper, garlic, and ginger and marinade fish at least an hour (longer if you have time).
- 2. Grill on medium-high for 2-3 minutes on each side depending on thickness of fish. If skin on, grill skin-side down first. If you are using a whole fish, you can steam in foil, smoke on a cedar plank, or use a fish basket to grill. I highly recommend an open flame of some sort rather than pan grilling.

LAKE TO LUNCH STRIPER TACOS

Recipe provided by NDOW Southern Region Angler Educator Abbey Czarnecki

Striper tacos can be created with a few ingredients and a one-pound fish. These tacos can be eaten right on the lake after catching your fish or taking home after a long day on the water. This is a fresh twist on a simple taco night with the family.

INGREDIENTS

- 1 pound striper filets
- 1 package taco seasoning
- 3 limes
- 1/2 cup olive oil
- 12 tortillas (flour or corn)
- 1 bag of tri-colored shredded cabbage

THE COOK

- 1. In a large bowl, mix striper filets in taco seasoning, lightly covering the fish, then set aside.
- 2. Put 1/2 cup olive oil into a large skillet and heat to medium. Once the oil is ready, slowly add in seasoned striper filets. Brown each side for two minutes, then transfer to a resting plate.
- 3 Brown tortillas to the desired temperature and set aside. Now build your taco! Take a cooked tortilla, place a strip of hummus across the center, then add striper. Top with sour cream, cilantro, and lime!



1 bunch cilantro

1 bunch green onion

Sour cream (optional)

2022 NEVADA FISHING REGULATIONS

TROUT TO TABLE

SMOKED RAINBOW TROUT

Recipe provided by hunter, author, and chef Kristy Crabtree. Check out her recipes at nevadafoodies.com.

Smoked trout is a delicacy around our home. I found that brining the fish with salt, brown sugar, and peach brandy gives the fish subtle hints of sweetness. I also baste the trout with Mr. Yoshida's Sweet and Savory Marinade to add another layer of sweet to each and every bite of the fish. If you can't find the marinade, no problem; teriyaki glazes will work just as well.


When you're ready to smoke, try using lighter or fruitier flavors of chips or pellets like alder, cherry, or apple.

INGREDIENTS

- 8-10 Trout
- 8 cups warm water
- 2 cups dark brown sugar
- 1 cup peach brandy
- 2/3 cup kosher salt
- Freshly cracked black pepper
- 1 cup Mr. Yoshida's Sweet and Savory Marinade or teriyaki sauce

тне соок

- 1. Carefully fillet the fish and then cut each filet in half.
- 2. In a large nonmetallic bowl, combine the warm water, brown sugar, peach brandy, and kosher salt. Stir to dissolve.
- 3. Place the fish in a shallow glass or plastic container skin side up. Pour the brine over the fish, cover, and refrigerate for 8-10 hours.
- 4. Remove from the refrigerator and wash the fillets under cold water. Set the fish skin side down on a wire rack and pat dry. Let them sit for 2 hours in a cool place.
- 5. Baste the fish with Mr. Yoshida's Sweet and Savory Marinade. Generously season with freshly cracked black pepper.
- 6. Preheat a smoker to 150 degrees. Set the fish on the racks and smoke for 2 hours. Increase the temperature to 160 degrees for 2 hours. Baste the trout with Mr. Yoshida's Marinade and finish smoking the trout at 170 degrees for 1 to 2 hours or until the internal temperature reaches 130-140 degrees.
- 7. Remove the fish from smoker and let sit for 1 hour to cool.
- 8. Serve the flaky smoked trout on crackers with cream cheese and finely diced red onion.









Above: Smoked rainbow trout in various stages of the cooking process.

ALONG INTERSTATE 80

ANGLERS DON'T NEED TO GET OFF THE BEATEN PATH TO FIND GREAT SPOTS TO FISH IN NORTHERN NEVADA

Truckee River East of Reno

By Jan Nemec

Interstate 80 offers anglers the full Nevada experience. Ride along with us across the state from the California line east to the Utah border as we uncover some of the best fishing in the west, right off the interstate. As we head across Nevada, we'll share all the must-have information on the best fishable waters, as well as where to park your RV. Whether you've got a tent, trailer, or second home on wheels, there are plenty of fishing options to choose from. Hopefully this inspires your own adventure with whatever you may have available.

TRUCKEE RIVER

At the far western side of Nevada, we start our adventure on the Truckee River. The Truckee is known for its clear, cold water and hard-pulling wild rainbows, trophy brown, and hatchery-raised Lahontan cutthroat trout.

As unique as the state it runs through, the Truckee offers year-round fishing opportunities from the California state line downstream to Derby Dam. Where the Truckee crosses into Nevada near the state line, the



Lahontan Reservoir Carp

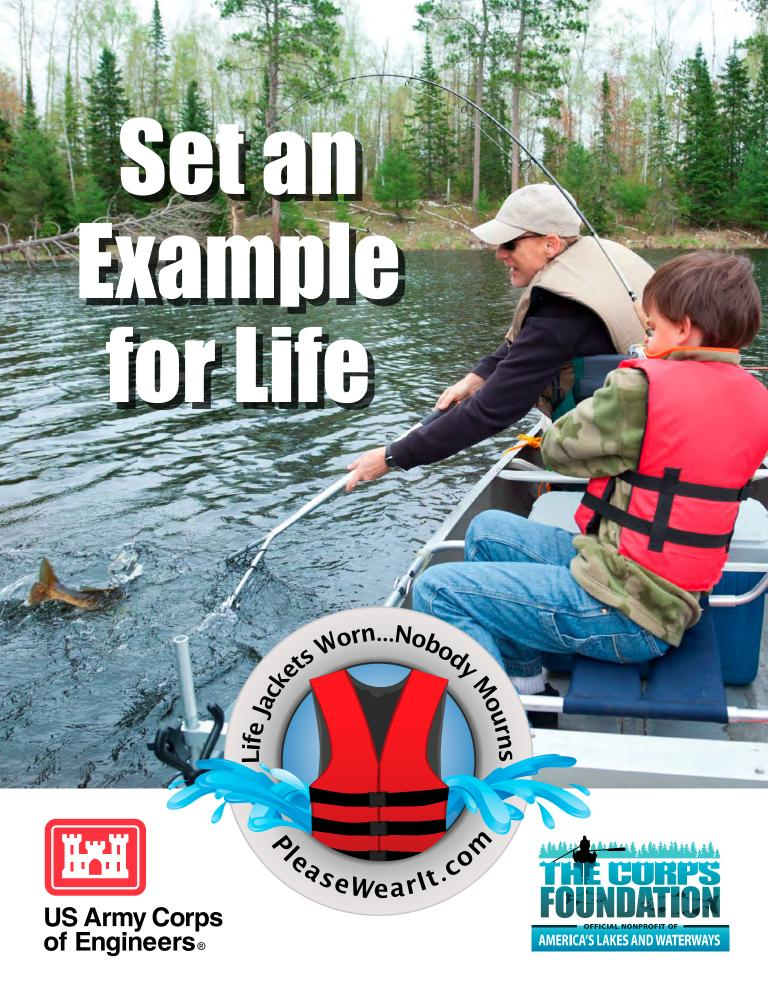
U.S. Fish & Wildlife Service stocks Lahontan cutthroat at many of the easy to reach access points from spring to fall. Bait and spin fisherman looking for numbers often target the city parks from Reno upstream to the California state line, while the trophy hunters head east into the special regulations section below Reno. East of town, the Lockwood trailhead loop offers exceptional access to many different types of water. Shallow pockets, riffles, deep pools, and long runs easily accommodate all angling methods.

As far as places to stay, the Reno KOA Journey at Boomtown located near Verdi makes for a great stop. The RV resort rests on a bluff just above the Truckee River behind Boomtown Casino Hotel, conveniently located near Cabela's. The resort offers more amenities than typical campsites: all the basics plus cable TV, seasonal pool and hot tub, Wi-Fi, laundry facility, and dog park. RVs must adhere to a 55-foot max length, and reservations are highly recommended.

LAHONTAN STATE RECREATION AREA

An hour east of Reno, just south of Fallon, Lahontan State Recreation Area can provide bass anglers with the time of their lives. Summer heat brings the white bass at Lahontan into the sandy beaches eager to eat any bright fly or lure they can fit in their mouths.

Lahontan is a warmwater anglers paradise, located 10 miles south of Interstate 80 and Fernley on U.S. 95 Alternate. There are two main access points for the lake: the first can be found at the southwest end of the lake outside of Silver Springs, while the second is at the northeast end of the lake on the Churchill County side near the city of Fallon. Hybrid wiper bass weighing nearly 20 pounds and white bass by the hundreds make this a Nevada hotspot. From spring to fall, chartreuse spoons, spinners, and flies all have their moments, but when fishing is truly on, just about any bright-colored lure will work. In addition to the plentiful white bass, walleye, catfish, and carp are all targeted with bait, lures, and flies during the warmest months. Just remember that summer also attracts the boating crowds so it's good to be aware of possible peak weekend and holiday crowds.



12

RV-FRIENDLY FISHING SPOTS



South Fork Reservoir hook up.



South Fork Reservoir sunset catch.



Rainbow Trout caught in picturesque Angel Lake.

You can be sure that you'll always have a room with a view at Lahontan. Camping is allowed on any of the beaches around the lake with exception of the day use areas. Be sure to use caution when driving and pulling trailers on the sand at Lahontan; it can swallow even the best vehicles. Seasonal flush restrooms and improved campsites can be found at either access area, while the Silver Springs side offers far more amenities. Seasonal showers, Americans with Disabilities Act-compliant campsites, an RV dump, and additional improved camp sites are all open on the Silver Springs side from May to October. Boats can be launched from the beaches or at one of the two improved boat launches. Permits are required for day use, camping, and boating at Lahontan.

SOUTH FORK STATE RECREATION AREA

Heading east to South Fork State Recreation Area, anglers have a shot at trophy bass and trout in the same reservoir. Spring to fall provides boat and shore anglers with excellent opportunities while the coldest months can offer great days through the ice.

Outstanding views of the Ruby Mountains and a shot at trophy trout and monster bass make this one of Nevada's best. South Fork State Recreation Area offers excellent fishing from spring to fall from shore. It has also become a favorite for ice fishing when conditions allow. The reservoir is quickly proving to be one of the Nevada's most productive due to its abundant food sources. Rainbow trout, smallmouth bass, and the occasional hybrid wiper have plenty to eat and often show up in huge numbers. Spring and fall are the best times to target the trout, while the bass and catfish are more active during the summer heat. When vegetation takes over some of the shallows, small boats or float tubes are nice to have but not entirely critical. The reservoir itself is just east of the town of Spring Creek making it popular over summer holidays and weekends.

The state park campground offers more than two dozen improved campsites open year-round with showers. Hook ups are also available, and an RV dump is available on site. The improved campsites are firstcome first-served, but open camping can be found along the southwest shore. There are two boat launches at the lake but only one will accommodate boats larger than fifteen feet. Permits are required for day use, camping, and boating at South Fork.

ANGEL LAKE

Finally, as we head towards the Utah state line near Wells, anglers can find a special treat perched high above the valleys below. Angel Lake is clear, cold, and has a paved road all the way up to the 8,378-foot elevation resting place.

Few places in Nevada rival the beauty of this lake. Nestled among sheer granite cliffs, Angel Lake is one of the few places above 8,000 feet that offers a seasonal paved road right to the shore. Rainbow trout at Angel Lake typically max out at about 12 inches. If you make it there, you'll quickly discover that what they lack in size, they make up for in numbers and beauty.

There are two campgrounds open near the lake, Angel Lake campground is right at the lake, Angel Creek campground just below it. Between the two campgrounds they have 44 improved campsites that are reservable from June through August. Angel's campgrounds are limited to a 40-foot trailer length, and there is no trash service so you must pack out what you pack in. All the campsites can be reserved at the website listed above and include picnic tables and fire rings, just remember that the road to the lake is closed during the winter, so check before you go.

FOR MORE INFORMATION

Reno KOA Journey at Boomtown koa.com, 775-345-2444

Lahontan State Recreation Area *parks.nv.gov*, 775-867-3001

South Fork State Recreation Area parks.nv.gov, 775-728-8100

Angel Lake recreation.gov

I STOWARD AND A STORE

THE SIMPLE ACT OF FISHING, PRESERVES FISHING.

Every time you purchase a fishing license or register your boat, a portion of the proceeds go toward preserving our nation's coastlines, lakes, rivers and streams. Protecting our memories on the water for generations to come.



Learn more at TakeMeFishing.org/Conservation



TAKEMEFISHING.org

INTO FLY FISHING

BASIC EQUIPMENT CAN GET THE BEGINNER ON THE WATER IN NO TIME

By Jake Musso

Have you ever driven by a Nevada stream or river and seen the fly fisherman knee deep in the swift current thinking, "I would love to learn to fly fish, but it seems intimidating?"

You wouldn't be alone. Oftentimes fly fishing is viewed as an artform for more-seasoned anglers or for those who have mastered the mind of the often-elusive wild river trout. This couldn't be farther from the truth, though. There are no requirements to begin fly fishing other than needing a fly rod setup and a few flies.



FINDING GEAR

The first question new fly fishermen often ask is, "What do I need to get started?" Fly fishing can be as expensive or inexpensive as you want to make it. There are only a few pieces of equipment you need to get started: a fly rod, fly reel, fly line plus leader, and a handful of flies.

Let's start with the more important piece of equipment: the fly rod. For most trout streams in Nevada, a 9 foot, 5 weight, medium-fast action rod is hard to beat. Most general-purpose rods will be nine feet long and the action determines how much the rod bends and loads while casting. A medium-fast action rods allows the rod to load a little easier allowing the new fly caster a bit of forgiveness while learning.

Fly line is a thick coated line that is specific to the rod weight and style of fishing you will be doing. When at the store, it might be overwhelming looking at all the different options, but for the beginner you only need to focus on one. A simple 5 weight, weight-forward floating line is perfect to get started. The weight-forward floating line can do anything you need it to do. This line is often abbreviated as WF5W. With this line you will also need to pick up a tapered leader. These leaders are tapered to help with casting and turning over your rig making the perfect cast. Generally, a 4x or 5x leader will be perfect.

A FORAY INTO FLY FISHING 15

Reels are pretty straight forward, but be sure to find a reel you like that is sized correctly to the line you are getting. Something with the line capacity and a decent drag for those bigger fish that you need to put on the reel.

FINDING FLIES

Going into the fly shop or the sporting good store and see all those flies can be quite confusing. Luckily, there are a few go-to flies that will get you started. Before we talk flies though, we need to talk bugs! Afterall, the flies we use are meant to imitate a trout's natural food being the bugs in the river. One of the main courses for a Truckee River trout, for example, are various types of mayflies. Throughout the year different types of mayflies hatch and they can generally be imitated by the classic pheasant tail nymph or hare's ear nymph. These flies can have a bead head to help get lower in the water column or unweighted for those slower moving sections of the river. Another important part of fly selection is the size. The size of the fly you use can be determined by grabbing a few rocks off the bottom of the river and looking to see what size the bugs are that scurry around. There are many other bugs to choose from, but these two classics will almost always generate a bite. You can tight line these flies feeling for the bite or float them under a strike indicator that acts like a bobber going under when a fish takes the fly.

FINDING FISH

When hitting the river there will be certain areas that you will want to focus on. Oftentimes these spots are called soft water, bubble lines, seams, or runs. These spots are where the current is broken creating a feeding lane for the fish. These areas have a much slower flow allowing the fish to stay in place facing up steam letting the food come to them.



These runs can be found behind rocks in the river or any other structure that creates a current break. Whether you're fishing with a dry fly on the surface or floating a nymph under an indicator, you will want to make sure that your flies are drifting at the same speed as the current you are fishing. This will ensure you have the most natural drift as possible.

FINDING PEACE

Fly fishing is not as intimidating as you might think. As President Herbert Hoover put it, "Fishing is the chance to wash one's soul with pure air. It brings meekness and inspiration, reduces our egoism, soothes our troubles, and shames our wickedness. It is discipline in the equality of men-for all men are equal before fish."

Go get a fly rod setup and start catching fish!

Nevada's Best Kept Secret!



EAGLE VALLEY RESORT

Year 'round fun for the whole family! **Fishing Tournaments** Check out our May fishing derby! (call for date) Tons of Wildlife! Game Locker onsite Easy access trails for hiking or ATVing!

We have Big Bucks and Cannot Lie!



Full Hookup RV park Cabins with all the amenities Laundry facilities, showers Bar, slot machines, pool table Fast, friendly service!



STAY A DAY OR STAY A YEAR!

Our store has all of your fishing, hunting & camping needs! EagleValleyNV.com • 775-962-5293 Check out our new reservation program here!



buck



Bluegill

(Lepomis macrochirus)

Very colorful. Light to dark blue on bright purple. In breeding season, the breast of males is red. Gill covers often blue with a black spot on the rear of the "ear flap". Faint vertical bars on the sides. Dorsal fin has 10 spines followed without interruption by 10 or 12 rays. The mouth is small and when closed, barely reaches the front of the eye. Body deep for its length and compressed from side to side. Found in ponds and reservoirs throughout northwestern and southern Nevada.



Bull Trout

(Salvelinus confluentus)

The bull trout is normally olive-green to light green along the back and sides and appears somewhat washed out. Back with pale yellow spots and sides with orange or red spots; fins fringed with yellow orange; pectoral, pelvic, and anal fins with white margins. This fish is native to only the Jarbidge River system of northern Elko County and occurs in tributaries associated with the two forks of that stream system.



Cutthroat Trout (Oncorhynchus clarkii)

Body color is highly variable with three subspecies in Nevada. Back may be steel gray to olive-green. Sides may be yellow-brown with red or pink along belly. Slash marks on either side of the throat beneath the lower jaw may be yellow, crimson-red or orange. Fins uniform color with no white tips. Scattered spots are usually round and black, more closely grouped towards the tail. Teeth on back of tongue. May hybridize with rainbow. Native to the Humboldt, Snake, and Bonneville basins of Nevada. Currently occurs in 112 streams and a small number of lakes where it's well known for its large size.



Kokanee

(Oncorhynchus nerka)

Kokanee are silver in color until they are ready to spawn in the fall, at which time they become bright red. Kokanee are a form of landlocked sockeye salmon and generally do not grow larger than 16 inches. Within the state, Kokanee can be found in Lake Tahoe and its tributaries when spawning.



Brook Trout (Salvelinus fontinalis)

Color ranges from olive, blue-gray or black on the back to white on the belly. Belly and lower fins brilliant orange in spawning males. Upper body and dorsal fin have mottled or worm-like markings. Red spots, with or without bluish rings around them. The most distinguishing marks are the white and thin black stripe along the fore edge of the lower fins. Tail square or slightly forked. Occurs in about 278 mountain streams in Nevada where it frequents cooler water. Found in Ruby Mountain alpine lakes and other coldwater lakes.



Bullhead (Ameiurus)

No scales. Tail only slightly forked, with rounded lobes. Adults are blackish, dark olive or dark brown. Belly is yellow, greenish-white, or white. Chin barbels are entirely black. The pectoral fin spine is smooth. Found in farm ponds and reservoirs throughout Nevada.



Brown Trout (Salmo trutta)

Back is brown or olive with large black spots. Sides light brown to yellowish, with numerous black and red-orange spots surrounded by light blue rings. Few if any spots on tail. Tail square, not forked. Brown trout occur widely in central and eastern Nevada streams and occur in about 73 streams statewide. Also found in some lakes and reservoirs. Spooky and difficult to catch.



Channel Catfish (Ictalurus punctatus)

No scales, tail deeply forked with pointed lobes. Body pale bluish-olive above and bluish-white below. Spots vary from a few to many over much of the body and may not occur on large fish. Barbels extend from the chin and upper jaw. Both dorsal and pectoral fins have strong, sharp spines. Larger fish may be distinguished from the white catfish by the longer black barbels and more streamlined body form. Tail more deeply forked and head thinner and less rounded than white catfish. White on belly only to forward edge of anal fin. Found in warm water streams and reservoirs in northwestern and southern Nevada.



Crappie (Pomoxis)

Silver-olive with numerous black or dark green splotches on the sides. Forehead is dished and the snout is turned up. Five or more anal spines and 7 or 8 dorsal spines. Base of the dorsal fin is about the same length as the base of the anal fin. Body compressed from side to side. Found in warmwater lakes and reservoirs throughout Nevada.



Green Sunfish (Lepomis cyanellus)

Each scale is flecked with yellow or emerald green. Back and sides olive-green, and lower belly yellowishcopper or brassy. Body is short, stocky, and deeply compressed from side to side. The gill cover has a broad, light margin, and it often has a black spot on the rear flap. The gill cover bone is stiff all the way to the margin which is different from most other sunfish.



Lake Trout Or Mackinaw (Salvelinus namaycush)

Not as highly colored as other trout. Dark gray or gray-green above, belly light gray or white. Light gray irregular shaped spots or lines on back, sides, dorsal fin and tail. No white edging appears on lower fins as in brook trout. Tail deeply forked. Currently found in Lake Tahoe, Nevada-California, and Liberty and Echo Lakes in Elko County.



Largemouth Bass (Micropterus salmoides)

Dark green on back and sides, silvery below. Belly is greenish-white. A broad dark band on the sides which consists of irregular patches touching together. Dorsal fin with 9 to 10 sharp spines nearly separated from the soft rays by a deep notch. Upper jaw when closed extends at least to the rear edge of the eye in adults, usually beyond. Abundant in lakes and reservoirs throughout Nevada.

SELECTED GAME FISH OF NEVADA



Mountain Whitefish

(Prosopium williamsoni) Back and fins are light brown and the sides and belly are silver and white. There are no spots. Tail deeply forked and body is deep and round. Mouth small with no teeth. Large fleshy adipose fin. Scales large and rough. The whitefish occurs in a number of larger streams in western and northeastern Nevada.



Redear Sunfish

(Lepomis microlophus)

Dark brown to green back with yellow to green sides. Belly is light yellow to nearly white. The mouth is small and the opercular lobe or ear flap has a dark blue-back spot with red to orange edge. Found in small ponds in southern Nevada, Dufurrena Ponds, and ponds in Mason Valley WMA in northern Nevada. Also found in the Colorado River below Davis Dam.

Spotted Bass (Micropterus punctulatus)

One of the several black basses found in a few northern Nevada waters such as Lahontan and Rye Patch reservoirs and Sparks Marina Pond. Green to dark green on back and sides with a white belly. Rows of spots along the lower sides below the dark lateral stripe. Dorsal fins are connected and not separated into two distinct fins. Upper jaw extends to the back of the eye, but not beyond the eye as in the largemouth bass.



Pumpkinseed (Lepomis gibbosus)

Considered a very colorful sunfish, the pumpkinseed is highlighted with mostly orange-brown spots on the main body and dorsal fin. Belly is orange-yellow. Opercular lobe has a dark blue-black spot with a bright red or orange edge. The cheek and operculum, or gill plate, also have wavy blue lines much like a green sunfish. Pumpkinseed have been caught in northwestern Nevada from the Truckee River, Peavine Ponds, Rancho San Rafael Pond, and Steamboat Creek.



Wiper

(Morone chrysops x M. saxatilis)

A hybrid bass produced by crossing a female white bass with a male striped bass. Hybrids closely resemble both striped bass and white bass making identification difficult, particularly for young fish. When comparing adult fish, the hybrid has a deep body and an arched back similar to the white bass. Wipers can often be distinguished by broken or irregular stripes on the front half of body and straight lines on the rear half of body. A mid-body break in line pattern occasionally occurs. In other parts of the country the wiper is known as the sunshine bass, palmetto bass or whiterock bass.



Striped Bass (Morone saxatilis)

Body olive-green above, shading through silvery on sides to white on belly with brassy reflection. There are 7 to 8 longitudinal dark stripes following the scale rows. A spiny dorsal fin is barely separated from a soft dorsal fin. The tail is forked and the body is cylindrical in shape. Striped bass occur in only a few of the larger lakes in Nevada including Lake Mead and Lake Mohave. The fish can become very large with some specimens larger than 50 pounds.



White Bass (Morone chrysops)

Dark gray to black on the back, with bright silvery sides and white belly. The sides have dark stripes or lines (about 5 are above the lateral line). There are 13 or 14 rays in the dorsal fin, and 11 to 13 in the anal fin. Body strongly compressed from side to side, forehead is dished and snout is slightly turned up. Found in Lahontan Reservoir, Rye Patch Reservoir and Washoe Lake.



Yellow Perch (Perca flavescens)

Rich yellow to brassy-green with 6 to 8 dark vertical bars on the sides. Dark green back. No "canine" teeth. The belly is whitish. The dorsal fin has two sections, the front one contains 12 to 14 sharp spines and the rear 12 to 13 soft rays.



Rainbow Trout (Oncorhynchus mykiss)

Body usually olive to greenish-blue on the back; belly white to silver; sides usually show prominent red or pink streak. Fish from lakes sometimes lose all color and appear silvery. Irregular spots on back, sides, head, dorsal fin and tail. No teeth on back of tongue. Native to the Columbia River drainage of northeastern Nevada, but stocked extensively from hatcheries throughout Nevada. Nevada's most abundant game fish species occurring in 295 streams statewide and in a large number of lakes and reservoirs.



Smallmouth Bass

Dark olive to brown on back, sides bronze, belly white. Five dark vertical bands on sides. Eyes reddish. Dorsal fin with 9 or 10 sharp spines without a deep notch separating them from the soft rays. Upper jaw when closed does not extend beyond the rear edge of the eye. Smallmouth bass are one of the most popular and abundant game species in Lakes Mead and Mohave. It is also found in the Humboldt River, Dry Creek Reservoir, Wildhorse Reservoir, Rye Patch, Carson River, Lahontan Reservoir and Wall Canyon Reservoir.



Walleye (Sander vitreus)

Prominent "canine" teeth distinguish this big perch from its smaller family member the yellow perch. Color is brassy-olive buff sometimes shading to yellowish sides and white beneath. No distinct bars on the sides, but rather an overall mottling of black or brown. Large dark blotches at rear base of dorsal fin, and the lower lobe of tail fin is white tipped. The tail is moderately forked. Found in a few western Nevada waters including Lahontan and Rye Patch Reservoirs, the Humboldt River below Rye Patch Reservoir and Chimney Reservoir.



White Catfish (Ameiurus catus)

Bluish to grayish above and white below. Tail deeply forked. No scales. No spots. Barbels extend from the chin and upper jaw. Both dorsal and pectoral fins have strong, sharp spines. White catfish have shorter barbels on the upper jaw than channel catfish, and barbels on lower jaw are whiter. Head is more rounded and white on belly extends to rear of anal fin. Found in Lahontan and Willow Creek Reservoirs and the Humboldt River with channel catfish.

| じ て |
|--------------------|
| |
| $\mathbf{\Sigma}$ |
| \mathbf{O} |
| |
| ς Ν Ν |
| M T O U |
| <u>е</u> С Ш |
| |

Species Abbreviations

| | - |
|--|---|
| | 2 |
| BKBrook Trout | ~ |
| BNBrown Trout | F |
| CBCutthroat Trout/Rainbow Trout Hybrid | F |
| ccChannel Catfish | 5 |

Regional fish stocking months may vary. This list is intended to give anglers a general idea of the months fish stocking occurs.

For real-time updates on stocking, visit ndow.org/Fish/Stocking_Updates/Stocking_Calendar/

| ORT | NTH TO BE 5 |
|---------------------|-------------|
| REP | MONTH |
| | SPECIES |
| STERN REGION REPORT | VTER |
| ~ | BODY OF WA |
| Ч | BOL |

| BODY OF WATER | SPECIES | SPECIES MONTH TO BE STOCKED |
|--------------------------------------|---------|----------------------------------|
| ELKO COUNTY | | |
| Angel Lake | RB | June, July, August, September |
| | TT | June, July |
| Carlin Pond | RB | April, May, October |
| Cow Creek Reservoir | RB | May |
| Dorsey Reservoir | RB | April, May, June |
| Dry Creek Reservoir | RB | April, May, June |
| Lefter Creek December | RB | March, April, October |
| Jakes Creek Keservoir | ບ ບ | May or June |
| Jiggs Reservoir | RB | March, April, October |
| Lamoille Creek | Ħ | June, July |
| Ruby High Lakes | LCT, TT | August |
| Ruby Lake NWR | RB | March, October |
| - Collection Ditch | Ш | October |
| Ruby Lake NWR - No. Dikes Unit 10 | RB | March, October |
| Ruby Lake NWR - S. Lakes | RB | April, October |
| Ruby Lake NWR - South | RB | April, October |
| Springs | Ш | April |
| | RB | March, October |
| 71 | BN | October |
| 17 | F | March |

| CLARK COUNTY (CONTINUED) | TINUED) | |
|--|--------------|--|
| | RB | January, February, March, November, December |
| LOFENZI PARK PONG | y | April, May, June, August, September, October |
| Bluegill may be stocked at April and May. | : Lorenzi Pa | Bluegill may be stocked at Lorenzi Park Pond during the months of April and May. |
| | RB | January, February, March, November, December |
| iviesquite Fark Fond | с С | April, June, August, Septem- ber, October |
| Land then the second | RB | January, February, March, November, December |
| | CC | April, May, June, August, September, October |
| Bluegill may be stocked at April and May. | : Sunset Par | Bluegill may be stocked at Sunset Park Pond during the months of April and May. |
| | | |
| ESMERALDA COUNTY | | |

| Silver Peak Pond | RB | April, May, June |
|-------------------------------|----|------------------|
| Trail Canyon Reservoir | RB | April, May, June |
| | | |
| LINCOLN COUNTY | | |
| Beaver Dam Wash | RB | April, May |
| | | |

| LINCOLN COUNTY April, May Beaver Dam Wash RB April, May Eagle Valley Reservoir RB February, March, May Echo Canyon Reservor RB February, March, October | | | |
|---|------------------------|----|----------------------------------|
| RB RB RB RB | LINCOLN COUNTY | | |
| RB RB | Beaver Dam Wash | RB | April, May |
| RB | Eagle Valley Reservoir | RB | February, March, May, October |
| | Echo Canyon Reservor | RB | February, March, October |

| HUMBOLDT COUNTY (CONTINUED) | (CONTINL | JED) |
|-------------------------------|----------|--|
| | BC | August, September |
| Blue Lakes | TRB | August, September |
| | Ш | August, September |
| Chimney Reservoir | CC, WI | May or June |
| | ပ္ပ | May or June |
| James Kinney Pond | TRB | March, April, May, June, September, October |
| | BN | May, June |
| | BC | September |
| Knott Creek Reservoir | TRB | June |
| | Ш | September |
| | BC | September |
| Onion Valley Reservoir | RB | June, October |
| | μ | October |
| | BN | May, June |
| Streams and Ponds | TRB | June |
| | Ш | June |

| LYON COUNTY | | |
|----------------------------|----|---|
| | BN | March, June |
| | RB | March, June, September |
| Derby Canal | RB | April, May, June |
| | BN | May, June |
| Desert Creek | RB | May, June, October |
| | Ш | June |
| Ft. Churchill | RB | February, March |
| Cooling Ponds | SC | May or June |
| E MAcIlian Direct | BN | May |
| E. WAIKET KIVET | RB | May, June, September |
| | BN | April, May, June |
| W. Walker River | RB | April, May, June, September, October |
| | BC | October |
| Hinkson Slough | BN | March, June |
| | RB | February, September, October |
| Mountain View Park Pond | RB | March, April, May |
| North Pond | cc | May or June |
| | | |

| MINERAL COUNTY | | |
|----------------------|---|-------|
| Rose Creek Reservoir | Ц | April |
| | | |
| | | |

| PERSHING COUNTY | | |
|----------------------|--------|----------------|
| Buena Vista Creek | RB | April |
| Due Detek December | RB | March, October |
| Rye Patcii Reservoir | CC, WI | May or June |
| Starr Creek | RB | June |
| Streams and Ponds | RB | June |
| | | |
| STOREY COUNTY | | |
| American Flat Creek | RB | April |
| | | |

| South Fork Reservoir Tabor Creek TT CC C CC C CB BN Wildhorse Reservoir TT | October July, October April, October May or June May, June October July, October |
|---|--|
| eservoir eservoir eservoir | July, October April, October May or June May, June October July, October |
| | April, October May or June May, June October Julv, October |
| eservoir | May or June May, June October July, October |
| eservoir | May, June October July, October |
| | October Julv. October |
| | July. October |
| | |
| E : | May, October |
| | May, June |
| | May or June |
| Willow Creek Reservoir CC | May or June |
| Wilson Sink Reservoir RB | May, June, September, October |

| | May | Мау | |
|---------------|---------------|-----------------------------|--|
| | RB | RB | |
| EUREKA COUNTY | Roberts Creek | Tonkin Springs Reservoir | |

| LANDER COUNTY | I | |
|------------------------|----|---|
| Big Creek | RB | May, June, July |
| Groves Lake | RB | May, June, July |
| Kingston Creek | RB | May, June, July |
| Willow Creek Pond | RB | May, June, August, September |
| WHITE PINE COUNTY | | |
| Bassett Lake | RB | April, October |
| Cave Lake | RB | April, May, June, July, August, September, October |
| Cleve Creek | RB | May, June |
| Cold Creek Reservoir | B | April |
| Comins Lake | RB | May, June, August, Septem- ber, October |
| Illipah Reservoir | RB | April, May, October |
| Sacramento Pass Pond | RB | April, May, June, September, October |
| Silver Creek Reservoir | Ц | May, June |
| Steptoe Creek | RB | May, June |
| White River | RB | May, June |
| | | |

| SOUTHERN REGION REPORT | SEGIOI | A REPORT |
|---|---------------|---|
| BODY OF WATER | SPECIES | SPECIES MONTH TO BE STOCKED |
| CLARK COUNTY | | |
| Boulder City Pond | RB | January, February, March, November, December |
| (Veteran's Memorial Park) | ខ | April, May, June, August, September, October |
| Bluegill may be stocked a | t Boulder Ci | Bluegill may be stocked at Boulder City Pond/Veteran's Memorial |
| Park during the months of April, May, June. | ot April, May | June. |
| Cold Creek Pond | RB | March, November |
| Floyd Lamb Park Ponds | RB | January, February, March, November, December |
| (Tule Pond) | cc | April, May, June, August, September, October |
| Bluegill may be stocked a | it Floyd Lam | Bluegill may be stocked at Floyd Lamb Park (Tule Pond) during the |
| months of April and May. | | |

| NYE COUNTY | | |
|---------------------------|----|--|
| Adams-McGill Reservoir | ВЯ | March, November |
| Barley Creek | RB | May, June, July |
| Beatty Urban Pond | RB | November, December, Janu- ary, February |
| Cold Springs Reservoir | RB | March, October |
| Dacey Reservoir | RB | October |
| Haymeadow Reservoir | RB | March, October |
| Ophir Creek | BK | July |
| Peavine Creek | RB | July |
| Rye Patch | RB | April, May, June, July |
| Twin River - North | ЯЯ | July |
| Twin River - South | BK | July |
| | | |

WESTERN REGION REPORT

| BODY OF WATER | SPECIES | SPECIES MONTH TO BE STOCKED |
|----------------------|---------|--|
| CARSON CITY | | |
| Ash Canyon | RB | June |
| Bailey Park | RB | March, April, May, June, September, October |
| Course Birss | BN | March, June |
| | RB | April, May, September, October |
| | | |

| CHURCHILL COUNTY | Lahontan Reservoir | Liberti Dend | | Parel and | | |
|------------------|--------------------|----------------------------|-------------|-------------|---------------------|--|
| | M | RB | ပ္ပ | ပ္ပ | RB | |
| | May or June | March, April, May, October | May or June | May or June | April, May, October | |

| DOUGLAS COUNTY | | |
|-------------------------|--------|--|
| E Causen Direct | BN | April, June |
| E. Carson Kiver | RB | March, June, July |
| l also Tabaa | RB | July |
| | TRB | May, June, July, August |
| Lampe Park | RB | May |
| Martin Slough Ponds | RB | April, May, October |
| | BN | April, June |
| Mitch Pond | RB | March, April, May, Septem- ber, October |
| | с С | May or June |
| | BC | September |
| Spooner Lake | RB | April, May |
| | TT | June |
| | BC | October |
| Topaz Lake | RB | February, October |
| | TT | June |
| Tenar | BN | June |
| | RB | April, May, June |
| Upper East Carson River | RB | June, September |
| | | |

| | BC | October | |
|-------------------------|----|-------------------|--|
| Topaz Lake | RB | February, October | |
| | Ħ | June | |
| T | BN | June | |
| | RB | April, May, June | |
| Upper East Carson River | RB | June, September | |
| | | | |
| HUMBOLDT COUNTY | | | |

November

TRB

Bilk Creek Reservoir

| WASHOE COUNTY | | |
|------------------------|--------|--|
| Boulder Reservoir | RB | May, October |
| Catnip Reservoir | LCT | June |
| Davis Creek Park | RB | March, April, May, September |
| | RB | June |
| | ш | June |
| oodeT ede I | LCT | May, June |
| | TRB | July, August |
| Marilyn's Pond | RB | April, May, June, July, August, September |
| | LCT | June |
| | RB | June, October |
| Daradice Dond | RB | March, April, May, Sentember |
| | ы С | May or June |
| Rancho San Rafael | RB | April, May, June, July |
| | BN | March, April |
| Sparks Marina | RB | March, April, May, Septem- ber, October |
| | ខ | May or June |
| | BC | September |
| Commission Production | BN | June |
| oquaw valiey keservoir | RB | March, April, October |
| | CC | May or June |
| | LCT | March, April, May |
| Truckee River | TRB | June, July, August, Sentember |
| | BC | October |
| Virginia Lake | RB | October |
| | ខ | May or June |
| Moll Commendation | BC | September |
| | RB | April, May |
| Washoe Lake | CC | May or June |
| Wilson Commons | RB | March, April, May, June, September |
| Streams and Ponds | RB | May, June |
| | | |

1001 NEW FISH NV APPING Σ

ay! You can also check out tutorials on the new tool he NDOW YouTube page. e been wanting to catch a specific fish species, this le perfect resource to use to plan your next fishing want to find an urban pond close to home, or you Discover your perfect Nevada fishing adventure (fish.wildlifenv.com). This convenient tool will help you locate Nevada's sportfish species and provides rmation and a map of all state waters. Whether Check out NDOW's new Fish NV mapping tool

REGIONAL FISH STOCKING REPORTS 19

20 | EASTERN REGION FISHABLE WATERS MAP



WATERS

ц Ц

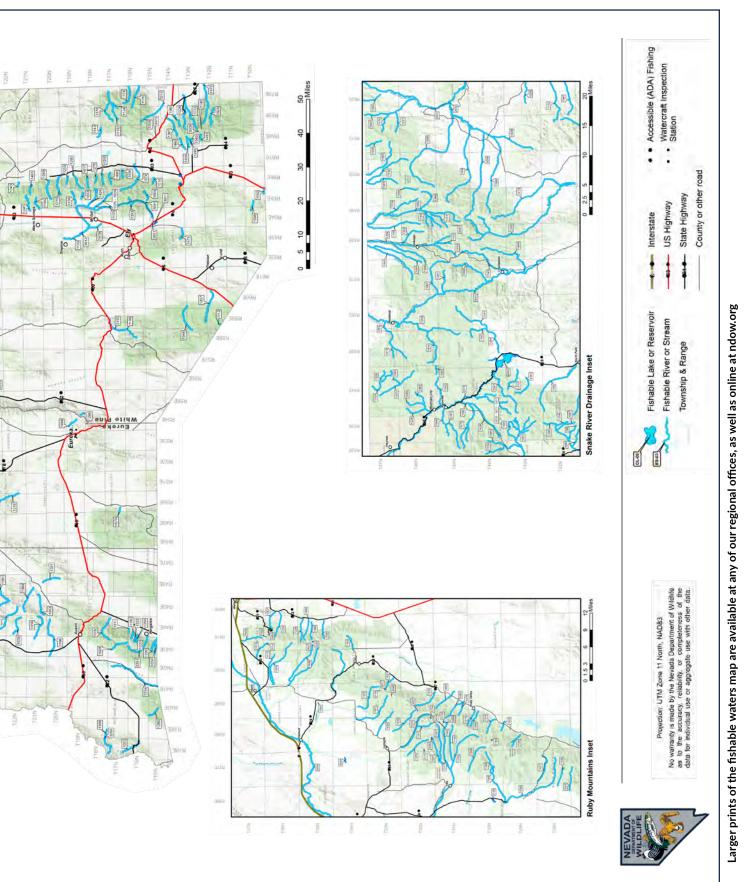
HABL

FISH A

REGION

ELKO, EUREKA, LANDER, AND WHITE PINE COUNTIES





EASTERN REGION FISHABLE WATERS MAP

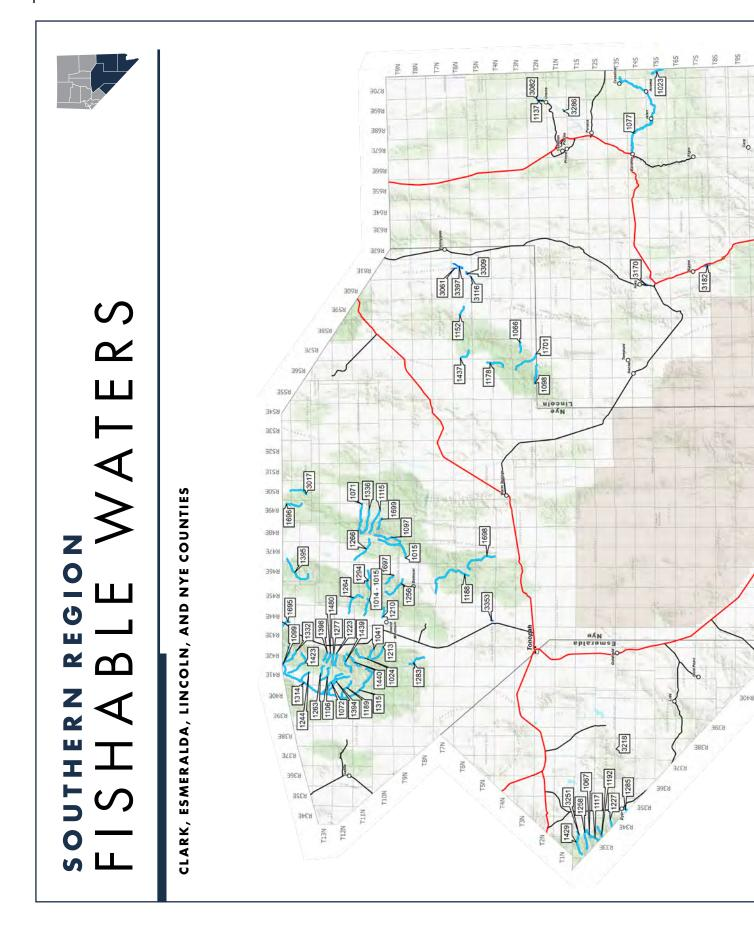
| EAS | EASTERN REGION FISHABLE WATERS | ION F | ISHABL | E WA ⁷ | TERS KEY | | | | | | | | | | |
|---------|---------------------------------------|--------------------|-----------------|-------------------|-------------------------|--------------------|------------|----------|------------------------------|------------------------|----------------------|--------------|-------------------------|------------|--------------------|
| ELKO (| ELKO COUNTY | | | STRFAMS (CC | MS (CONTINUED) | | SPECIES | I AKFS / | I AKES AND RESERVOIRS (CONT) | | SPECIES | STREAN | STREAMS (CONTINUED) | | SPECIES |
| STREAMS | | | SPECIES | | | | SMB. BT. | | | Ŀ | LMB, BG, | 1074 | Cleve Creek | 16N 66E | BN, RB |
| 1010 | Angel Creek Badger Creek | 36N 61E | Xa a | 1353 | Shoshone Creek | 47N 65E | RB | 3138 | Jiggs Reservoir | 130N K56E | RB | 1112 | Little Currant | 1 2 N 59F | RK RR |
| 1019 | Battle Creek | 30N 58E | 2 X | 1365 | Slaughterhouse Creek | 46N 54E | RB | 3141 | Josephine Reservoir | T46N R49E | LMB | 1119 | Creek Deadman Creek | 3N 29F | BCT |
| 1021 | Beaver Creek | 44N 54E | RB | 1366 | Slide Creek | 46N 59E | BT, RB | 3149 | Lamoille Lake | T31N R58E E | BK, LCT | | Deep Canyon | | |
| 1022 | Beaver Creek | | LCT | 1368 | Smith Creek | 30N 57E | BK, LCT | 3152 | Liberty Lake | | BK, MT | 1124 | Creek | | BCT |
| 1035 | Blue Jacket Creek | | BK, RB | 1375 | Snow Canyon | 41N 53E | RB | 3180 | Overland Lake | T30N R58E | BK | 1133 | Duck Creek | 18N 65E | BK, BN, RB |
| 1038 | Bovd Creek | 35N 60E 42N 53E | BK, LCT | 1378 | Soldier Creek | 33N 59E | ЯЯ А | 3201 | Robinson Lake | T33N R59E | BK | 1133 | Duck Creek | 19N 63E | LMB, BG, BB |
| 1043 | Brown Creek | 27N 57E | rct is | 1390 | Steele Creek | 35N 61E 44N 60E | RK BR | 3222 | Steele Lake | 136N K61E T35N R61E | BK LCI | 1136 | East Creek | 19N 65E | RB |
| 1045 | Buck Creek | 47N 58E | RB | 1405 | Tabor Creek | 41N 61E | BK. RB. TT | 3257 | Verdi Lake | T32N R59E | LCT | 1141 | Egan Creek | 23N 63E | RB |
| 1047 | Bull Camp Creek | | RB | 1410 | Talbot Creek | 32N 58E | BK | 3770 | Willow Creek | | LMB, CC, | 1143 | Eightmile Creek | 18N 68E | RB |
| 1050 | Bull Run Creek Burns Creek | 43N 52E 40N 53F | BK, RB BK BB | 1412 | Taylor Canyon | 39N 52E | BN, RB | 0/70 | Reservoir | | CR, LCT | 1162 | Geyser Creek | 10N 65E | BK, RB |
| 1052 | California Creek | 45N 54E | RB | 1413 | T Creek | 42N 60E | LCT | 3273 | Reservoir | T44N R50E | RB RB | 1176 | Hendrys Creek | 16N 70E | BCT |
| 1054 | Camp Creek | 44N 61E | RB | 1414 | Telephone Creek | - | RB | 3414 | Goat (Right Fork) | T32N R58F | ЯК | | Huntington Creek | 25N 55E | BN, RB |
| 1056 | Canyon Creek | 46N 61E | BK, RB | 1420 | Thorpe Creek | 33N 58E | BK | 1450 | Lake | | | 1190 | Illipah Creek | 17N 58E | BN, RB |
| 1057 | Cap Winn Creek | 43N 53E | RB | 1426 | Toe Jam Creek | 40N 49E | LCT | | | | LMB, SMB, | 1195 | Big Indian Creek | 21N 65E | BK, RB |
| 1065 | Cherry Creek | 47N 60E | RB DD | 1427 | Toyn Creek | 28N 57E | BK | 4010 | Reservoir | T43N R55E BT | BT, RB, BC, | 1215 | Kalamazoo Creek | | BK, BT, RB |
| 1040 | Chino Creek | 42N 33E | | 1428 | T Irail Creek | 44N 53E | BK, RB | | | | TT, WI | 1220 | Lehman Creek | | BN, KB, BC |
| 1078 | Cohh Creek | 45N 53F | RK RR | 1430 | Trout Creek | 4/N 69E | | | South Fork | | LMB, SMB, | 1260 | McCov Creek | 3C0 NTZ | EN DE EC |
| 1081 | Cold Creek | 33N 59E | BK, LCT | 1442 | Van Diizer Creek | 3/N 53F | RK RB | 4016 | Reservoir | T32N R55E CC | CC, BT, RB, BC WI | 1255 | Meadow Creek | | BN BN |
| 1083 | Colonel Moore Creek | 31N 59E | BK | 1453 | Waterpipe Canyon | | RB | 8000 | Ruby Lake Collec- | T27N R58E | LMB, BK, | 1268 | Muncy Creek | | BK, RB, BC, BCT |
| 1085 | Columbia Creek | 44N 52E | BK, RB | 1455 | Weeks Creek | 35N 61E | BK. RB | | | | | 1276 | Odgers Creek | 18N 66E | RB |
| 1086 | Coon Creek | 47N 68E | YCT | 1464 | Willow Creek | 43N 58E | RB | 3316 | Reservoir | T46N R16E | RB | 1281 | Paris Creek | 25N 62E | BK |
| 1087 | Coon Creek | 46N 57E | RB | 1465 | Willow Creek | 39N 50E | LCT | | | | | 1290 | Piermont Creek | 19N 66E | BN |
| 1088 | Copper Creek | 44N 57E | RB | 1478 | Wines Creek | 31N 59E | BK | EUREK | EUREKA COUNTY | | | 1295 | Pine Creek | 13N 68E | BCT |
| 1089 | Corral Creek | 47N 58E | RB | 1484 | Frazier Creek | 39N 47E | LCT | STREAMS | ٩S | S | SPECIES | 1343 | Seigel Creek | 21N 65E | RB |
| 1090 | Corral Creek | 28N 57E | BK | 1502 | Shack Creek | 47N 62E | RB | 1104 | Coyote Creek | 36N 51E | LCT | 1350 | Shingle Creek | 13N 68E | BN, BC |
| 1093 | Cottonwood | 44N 60E | RB | 1503 | Mayhew Creek | 29N 58E | BK | 1201 | Jack Creek, Little | 36N 51E | LCT | 1359 | Silver Creek | 15N 69E | BCT |
| | Cottonwood | | | 1508 | Ackler Creek | 36N 60E | BK | 1237 | Maggie Creek | 36N 52E | LCT | 13/0 | Smith Creek | 3N 29E | BU DCT |
| 1094 | Creek | 43N 52E | RB | 2121 | Grav/s Creak | 37N 61E | RK | 1286 | Pete Hansen Creek | 24N 50E | LCT | 1303 | Stentoe Creek | 15N 65F | |
| 1098 | Cottonwood | 47N 63E | RB | 1517 | Thomas Creek | 32N 58E | В Ж | 1318 | Roberts Creek | + | BK, BT, RB | | Strawberry Creek | 14N 69E | BCT |
| 1101 | Colloar Creek | 45N 59F | RT RR | 1527 | Box Canyon Creek | | BK | 1579 | Allison Creek | 17N 50E | BK | 1401 | Sunkist (North) | 21N 65E | BK |
| 1104 | Coyote Creek | 36N 51E | LCT | 1528 | Browns Gulch | 46N 53E | RB | 1948 | Simpson Creek | 19N 54E | BK | 1402 | Creek | 17N1 2 2 E | |
| 1116 | Dave Creek | 47N 58E | BT, RB | 1524 | Clave Creek | Z/N 58E | Yn C | 2010 | Humboldt River | 31N 51E | RR CC RB | 1409 | Tailings Creek | 100 KI | I MB |
| 1132 | Dry Creek | 42N 62E | RB | 1538 | Dawley Canvon | 29N 58E | a Xa | 2011 | Humboldt River | 33N 48E | LMB, CC | 1424 | Timber Creek | 18N 65E | BK, RB |
| 1140 | Fall Creek | 46N 59E | BI, KB | 1539 | Deer Creek | 47N 61E | RB | | | | | 1457 | White River | 12N 60E | BK, BT, RB |
| 1151 | Foreman Creek | 4/N 53F | | 1540 | Dorsey Creek | 36N 55E | RB | LAKES / | LAKES AND RESERVOIRS | | SPECIES | 1460 | Willard Creek | 14N 68E | BCT |
| 1153 | Fox Creek | 45N 58E | RB B | 1543 | Echo Canyon | 31N 58E | BK, RB | 3249 | Tonkin Reservoir | 23 1/2N | RB | 1462 147E | Williams Creek | 13N 68E | RB, BC |
| 1156 | Furlong Creek, | 31N 58E | BK. LCT | 1555 | Indian Creek | 45N 51E | RB | | | | LMB, SMB, | 1544 | Ellison Creek | 14N 59E | RB |
| 4410 | North | 111100 | TO I | 1556 | Johnson Creek | 35N 61E | BK | /TCC | Darun Pit | | CC, BG, RB | 1560 | Mill Creek | 14N 69E | BCT |
| 44CT1 | Gance Creek | 39N 54E | | 1558 | Mill Creek | 45N 53E | RB | | | | | 1563 | Ridge Creek | 13N 68E | BCT |
| 1165 | Gold Creek | 44N 56F | | 1565 | Sagehen Creek | 47N 54E | BK, RB | LANDE | LANDER COUNTY | | | 1594 | North Creek | 10N 65E | BK, RB |
| 1166 | Goose Creek, Big | _ | YCT | 1567 | Sheep Creek | 47N 60E | RB | STREAMS | | | SPECIES | 1672 1027 | Cherry Creek | 24N 62E | RB G |
| 1167 | Goose Creek, | 14NI 47E | VCT | 15/5 | Secret Creek | 39N 45E | | 1020 | Big Creek | | BK, BI, KB | 1730 | stephens Creek | TON OOE | KB |
| 1011 | Little | 401V 0/ L | Ţ | 1576 | Deer Creek | 39N 45E | | 1036 | Birch Creek Boone Creek | 22N 44E Br | BK, BI, KB BK | | | | |
| 1175 | Hawes Creek | 47N 61E | RB | HOCT | Deel Cleek | | dУ | TUCU | הסווב כוכני | 714 177 | ĥ | | | | |

EASTERN REGION FISHABLE WATERS KEY

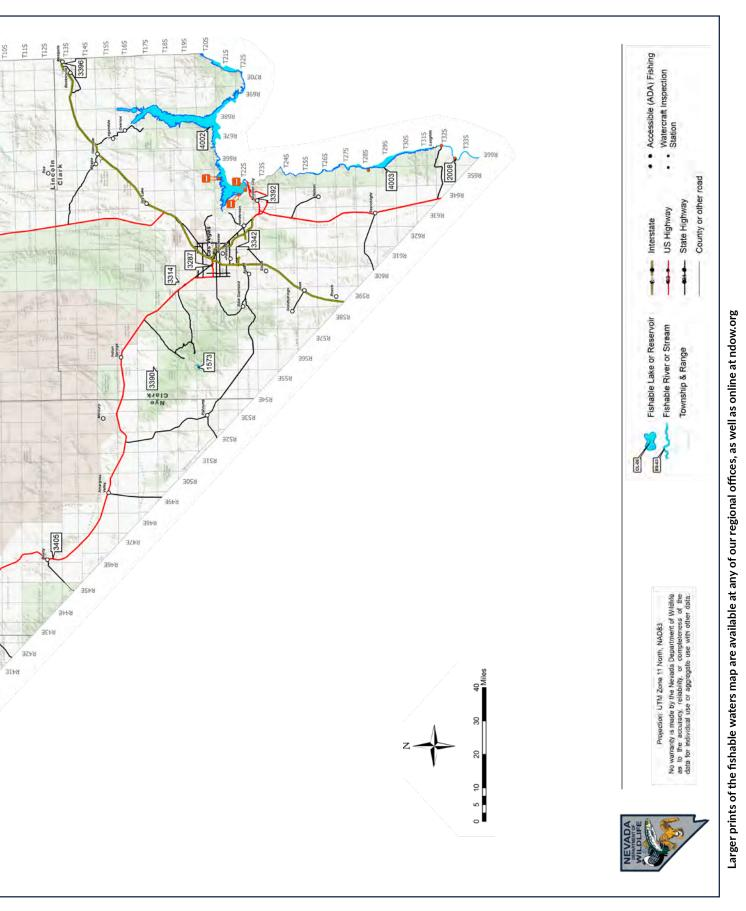
| | | | BK | 1585 | noby George | 44N 53E | RB | 1039 | | 15N 43E | BK. RB | | LARES AND RESERVOIRS | | |
|------|-------------------------------|---------|-------------------|--------------|--------------------------|---|---------------------|----------|--------------------------------|--------------------|----------------------|-----------|--|---|-----------------|
| 1180 | Horse Creek | 34N 61E | BK | | Creek | | | | Creek | | | 3009 | Baker Lake | T13N R68E | BCT |
| 1182 | Humboldt River, North Forb | 42N 53E | LCT | 1588 | Miller Creek | 46N 54E 30N 58F | RB | 1053 | Callaghan Creek | 21N 45E 16N 38F | BK, RB | 3012 | Bassett Lake | T19N R63E | LMB, BG, PR |
| | Little Humboldt | | t) - | 1000 | | 46N 54 | á d | 1058 | Carselev Creek | 15N 43E | BK, BT, RB | 3041 | Cave Lake | T15N R65E | BN, RB |
| 1184 | River, South Fork | 41N 45E | ICI | 0%CI | Pixley Creek | 1/2E | KB | 1107 | Crippen Canyon | 29N 45E | RB | 0000 | Cold Creek | DEEE | LMB, RB, |
| 1200 | Jack Creek | 42N 52E | BK, RB | 1591 | Secret Creek | 34N 59E | BK | 1109 | Crum Canyon | 30N 46E | BK | 3047 | Reservoir | | BC |
| 1201 | Jack Creek, Little | 36N 51E | LCT BT DB | 1605 | Thompson Creek | 31N 59E | BK, LCT | 1172 | (Rock) Creek | 23NI 45E | DB | 3051 | Comins Lake | T15N R64E | LMB, BN, RB |
| 1206 | Jack Creek | 43N 62E | RB | 0101 | Road Canvon | | | 1193 | Indian Creek | 29N 46E | N XB | 3130 | Illipah Reservoir | T17N R58E | BT, RB |
| | Jarbidge River. | | | 1658 | Creek | 40N 53E | LCT | 1198 | Iowa Creek | 22N 44E | RB | 2005 | Db. 1 also | | LMB, BK, |
| 1208 | West Fork | 45N 58E | BT, RB, W | 1807 | Warm Creek | 39N 53E | LCT | 1199 | Italian Creek | 20N 43E | BK | CUZE | kuby Lake | | BN, RB, TT |
| 1209 | Jarbidge River, East Fork | 47N 59E | RB, W, BT, RED | 1828 | Deer Creek, West Fork | 43N 61E | RB | 1220 | Kingston Creek | 16N 43E | BN, RB | 3216 | Silver Creek Reservoir | T14N R70E | TT, BCT |
| 1217 | Kleckner Creek | 31N 58E | BK | 1832 | Maggie Creek | 33N 52E | LCT | 1260 | Mill Creek | 30N 4JE | RK PR | 2272 | Sacramento Pass | T15N D40E | ad |
| 1222 | Lamoille Creek | | BK, RB, TT | 2001 | Bruneau River | 44N 57E | RB, W | 1288 | Peterson Creek | 15N 40E | BK | 0100 | Pond | | |
| 1224 | Leach Creek | 35N 61E | BK | | | | LMB, SMB, | 101 | | 101101 | BK, BT, RB, | 3140 | Johnson Lake | I 13N K68E | BCI |
| 1229 | Lewis Creek | 40N 49E | | 2009 | Humboldt River | 35N 56E | BB, CC, BG, BN | 1014 | Keese Kiver | TOIN 42E | LCT | | | | |
| 1231 | Lime Creek | 47N 61E | RB | | | | I MB SMB | 1333 | Santa Fe Creek | 16N 43E | LCT | | | | |
| 1233 | Creek | 31N 58E | BK, RB, LCT | 2010 | Humboldt River | 32N 52E | BB, CC, RB | 1358 | Shoshone Creek Silvar Creek | 16N 43E 21N 44E | LCI BK | | | | |
| 1234 | Loomis Creek | 41N 62E | BK | | Humboldt River. | | SMB, CC, | 1364 | Skull Creek | | BK. BN. RB | | | | |
| 1235 | Lutts Creek | 32N 59E | BK | 2014 | South Fork | | BK, BN, KB, BC W | 1369 | Smith Creek | | BK, BN, RB | | | | |
| 1237 | Maggie Creek | 37N 52E | LCT | | Owyhee River | | SMR VP | 1391 | Steiner Creek | 4N 29E | BK, BN | | | | |
| 1240 | Marsh Creek | 43N 52E | RB | 2015 | East Fork | 42N 55E | BN, RB | 1436 | Trout Creek | 29N 45E | BK, RB | | | | |
| 1241 | MaRBin Creek | 45N 56E | BK, RB | 2016 | Owyhee River, | 13N FOF | SMB, BN, | 1471 | Willow Creek | 32N 43E | BN, RB | | | | |
| 1243 | Marys River | 43N 58E | | 0107 | South Fork | | RB, W | 1500 | Trout Creek | _ | ß | | | | |
| 124/ | | | | 2017 | Salmon Falls River | 45N 64E | SMB, BN, | 1580 | Frenchman Creek | 16N 44E | BK | | | | |
| 1253 | McDonald Creek | 47N 55E | RB | | Salmon Falls River | | KB, W | 1581 | Cowboy Rest Creek | 5N 27E | RB | | | | |
| 1254 | Meadow Creek | 46N 55E | RB | 2031 | North Fork | 47N 62E | BN, RB | 1945 | Galena Creek | 31N 44E | RB | | | | |
| 1257 | Merritt Creek | 47N 54E | BK, RB | 2032 | Salmon Falls River, | 45N 62E | BN, RB | 2010 | Humboldt River | 33N 48E | LMB, SMB, | | | | |
| 1259 | Mill (Hays) Creek | 42N 53E | BK, RB | 1000 | South Fork | 14M FOF | | | | | BB, CC, RB | | | | |
| 1261 | Miller Creek | 45N 57E | RB | 1239 | Manogany Creek | 31N 58E | | 2011 | Humboldt River | 33N 48E | LMB, CC | | | | |
| 1269 | Nelson Creek | 39N 50E | BK | OOCT | Segunda Creek | | DN, KD, LUI | | | | LMB, SMB, BB, CC. | | | | |
| 1282 | Pearl Creek | 28N 57F | RK ICT | LAKES AND RE | AND RESERVOIRS | S | SPECIES | 2012 | Humboldt River | 33N 44E | WC, CR, | | | | |
| 1284 | Penrod Creek | 44N 55E | RB | 3705 | Dubit 1 vide | T74NI D57E | | | | | BG, WP | s pec | SS AL | ons | - |
| 1291 | Piney Creek | 47N 68E | BK, YCT | 070 | | | BN, RB, TT | 3311 | Gillman Spring | 17N 44E | RB | | | Bullhead Cathsh Bullhead Cathsh Bourseith Trout | Trout |
| 1292 | Pine Creek | 45N 58E | BT, RB | 3005 | Angel Lake | T36N R61E BK, RB, TT T25N D71F D1 TT | BK, RB, TT | | CICCN | | | BCT. | BCTBonneville Cutthroat Trout | ille Cutthroat | Trout |
| 1299 | Pole Creek | 46N 59E | BK, RED | 3020 | Boulder Lake | | BK, LT | IAKFS | AKES AND RESERVOIRS | v | SPECIES | BG | BGBluegill Sunfish | Bluegill S | unfish |
| 1304 | Pratt Creek | 41N 54E | ECT | 3029 | Carlin Dond | 134N K3/E | LIMB, BU RR | | Willow Creek | TOANDAOF | | BK | BKBrook Trout | Brook | Trout |
| 1317 | Rattlesnake Creek | 3UN D/E | A D D | 3048 | Cold Lakes | T33N R59F | ž | 32/1 | Pond | I JIN K4JE | | | • | Browr Dill | Trout |
| 131/ | Dobineon Creek | 43N 54E | | 3076 | /oir | | RB | 3281 | Groves Lake | T16N R43E | | | B1 | Channel (| atfish |
| 1321 | Rohinson Creek | 33N 60F | ay ya | 1 | | | Σ | 3293 | Smith Creek Pond T18N R39E | T18N R39E | BT, RB | CR | CCCrappie | 0 | rappie |
| 1322 | Rock Creek | 37N 47E | LCT | 30// | Reservoir | 145N K51E | | | | | | LCT | LCTLahontan Cutthroat Trout | an Cutthroat | Trout |
| 1328 | Salmon Creek | 47N 54 | RB | 3083 | Echo Lake | T32N R58E | BK, MT | CTRF AMS | WHITE PINE COUNTY STRFAMS | | SPECIES | MT B. | LMB | Largemout Mackinaw | ר Bass Trout |
| | | 1/2E | | 3089 | Eavre Lake | T31N R58F | K N | | | | BK. RB. BC. | RB | RBRainbow Trout | Rainbow | Trout |
| 1329 | salmon Creek, Little | 47N 54E | RB | 3110 | Greys Lake | T36N R61E | LCT | 1012 | Baker Creek | 13N 69E | BCT | RED. | | Redband Trout | Trout |
| 1339 | Schoer Creek | 36N 61E | BK, RB | 3111 | Griswold Lake | T32N R58E | | 1017 | Bassett Creek | 18N 66E | RB | | | Tiger Trout | Trout |
| 1340 | Schoonover Creek | 42N 53E | RB | 3119 | Hidden Lakes | T33N R59E | | 1018 | Bastian Creek | 15N 66E | BN, RB | > | WWhitefish | ла МЛ | itefish |
| 1344 | Seitz (Rabbit) | 32N 58E | BK, LCT | 3134 | Island Lake | T32N R58E | BK, BC | 1029 | Big Wash | 12N 69E | BCT | WI. | | Wiper | Wiper |
| 1345 | Seventy-Six Creek 44N 58F | 44N 58F | RB | 3135 | Reservoir | T43N R63E | | 1033 | Bird Creek | 18N 65E | BK, RB | ם - גר | YC I Yellowstone Cutthroat Trout Vallow Darch | ne Cutthroat Irout Vallow Darch | Darch |
| | | | 1 | | | | | | | | | | | | כ |

EASTERN REGION FISHABLE WATERS KEY

SOUTHERN REGION FISHABLE WATERS MAP



SOUTHERN REGION FISHABLE WATERS MAP



| WATERS KE | |
|------------------|--|
| FISHABLE V | |
| | |
| N REGION | |

| CLARK | CLARK COUNTY | | | |
|---------|---------------------------|---------|--|--|
| STREAMS | MS | | SPECIES | |
| 2008 | Colorado River | 32S 66E | LMB, SMB, STB, BB, CC, BG, GS, RS, RB | |
| 1573 | Carpenter Canyon Creek | 20S 56E | ГСТ | |
| | | | | |

| | CICCN | | |
|-------|--|-----------|--|
| LAKES | LAKES AND RESERVOIRS | S | SPECIES |
| 3287 | Lorenzi Park Pond T20S R61E | T20S R61E | CC, BG, RB |
| 3314 | Floyd Lamb Park Pond | T195 R60E | T195 R60E CC, BG, GS, RB |
| 3342 | Sunset Park Pond T22S R61E | T22S R61E | LMB, CC, BG, GS, RB |
| 3390 | Cold Creek Pond | T17S R56E | RB |
| 3392 | Boulder City Pond/Veteran's Park | T23S R64E | T23S R64E CC, BG, RB |
| 3396 | Mesquite Urban Pond | T13S R71E | CC, RB |
| 4002 | Lake Mead | T21S R65E | LMB, SMB, STB, BB, CC, CR, BG, GS |
| 4003 | Lake Mohave | T295 R65E | LMB, SMB, STB, BB, CC, BG, GS, RB |
| | | | |

| ~ | |
|----------|------|
| <u> </u> | |
| | |
| ~ | |
| | |
| ~ | |
| 0 | |
| U. | |
| - | |
| 5 | |
| | |
| _ | 1 |
| 1 | Ľ |
| ~ | 22 |
| <u></u> | R |
| ш. | 1n |
| 5 | |
| 5 | H. |
| S | n li |
| 1.1 | 17 |

| ESMER | ESMERALDA COUNTY | | |
|---------|--------------------------------|----------|------------|
| STREAMS | MS | | SPECIES |
| 1067 | Chiatovich Creek | 1S 34E | BK, BN, RB |
| 1117 | Davis Creek | 2S 34E | BK, RB |
| 1192 | Indian Creek | 2S 34E | BK, RB |
| 1227 | Leidy Creek | 2S 34E | BK, RB |
| 1258 | Middle Creek | 1S 33E | BK, RB |
| 1285 | Perry Aiken Creek | 3S 35E | RB |
| 1429 | Trail (Rose) Can- yon Creek | 1S 33E | BK |
| | | | |
| LAKES | LAKES AND RESERVOIRS | S | SPECIES |
| 0100 | | TOC DOCT | |

| SPECIES | RB | RB |
|----------------------|------------------|---------------------------|
| ss | T35 R38E | T1S R34E |
| LAKES AND RESERVOIRS | Silver Peak Pond | Trail Canyon Reservoir |
| LAKES | 3218 | 3251 |

| - | |
|--------|--|
| Ц | |
| 2 | |
| 0 | |
| У Ц | |
| ~ | |
| 1 | |
| 5 | |
| | |
| Ц | |
| | |

| STREAMS | v/ach | 56 71F | SPECIES | - N |
|-------------|-------------------------------|--------------|-------------------------|-----|
| 1023 | Beaver Dam Wash | 55 /IE | KB | 1 |
| 1077 | Clover (Big Springs) Creek | 4S 67E | RB | |
| 1098 | Cottonwood Creek | 2N 56E | BK | 1 |
| 1137 | Eagle Valley Creek | 2N 69E | BN, RB, TT | 1 |
| 1701 | Pine Creek | 2N 57E | BK | |
| LAKES | AND RESERVOIRS | S | SPECIES | - |
| 3082 | Eagle Valley | T2N R69E | LMB, CR, GS, BN, RB, | |
| | Keservoir | | , LT | |
| 3170 | Nesbitt Lake | T4S R60E | LMB, BB, CR, BG, GS | 1 |
| 3182 | Pahranagat Lake, Upper | T7S R61E | LMB, BB, CR, BG | - |
| 3286 | Echo Canyon Reservoir | T15N R18E | LMB, CR, RB | - |
| U U U | NYE COUNTY | | | |
| STREAMS | MS | | SPECIES | ~ |
| 1014 | Barker Creek | 11N 44E | BK, RB | • |
| 1015 | Barley Creek | 10N 48E | BK, BN, RB | - |
| 1024 | Belcher Creek | 11N 42E | BK, RB | ÷. |
| 1039 | Bowman (Clear) Creek | 15N 43E | BK, RB | ÷ |
| 1041 | Broad Creek | 11N 42E | BK | ÷. |
| 1066 | Cherry Creek | 3N 57E | BN, RB | ÷. |
| 1071 | Clear Creek | 11N 49E | BK, RB | ÷. |
| 1072 | Clear Creek | 13N 41E | BK | ÷. |
| 1097 | Cottonwood Creek | 10N 48E | BK, BN, RB | - |
| 1098 | Cottonwood Creek | 2N 56E | BK | - |
| 1099 | Cottonwood Creek | 15N 42E | LCT | - |
| | | | | _ |

| | | | | | 1 | 1 | | | | | | | | | | | | | | _ | _ | | | | _ | | | | |
|---------------------|------------|----------------------|------------------|------------------------|--------------|--------------|----------------|-------------|---------------|------------|-----------------------|-----------------------|----------------|---------------|---------------|----------------------|--------------|---------------|----------------------|-------------------|-------------------|-----------------|-------------------------|---------------------|----------------|-------------------------|------------------------|------------|--------------|
| SPECIES | BK, BN, RB | RB | LCT | BK | LCT | BK, BN | BK, BN, RB | BK, BN, RB | BK, BN, RB | BK, BN, RB | BN | BK, BN, RB | LCT | BK, BN, RB | BK, BN | BK, BN | BN, RB | BK, LCT | BK | BK, RB | BK, RB | BK | BK, RB | RB | BN | BK | RB | BK | RB |
| | 10N 42E | 12 1/2N 42E | 14N 41E | 10N 45E | 13N 41E | 12N 45E | 11N 47E | 13N 42E | 8N 42E | 11N 46E | 14N 40E | 11N 41E | 15N 42E | 11N 49E | 12N 41E | 15N 46E | 13N 42E | 14N 42E | 6N 57E | 12N 42E | 12N 42E | 13N 42E | 15N 44E | 14N 49E | 10N 46E | 5N 47E | 10N 48E | 3N 56E | 14N 50E |
| STREAMS (CONTINUED) | Jett Creek | Last Chance Creek | Marysville Creek | Meadow Canyon Creek | Mohawk Creek | Moores Creek | Mosquito Creek | Ophir Creek | Peavine Creek | Pine Creek | Reese River, Lower | Reese River, Upper | San Juan Creek | Sawmill Creek | Stewart Creek | Stoneberger Creek | Summit Creek | Tierney Creek | Troy Canyon Creek | Twin River, North | Twin River, South | Wisconsin Creek | Bowman (Clear) Creek | Copenhagen Creek | Corcoran Creek | Georges Canyon Creek | Green Monster Creek | Pine Creek | Blairs Creek |
| STREA | 1213 | 1223 | 1244 | 1256 | 1263 | 1264 | 1266 | 1277 | 1283 | 1294 | 1314 | 1315 | 1332 | 1336 | 1394 | 1395 | 1398 | 1423 | 1437 | 1439 | 1440 | 1480 | 1695 | 1696 | 1697 | 1698 | 1699 | 1701 | 3017 |

| LAKES | LAKES AND RESERVOIRS | S | SPECIES |
|-------|------------------------------------|-----------|--------------------|
| 3061 | Dacey Reservoir | T6N R61E | LMB, BB, RB |
| 3116 | Haymeadow Reservoir | T6N R61E | LMB, BB, CR, RB |
| 3309 | Cold Springs Reservoir | T6N R61E | LMB, BB, CR, RB |
| 3353 | Sportsmans Park/ Rye Patch Pond | T5N R44E | GS, RB |
| 3397 | Adams-McGill Reservoir | T6N R61E | LMB, BB, CR, RB |
| 3405 | Beatty Urban Pond | T12S R47E | LMB, RB |
| | | | |



| Species Abbreviations |
|--|
| BBBullhead Catfish BC Bowenth Trout |
| BGBluegill Sunfish |
| BKBrook Trout BNBrown Trout |
| BNBrown Trout |
| CCChannel Catfish |
| CRCrappie |
| GSGreen Sunfish |
| LCTLahontan Cutthroat Trout |
| LMBLargemouth Bass |
| RBRainbow Trout |
| RSRedear Sunfish |
| SMBSmallmouth Bass |
| STBStriped Bass |
| TTTiger Trout |
| WIWiper |
| YPYellow Perch |

BK, RB

13N 41E 11N 49E

Crane Creek

1106 1115 BN

6N 59E

Forest Home Creek Danville Creek

1152

LCT LCT BK, RB BK, BN

4N 56E 7N 46E

Hooper Canyon Creek Hunts Canyon Creek

1178 1188 1189 1210

Ma Ma

12N 40E 10N 44E

Illinois Creek

Jefferson Creek

SOUTHERN REGION FISHABLE WATERS KEY

26



RV Service & Repair Truck & Auto Service & more Diesel Performance Enhancements



Monday-Friday 8am-5pm • Saturday 8am-12pm 1417 Industrial Way • Gardnerville, NV www.bobsperformancecenter.com



SIMMS (MPILA ORVIS

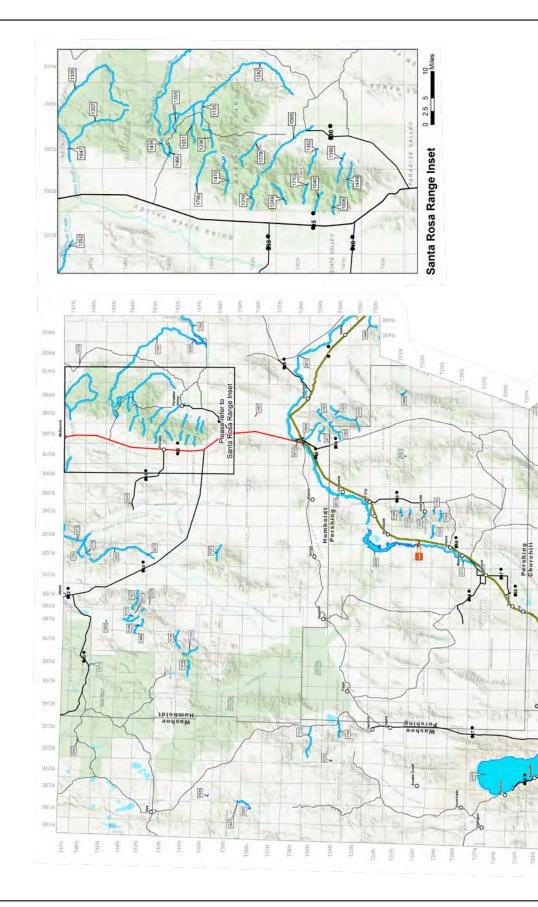
310 SILVER STREET, ELKO 775-934-4565 WWW.ELKOFLYSHOP.COM

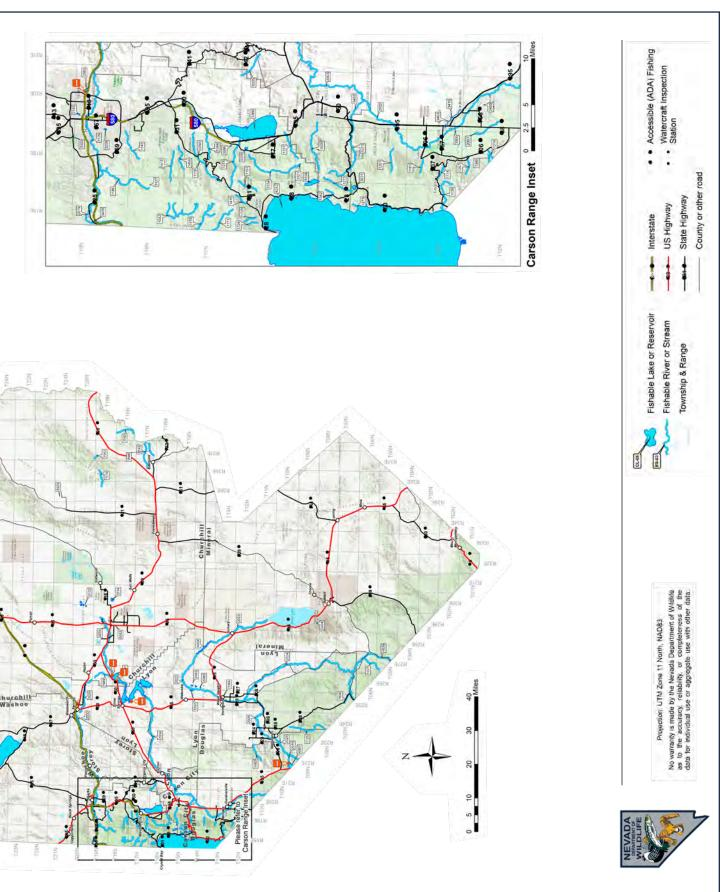
RIO.

28 WESTERN REGION FISHABLE WATERS MAP



CARSON CITY, CHURCHILL, DOUGLAS, HUMBOLDT, LYON, MINERAL, PERSHING, STOREY, AND WASHOE COUNTIES





WESTERN REGION FISHABLE WATERS MAP 29

Larger prints of the fishable waters map are available at any of our regional offices, as well as online at ndow.org

| WEST CARSON STREAMS | | | REGION FISHABLE WATER STREAMS (CC STREAMS (CC STREAMS (CC | E WATEF | TERS KEY AS (CONTINUED) Barlett Creek |) 14N 19E | SPECIES BK, RB | STREAN | STREAMS (CONTINUED) | | SPECIES | STREAMS | STOREY COUNTY STREAMS | | SPECIES |
|---------------------------|-----------------------------|----------|--|--------------|---|--------------------|---------------------------|----------|----------------------------|-----------------|------------------------|--------------|---------------------------------|---------------|-------------------------|
| 1009 | Ash Canyon Creek | 15N 19E | BK, RB | 1027 | Big Creek | 44N 30E | BN | 1483 | Creek | 11N 23E | BK DAD CAD | 1005 | American Flat Wash | 16N 21E | RB |
| 1073 | Clear Creek North Canvon | 15N 20E | BK, RB | 1037 1046 | Bottle Creek Buffalo Creek | 40N 32E 42N 38E | BK, RB BK, RB | 2004 | Carson River | 2N 31E | BB, CC, WC, YP. | 0,000 | | | LMB, BB, CC, GS, BK, |
| 5/21 | Creek | 15N 18E | BK | 1070 | Clear Creek | 44N 40E 34N 39E | BK, KB BK, RB | | | | GS, BN, RB, WP | 6102 | Iruckee Kiver | 17N ZIE | BN, RB, LCT W, SP |
| 1342 | Secret Harbor Creek | 15N 18E | BK, RB | 1095 | Cottonwood Creek, Big | 40N 40E | BK, RB | 2020 | Truckee Canal | 20N 24E | LMB, BB, BN PB | 2020 | Truckee Canal | 20N 23E | LMB, BB, BN RB |
| 2003 | Carson River | 15N 20E | LIMB, SMB, BB, CC, WC, YP. | 1135 1183 | Dutch John Creek Humboldt River, | 44N 40E 44N 40E | BK, RB BK, BN, RB, | 2022 | Walker River | 1S 33E | LMB, CC, BN. RB | WASHO | WASHOF COUNTY | | |
| | | | GS, BN, RB, WP | 1218 | Little, NF Kings River | 47N 33E | LCT BK, RB | 2024 | Walker River, East Forb | t 12N 26E | LMB, BN, PB W/ | STREAMS | vIS | | SPECIES |
| | | | | 1228 | Leonard Creek | 42N 29E | BK, RB | | Mollor Diver | | LMB, SMB, | 1005 | American Flat Wash | 2N 30E | RB |
| LAKES | LAKES AND RESERVOIRS | | SPECIES BK RB | 1236 1242 | Lye Creek Martin Creek | 44N 39E 42N 40E | BK, RB BN, RB | 2025 | West Fork | 10N 23E | CC, BN, RB, W | 1042 | Bronco Creek | 18N 18E | BK, RB, LCT |
| 3158 | Marlette Lake | R18E | LCT | 1249 | McConnell Creek | 42N 38E | BK | | Walker River, | | LMB, BN, | 1044 | Browns Creek | 17N 19E | BK |
| | | | LMB, BB, KS BN MT | 1252 | McDermitt Creek | 47N 36E | BK, RB, LCT | 5020 | West Fork | 11N 24E | KB, W, SMB | 1145 | Evans Creek | 18N 19E | H H |
| 4012 | Lake Tahoe | R18E | RB, W, LCT, | 1302 | Pole Creek | 35N 39E | BK | 2029 | Truckee Canal | 20N 25E | BN, RB | 1154 1158 | Franktown Creek Galena Creek | 16N 19E | BK BK |
| | Bailv Fishine | | BK BG GS BN | 1305 | Quinn River, East Fork | 47N 41E | BK, BN, RB | I AKES / | I AKES AND RESERVOIRS | sc | SDECIES | 1169 | Granite Creek | 34N 23E | BK |
| 3402 | Pond | R20E | RB RB | 1307 | Quinn River, | 46N 40E | BN. RB | | | | WB, LMB, | 1170 | Gray Creek | 2S 33E | BK, BN, LCT |
| CHURC | CHURCHILL COUNTY | | | 1310 | South Fork Rebel Creek | 43N 38E | BK, RB | 4001 | Lahontan | T3N R30E | SB, BB, CC, WC, CR, | 1171 | West Fork Gray | 2S 33E | BK, LCT |
| STREAMS | MS | | SPECIES | 1323 | Rock Creek | 34N 39E | BK | | | | WP, WI, SMB | 1186 | Hunter Creek | 18N 18E | BK, RB, BN |
| 1140 | Edwards Creek | 19N 38E | LCT | 1355 1362 | Singas Creek | 45N 40E 42N 39E | BK, RB | 3150 | Base Dond | T14N | LMB, BG, | 1191 | Incline Creek | 16N 18E | KS, BK, |
| 1745 | Willow Creek | 17N 37E | LCT | 1379 | Solid Silver Creek | 43N 39E | RB | DCTC | | R26E | RB | 1278 | Onhir Creek | 17N 19F | RK, W |
| 1943 | Cherry Creek | 19N 37E | BK, BN | 1380 | Sonoma Creek | 35N 39E | BK, RB | 3280 | Cooling Pond | R25E | LIMB, BB, CC. RB | 4040 | Red Mountain | | |
| 1949 | Truckee Canal | 19N 26E | RB, BN | 1396 | Stone House Creek | 41N 39E | BK, LCT | 3364 | Mountain View | T13N | RB | 1312 | Creek Sawmill Creek | 35N 22E | AN N |
| | | | BB, CC, | 1417 | Thomas Creek | 35N 38E | RB | 1,00 | Fond | T14N | LMB, BG, | 1416 | Third Creek | - | KS, BK, RB, |
| 2005 | Carson River | 19N 26E | WC, YP, GS, BN, RB, | 1449 | Wash ONeil Creek | 41N 38E | BK, RB | 3365 | Hinkson Slough | R26E | BN, RB, BC | 1410 | Thomas Creek | _ | BN, W |
| | | | WP | 1470 | Willow Creek | 44N 38E | BK, RB | 3381 | North Pond | T1S R33E | LMB, BG, RB, CC | 1456 | Whites Creek | 18N 19E | BK, RB |
| 2005 | Carson River, | 19N 28E | BB, CC, WC, CR, | 1495 1496 | Canyon Creek Knott Creek | 45N 39E | BK, RB BK RB | 4009 | Weber Reservoir | | LMB, CC, | 1724 | First Creek | 16N 18E | BK, RB |
| 0000 | Truchon Canal | JUNI JZE | YP, WP, SP | 0 | Humboldt River. | | LMB, CC, | | | K28E | WC, CK, SP | 571 | Second Creek | 16N 18E | BK, KB LMB, BB, |
| 1646 | Big Den Creek | 17N 37E | LCT | 1497 | Little | 41N 41E | СR, YP, TT, WP, WI, TM | MINERAL | MINERAL COUNTY | | CDFCIFC | 2019 | Truckee River | 19N 18E | CC, GS, BK, BN, RB |
| | | , L | CDFCIFC | 1184 | Humboldt River, | 42N 44E | RB, LCT | 1327 | Rough Creek | 5N 27E | BN, RB | | | _ | LCT, W, SP |
| LANES | | T10N | WB, LMB, | 1500 | Trout Creek | 32N 43E | RB | 1639 | Bodie Creek | 5N 27E | BN, RB | 1447 | Wall Canyon Creek | 38N 19E | BN, RB, BC |
| 3114 | Reservoir | R30E | BB, CC, CR, SP, BG | 1644 | Water Canyon Creek | 35N 38E | BK, RB | 2023 | Walker River | 12N 29E | CC, WC, | IAKES | I AKES AND RESERVOIRS | | SPECIES |
| 0100 | | | WB, LMB, BB, CC, | 1710 | Falls Canyon Creek | 42N 38E | LCT | | | | BG, SP | 3026 | Boulder Reservoir | | RB |
| 3132 | indian Lakes | R29E | WC, CR, | 1779 | Raster Creek | 46N 32E | BK, RB | LAKES / | LAKES AND RESERVOIRS | | SPECIES | | | T46N | |
| | Dixie Vallev | T21N | YP, SP LMB. BG. | 1780 | Log Cabin Creek | 47N 32E | BK, RB | 4009 | Weber Reservoir | T14N R28E | LMB, CC, WC, CR, SP | 3040 | Catnip Reservoir | R22E | LCT |
| 3323 | Ponds | R35E | GS 1 MD CC | 1781 | North Fork | 14N 19E | LCT | 3204 | Rose Creek | T8N R29E | TT | 3066 | Davis Creek Pond | 11 /N R19E | RB |
| 3382 | Liberty Pond | R29E | LMB, ככ, BG, RB | 1938 | Flat Creek Colman Creek | 44N 39E 41N 26F | BK, RB | | Reservoir | | | 3121 | Hobart Reservoir | T15N E | BK, RB, BC, TT |
| | | | | 1944 | Elder Creek | 33N 44E | BK, RB | | | | | | | JITY | = |

WESTERN REGION FISHABLE WATERS KEY

| Lahontan Reservoir T18N Reservoir W Robe W Robe W Robe NS AMS T18N RS NS NS AMS T18N RS SN AMS AMS SN SN AMS Clear Creek 13N 19E B AMS Clear Creek 13N 19E B Dogget Creek 13N 19E B James Creek 13N 19E B James Creek 14N 19E B James Creek 12N 19E B James Creek 12N 19E B James Creek 12N 19E B North Canyon 11N 22E LM James Creek 12N 19E B Mott Canyon 11N 22E LM Sheridan Creek 12N 19E B Mott Canyon 11N 22E LM Creek 12N 20E B West Fork 12N 20E B Vest Fork 12N 20E B Mott Canyon 11N 22E S Red Canson River, East 12N 20E B Mott Canyon 11N 22E S Mott Canyon 11N 22E M Mott Fork 12N 20E B < | | | | | | |
|--|--------|----------------------------|--------------------|--|-------------------------------|---------|
| Reservoir R26E AMS AMS AMS Clear Creek 13N 19E Bosett Creek 13N 19E 13N 19E AMS James Creek 13N 19E AMS James Creek 13N 19E AMS James Creek 12N 19E AMS Carson River, East 12N 20E Sheridan Creek 12N 20E Creek 12N 20E Carson River, East 12N 20E Vest Fork 12N 20E Vest Fork 10N 23E Martin Slough R14N Spooner Lake R18E Martin Slough R13E Martin Slough R13E Martin Slough R13E Martin Slough R13E Seeman Pond | | Lahontan | T18N | WB, LMB, SB, BB, CC, | 1947 1950 | |
| Glear Creek 14N 19F Daggett Creek 14N 19F Desert Creek 13N 19F Edgewood Creek 13N 19F Edgewood Creek 13N 19F Genoa Creek 13N 19F Jobs Creek 12N 19F Mott Canyon 12N 19F North Canyon 12N 19F Sheridan Creek 12N 19F Red Canyon 14N 19E Creek 12N 19F Sheridan Creek 12N 20F Red Canyon 11N 22E Carson River, East 12N 20F Red Canyon 11N 22E Carson River, East 12N 20F Vest Fork 12N 20F Walker River, 12N 20F Wast Fork 10N 23E Wast Fork 10N 23E West Fork 10N 23E West Fork 10N 23E Martin Slough R13N Martin Slough R20E Martin Slough R20E Seeman Pond 113N | 4001 | Reservoir | R26E | WC, CR, WP, WI, SMB | 2012 | Ŧ |
| AMS AMS Clear Creek 13N 19F Desert Creek 13N 19F Desert Creek 13N 19F Edgewood Creek 13N 19F Edgewood Creek 13N 19F Genoa Creek 12N 19F James Creek 12N 19F Mott Canyon 14N 18 Creek 12N 19F Mott Canyon 11N 22F Sheridan Creek 12N 19F Creek 12N 19F Sheridan Creek 12N 19F Creek 12N 19F Creek 12N 19F Sheridan Creek 12N 19F Creek 12N 19F Creek 12N 19F Sheridan Creek 12N 19F T14N T13N Sheridan Creek 11N 25E Matrin Slough 11N 25E Matrin Slough 11N 25E Sheridan Creek 113N Sheridan Creek 11N 25E Matrin Slough 11N 25E Sheridan Creek 110N 25E Matrin Slough 11N 25E Sheridan Creek 110N 25E Matrin Slough 110N 25E Matrin Slough 110N 25E Matrin Slough 110N 25E Sheridan Creek 110N 25E Matrin Slough 11 | DOUG | | | | | |
| Clear Creek 14N 17F Daggett Creek 13N 19E Desert Creek 13N 19E Edgewood Creek 13N 19E James Creek 14N 19E Jobs Creek 12N 19E Mott Canyon 14N 18E Creek 12N 19E North Ganyon 14N 18E Creek 12N 19E North Canyon 12N 19E Rod Canyon 14N 18E Creek 12N 19E Red Canyon 11N 22E Creek 12N 26E Carson River, East 12N 20E Topaz Canal 10N 22E Weat Fork 10N 22E Weat Fork 10N 22E Martin Slough R18E Matrin Slough R13N Mitch Park Pond R13N Seeman Pond R20E Mitch Park Pond R20E Mitch Park Pond R20E Mitch Park R20 | STREA | | 4 4 M 1 4 OF | SPECIES | 2013 | Ī |
| Desert Creek 9N 24E Edgewood Creek 13N 19E Jobs Creek 13N 19E Jobs Creek 14N 19E Jobs Creek 12N 19E Mott Canyon 12N 19E Sheridan Creek 12N 19E North Canyon 12N 19E Sheridan Creek 12N 19E Sheridan Creek 12N 19E Creek 12N 19E Creek 11N 22E Creek 11N 22E Creek 12N 20E Creek 12N 20E Creek 12N 20E Creek 10N 22E Creek 10N 22E Creek 10N 22E Creek 10N 22E Valker River, East 12N 20E Vest Fork 10N 23E Walker River, 10N 23E 10N 23E West Fork 10N 23E Martin Slough R13E Martin Slough R13E Mitch Park Pond R12D Mitch Park Pond R20E Mitch Park Pond R20E Matrin Slough R20E Matrin Slough R20E Matrin Slough R20E Matrin Slough R20E Match Park Pond R20E | 1114 | Daggett Creek | 14N 19E 13N 19E | BK BK | | |
| Edgewood Creek 13N 13E Genoa Creek 13N 13F James Creek 14N 19F Jobs Creek 14N 19F Jobs Creek 12N 19F Mott Canyon 12N 19F Mott Canyon 12N 19F Mott Canyon 12N 19F Sheridan Creek 12N 19F Sheridan Creek 12N 19F Red Canyon 11N 22E Red Canyon 11N 22E Creek 12N 20E Red Canyon 11N 22E Carson River, East 12N 20E Carson River, East 12N 20E Carson River, East 12N 20E Vest Fork 12N 20E Walker River, 12N 20E Walker River, 12N 20E West Fork 10N 23E West Fork 10N 23E Martin Slough R13R Martin Slough R13N Seeman Pond R13N Seeman Pond R13N Seeman Pond R13N Topaz Lake R13N <th>1129</th> <th>Desert Creek</th> <th>9N 24E</th> <th>BK, BN, RB, TT</th> <th></th> <th></th> | 1129 | Desert Creek | 9N 24E | BK, BN, RB, TT | | |
| Genoa Creek 13N 19F Jobs Creek 14N 19F Jobs Creek 14N 19F Jobs Creek 12N 19F Mortt Canyon 12N 19F North Canyon 14N 18E North Canyon 14N 19F Sheridan Creek 12N 19F Red Canyon 11N 22E Creek 12N 19F Red Canyon 11N 22E Creek 12N 20F Creek 12N 20E Creek 12N 20E Carson River, East 12N 20E Carson River, East 12N 20E Kost Fork 12N 20E Walker River, 10N 22E Walker River, 10N 22E Wast Fork 10N 23E West Fork 10N 23E Martin Slough R13R Martin Slough R20E Mitch Park Pond R20E Mitch Park Pond R20E Martin Slough R20E Seeman Pond R20E Marent R20E Ma | 1139 | Edgewood Creek | 13N 18E | BK, RB | LAKES | AN |
| Jannes Creek 14N 13F Jobs Creek 12N 19E Morth Canyon 12N 19E Creek 12N 19E Sheridan Creek 12N 19E Sheridan Creek 12N 19E Sheridan Creek 12N 19E Creek 11N 22E Creek 11N 22E Creek 11N 22E Creek 12N 20E Creek 12N 20E Creek 12N 20E Creek 12N 20E Carson River, East 12N 20E Carson River, East 12N 20E Valker River, 10N 22E Voat Fork 10N 23E Martin Slough R13E Martin Slough R13E Mitch Park Pond R13E Seeman Pond R13E Seeman Pond R13E Seeman Pond R20E Mitch Park Pond R20E Mitch Park Pond R20E Martin Slough R20E Mattin Slough R20E | 1161 | Genoa Creek | 13N 19E | Æ | 3015 | |
| Motion of carryon Land Motion Morth Canyon 12N 13E Sheridan Creek 12N 13E Sheridan Creek 12N 13E Sheridan Creek 11N 22E Carson River 11N 22E Carson River, East 12N 20E Carson River, East 12N 20E Carson River, East 12N 20E Fork 12N 20E Fork 12N 20E Mattin Slough 714N Spooner Lake 714N Martin Slough 713N Mitch Park Pond 712N Mitch Park Pond 713N Seeman Pond 713N Seeman Pond 713N Matrin Slough 713N Match Park Pond 713N Seeman Pond 713N Match Park Pond 713N Match Park Pond 713N Seeman Pond 713N Mason 70B Match Park Pond 713N Seeman Pond 713N Mason 713N Match Parke 713N Seeman Pond 713N Mason 713N Match Parke 714N Match Parke 713N | 1207 | James Creek | 12N 19E | Xa a | 30.24 | |
| North Caryon 14N 18E Sheridan Creek 12N 19E Red Canyon 11N 22E Red Canyon 11N 22E Cresk 12N 19E Carson River, East 12N 20E Carson River, I 12N 20E Carson River, East 12N 20E Carson River, I 12N 20E West Fork 12N 20E West Fork 12N 20E West Fork 12N 20E West Fork 10N 22E Martin Slough R13R Spooner Lake R13R Martin Slough R13R Mitch Park Pond R13C Seeman Pond R13N Seeman Pond R13N Topaz Lake T14N MMS Seeman Pond Match Park Pond R20E Mitch Park Pond R20E Mitch Park Pond R20E Mitch Park Pond R20E MMS Topaz Lake R20E MMS MMS R20E MMS Topaz Lake R20E MMS AMS R20E | 1267 | Mott Canyon | 12N 19E | ž | 3079 | Ē |
| Sheridan Creek 12N 19E Red Canyon 11N 22E Creek 11N 22E Carson River, East 12N 20E Topaz Canal 10N 22E Walker River, 10N 23E Walker River, 10N 23E Walker River, 10N 23E Martin Slough R13R Martin Slough R13N Martin Slough R20E Mitch Park Pond R20E Mitch Park Pond R20E Seeman Pond R20E Topaz Lake R20E Topaz Lake R20E Mast T00AZ Martin Slough R20E Martin Slough R20E Martin Slough R20E Mast R20E <th>1275</th> <th>North Canyon Creek</th> <th>14N 18E</th> <th>BK, RB</th> <th>3146</th> <th>5 </th> | 1275 | North Canyon Creek | 14N 18E | BK, RB | 3146 | 5 |
| Red Canyon 11N 22E Creek 14N 19E Carson River, East 12N 20E Mest Fork 12N 20E Vwest Fork 10N 23E Vwest Fork 10N 23E Vwest Fork 10N 23E Mest Fork 114N Martin Slough 713N Martin Slough 713N Mest Park Pond 713N Seeman Pond 713N Seeman Pond 713N Topaz Lake 710N Mest Fork 710N Mest Fork 713N | 1348 | Sheridan Creek | 12N 19E | BK | | |
| Carson River, East 14N 19E Carson River, East 12N 20E Carson River, 12N 20E 12N 20E Carson River, 12N 20E Udest Fork Topaz Canal 10N 22E Walker River, 10N 23E 10N 23E Walker River, 10N 23E 10N 23E Martin Slough 714N Spooner Lake 713N Martin Slough 713N Seeman Pond 713N Seeman Pond 713N Seeman Pond 713N Seeman Pond 713N Topaz Lake 713N Martin Slough 713N Martin Slough 713N Seeman Pond 713N Seeman Pond 713N Martin Slough 713N AMS 74M | 1483 | Red Canyon Creek | 11N 22E | BK | 3179 | |
| Carson River, East Carson River, East Carson River, East Carson River, 12N 20E 14N 19E Carson River, East Carson River, 12N 20E 12N 20E Topaz Canal 10N 22E West Fork 10N 23E West Fork 10N 23E Martin Slough 714N Martin Slough 713N Martin Slough 713N Seeman Pond 713N Mitch Park Pond 713N Seeman Pond 713N Martin Slough 713N Martin Slough 713N Mitch Park Pond 713N Mitch Park Pond 713N Martin Slough 713N Mitch Park Pond 713N | | | | LMB, SMB, BB_CC | 3245 | |
| Carson River, East Fork 12N 20E Carson River, West Fork 12N 20E Topaz Canal 10N 22E Walker River, West Fork 10N 23E Marker River, West Fork 10N 23E SanD RESERVOIRS 114N Rate Tahoe 714N Spooner Lake 713N Martin Slough 713N Martin Slough 713N Seeman Pond 713N Seeman Pond 713N Seeman Pond 713N Topaz Lake 714N Martin Slough 713N AMS 74N 28E | 2002 | Carson River | | WC, YP, YP, GS, BN, RB, WP | 3299 | |
| Carson River, West Fork 12N 20E Topaz Canal 10N 22E Walker River, West Fork 10N 23E Lake Tahoe T14N Spooner Lake T14N Martin Slough T13N Mitch Park Pond T13N Seeman Pond T13N Seeman Pond T13N Topaz Lake T13N Martin Slough T13N Mitch Park Pond T13N Seeman Pond T13N Seeman Pond T13N Mitch Park Pond R20E Mitch Park Pond R20E Mitch Park Pond R20E Moaz Lake T10N MMS AMS | 2006 | Carson River, East Fork | 20E | BN, RB, W | 3379 | |
| Topaz Canal 10N 22E Walker River, West Fork 10N 23E Wast Fork 10N 23E Martin Stork 114N Lake Tahoe 114N Spooner Lake 113N Martin Stough 113N Martin Stough 113N Mitch Park Pond 113N Seeman Pond 113N Seeman Pond 113N Topaz Lake 113N Martin Stough 713N AMS 700A | 2007 | Carson River, West Fork | 12N 20E | LMB, BB, BN, RB, W | 3412 | |
| Walker River, West Fork ION 23E S AND RESERVOIRS 114N S AND RESERVOIRS 134N B Andrin Slough 714N Spooner Lake 713N Martin Slough 713N Martin Slough 713N Martin Slough 713N Seeman Pond 713N Seeman Pond 713N Seeman Pond 713N Topaz Lake 710N MMS AMS | 2018 | Topaz Canal | 10N 22E | SMB, BN, RB, W | LYON COL | õ |
| S AND RESERVOIRS Lake Tahoe T14N Lake Tahoe R18E Spooner Lake T13N Martin Slough T2N Mitch Park Pond T13N Mitch Park Pond T13N Seeman Pond T13N Topaz Lake T10N MMS T0AZOE AMS AMS | 2025 | Walker River, West Fork | 10N 23E | LMB, SMB, CC, BN, RB, W | STREAN 1005 | AS A |
| Lake Tahoe T14N Lake Tahoe R18E Spooner Lake T14N Spooner Lake T13N Martin Slough R20E Mitch Park Pond T13N Seeman Pond R20E Topaz Lake T13N Topaz Lake R20E AMS AMS | I AKES | AND RESERVOIR | 5 | SPECIES | 1129 | |
| Lake Tahoe 114N Spooner Lake R18E Martin Slough T13N Mitch Park Pond T12N Mitch Park Pond R12C Seeman Pond R13N Seeman Pond R13N Topaz Lake T10N Topaz Lake R20E MMS AMS | ì | | | LMB, BB, | 1404 | |
| Spooner Lake T14N Martin Slough T13N Mitch Park Pond T12N Mitch Park Pond T12N Seeman Pond T13N Seeman Pond T13N Topaz Lake T10N BOLDT COUNTY AMS AMS AND | 4012 | Lake Tahoe | I 14N R18E | RS, BN, MI, RB, W, LCT, BK | | |
| Martin Slough T13N Martin Slough R20E Mitch Park Pond R20E Seeman Pond R20E Seeman Pond R20E Topaz Lake T10N Topaz Lake R22E AMS AM2 | 3231 | Spooner Lake | | BK, BN, RB, TT, LCT | | |
| Mitch Park Pond T12N R20E T13N Seeman Pond R20E Foraz Lake R20E Topaz Lake R20E MS AMS | 3403 | Martin Slough | T13N R20E | CC, RB | Species | ie. |
| Seeman Pond T13N R20E T10N Topaz Lake T10N BOLDT COUNTY AMS AMS A1der Creek | 3408 | Mitch Park Pond | T12N R20E | LMB, CC, BG, BN, RB | BB | |
| Topaz Lake T10N R22E BOLDT COUNTY AMS AMS A4N 28E | 3416 | Seeman Pond | T13N R20E | LMB, CC, BG, RB | B B K | |
| BOLDT COUNTY AMS Alder Creek 44N 28E | 4007 | Topaz Lake | T10N R22E | LMB, SMB, BB, BN, RB, BC, TT, LCT | BN CCCC SS CCC SS | |
| AMS Alder Creek 44N 28E | HUMB | OLDT COUNTY | | | LCT | |
| Alder Creek 44IN 28E | STREAI | | 1 4 N 1 20 F | SPECIES | MT | |
| Andorno Creek 41N 38F | 1006 | Alder Litek | 44IN 20E | BK, KB | יי איי איי | |

| PERSH | STREA | 1070 | 1100 | 1105 | 1169 | 1194 | 1325 | 1380 | 1388 |
|--------------------|------------|-----------|--------------------|--------|----------|----------------|------|------|------|
| 47N 39E BK, BN, RB | RB | LMB, SMB, | BB, CC, WC, CR, | BG, WP | WB, LMB, | | | , MI | |
| 47N 39E | 45N 32E | | 35N 36E | | | JENI JEE | | | |
| Quinn River | Bilk Creek | | Humboldt River | | | Lumboldt Divor | | | |
| 947 | 950 | | 012 | | | 212 | CTO | | |

SPECIES

BK, RB

33N 38E 29N 34E 30N 34E

Clear Creek Cottonwood

PERSHING COUNTY

STREAMS

Ж BN Ж BK, RB

BK, RB BK, RB

34N 24E

Coyote Creek Granite Creek Indian Creek Rocky Creek

Creek

BK, RB BK, RB, LCT

31N 40E

Hoffman Canyon Creek

1946

RB

31N 34E 30N 34E

34N 38E 29N 34E 29N 33E

Sonoma Creek

Star Creek

Buena Vista

1929

Creek

| | | | M |
|---------|----------------------|------|-------------|
| | | | |
| LAKES | LAKES AND RESERVOIRS | S | SPECIES |
| 3015 | Bilk Creek | T43N | LMB, BG, |
| CTOC | Reservoir | R32E | RB, TT |
| 1000 | Diric Lake | T43N | BK, RB, BC, |
| 1700 | DIUE LAKES | R28E | ТТ |
| 02.06 | Just cases | T45N | LMB, CR, |
| 1100 | | R26E | YP, BG, RS |
| 2116 | Knott Creek | T43N | BN, RB, BC, |
| 0 T + O | Reservoir | R28E | ТТ |
| 0210 | Onion Valley | T44N | |
| 4/TC | Reservoir | R28E | KB, BC, I I |
| 2745 | Thad and and | T44N | LMB, BN, |
| 2243 | | R34E | RB |
| | Chimnev | T41N | LMB, CC, |
| 3299 | Reservoir | R43E | CR, YP, TT, |
| | | | WP, WI, TM |
| 3370 | Dirrolo Dond | T47N | AN DB |
| 1100 | | R41E | טא, אט |
| 2412 | James Kinney | T36N | LMB, CC, |
| 2412 | Pond | R38E | BG, RB |
| | NEI III. | | |
| | LYUN COUNT 7 | | |
| STRFAMS | 20 | | |

| žΞ | N COUNTY EAMS | | SPECIES |
|----|-----------------------|---------|-------------------|
| | American Flat Wash | 16N 21E | RB |
| - | Desert Creek | 8N 24E | BK, BN, RB, TT |
| - | Sweetwater Creek | 7N 25E | BK, BN, RB, W |
| | | | |

| S | |
|----------|--|
| <u>ē</u> | |
| iat | |
| Š | |
| ā | |
| ₹ | |
| es | |
| eci | |

| ü | |
|--------------|--|
| Ĕ | |
| <u>, Yia</u> | |
| ē | |
| qq | |
| ₹ | |
| es | |
| Ω. | |

| | 1 |
|------------|---|
| | C |
| S | |
| Б | |
| ਜ਼ੂ | |
| ÷, | |
| ē | |
| d b | |
| ₹ | |
| es | |
| . <u>.</u> | |
| | |

..... Rainbow TroutRedear SunfishSpotted Bass .Smallmouth Bass Sacramento PerchTiger TroutTiger Musky

| s Abbreviations | |
|------------------|-------|
| Bullhead Catfish | RB. |
| Bowcutt Trout | RS |
| Bluegill Sunfish | SB. |
| Brook Trout | SME |
| Brown Trout | SP |
| Channel Catfish | F |
| Crappie Crappie | Σ̈́ |
| Green Sunfish | ≷ |
| Kokanee Salmon | WB |
| | |

m

| 3232 3410 3259 3262 3266 3376 | WE, LWB, SRB, SB, CC, WC, CR, YP, WP, WI BN, RB BN, RB BN, RB WC, CR, VP, WP, WP, WI | 28N 32E 131N 131N 133N 133N 1338 | <u> </u> | 2013 Humboldt River 2013 (below RPR) (below RPR) 3 1006 Spaulding Pond 4006 Rye Patch |
|--|---|---|-------------------------------|---|
| | SPECIES | S | AND RESERVOIR | |
| 3410 | | | | |
| 3232 | SMB, SB, CC, WC, CR, YP, WP, WI | 28N 32E | Humboldt River (below RPR) | |
| | WB, LMB, | | | |
| 3383 | CR, YP, WP, WI | | | |
| 3003 | SMB, SB, CC, WC, | 33N 35E | Humboldt River | |
| 4005 | WB, LMB, | | | |
| | | | | |

LMB, CC, BG, GS, BN, RB, BC LMB, CC, BN, RB, BC SMB, BN, RB, BC, GS WB, LMB, BB, CC, CR, SP KS, BN, MT, RB, W, LCT, SMB, SB, CC, GS, BN, RB, SP LMB, SB, BB, GS, BN, RB, TT LMB, BG, PS, RB BK, BN, RB BK, RB, LCT LCT, SP RB, LCT LMB, BB, RB, SP BB, RB BK, CT Ж T23N R22E T15N R18E T19N R19E T38N R19E T16N R19E T18N R18E T19N R19E T17N R19E T19N R20E T19N R20E T34N R22E T19N R19E T16N R19E T16N R18E T19N **R18E** Wilson Common Marilyn's Pond Sparks Marina **Paradise Pond** Washoe Lake Idlewild Pond Marlette Lake Pyramid Lake Rancho San Rafael Pond Squaw Valley Wall Canyon Hunter Lake Virginia Lake Lake Tahoe Verdi Pond Reservoir Reservoir Pond ~ 4005 4012 3158 3183 3127 3129 3395



......WhitefishWhite Bass

МВ.

ž ₹

Largemouth Bass

:

..Mackinaw TroutPumpkinseed

> BK, RB LCT

Alder Creek 44N 28E Andorno Creek 41N 38E

1006 1003

...Lahontan Cutthroat Trout

Υ W.

..... White Catfish Walleye Yellow PerchWiper

GENERAL STATEWIDE REGULATIONS

Fishing regulations are effective Jan. 1, 2022 - Dec. 31, 2022. All Regulations are applicable to CR 21-15.

LICENSE REQUIREMENTS

Any resident 12 years of age or older who fishes in Nevada is required to have a fishing license. Nonresident anglers under 12 years of age are not required to have a license, but the number of fish taken must not exceed 50 percent of the limit. For example, if the limit is five fish, these young anglers may take only two fish. These license requirements are for all Nevada waters except for some "interstate waters" (Lake Tahoe, Topaz Lake, Lake Mead, Lake Mohave, Colorado River). (Refer to NRS 502.010)

LIMITS


"Limit" means the maximum number of game fish that may be lawfully taken and reduced to possession by a person. The "Limit" includes fish caught in Nevada which have been processed or preserved and are stored at any location. Fish that are caught and immediately released back to the water alive are not considered to be reduced to possession or part of the limit. Limits for individual counties are specified under each Region's General Regulations. Limits for waters, which have special limits or restrictions, are listed under each Region's Special Regulations. (Refer to CR 20-01 Amendment #1)

POSSESSION LIMIT VS. DAILY LIMIT

In this state, there is no distinction between a "daily" limit and a "possession" limit. There is simply a "limit." An angler may not have more than one limit in possession. For example, if an angler fishes one body of water where the limit is four trout and takes his limit, he may not then move to a body of water where the limit is two trout and keep any more fish.

SIZE LIMIT

Unless otherwise noted under Region General Regulations or Region Special Regulations, there is no size limit. Where size limits do apply, this shall mean the total length of the fish including the head and tail, measured as illustrated in the diagram. (Refer to NAC 503.500)



SEASONS AND HOURS


Unless otherwise noted under Region Special Regulations, the season is open year around and fishing hours are any time of the day or night. Where specified, "open season" includes the first and last day designated. (Refer to NRS 501.065)

"FISHES," "FISHING," "FISHED" AND "TO FISH" DEFINED

The words "to fish" and their derivatives, "fishes," "fishing" and "fished," mean catching, taking, capturing, killing, injuring or crippling of a fish and every attempt to do so. (Refer to NRS 501.030)

FILLETING FISH

Where size limits apply, fish may be filleted before transport if the remainder of the carcass of each fish filleted is kept in one piece so size and possession limits can be immediately determined. It is unlawful for any person to cause through carelessness, neglect or otherwise any edible portion of any game fish to go to waste needlessly. In the case of game fish, the fillet meat from the operculum (gill plate) to the caudal fin (tail fin). (NAC 503.586)



METHODS OF FISHING

Fish may be taken only with hook and line attached to rod or reel and closely attended in the manner known as angling. No more than three baited hooks, nor more than three fly hooks, or two lures or plugs irrespective of the number of hooks or attractor blades attached thereto, may be attached to the line. Some waters have further restrictions. No more than two lines may be used (Except as noted under "Spearfishing /Bowfishing" and "Unprotected Fish"). (Refer to NRS 503.290)

SPEARFISHING/ BOWFISHING

Persons may spearfish for unprotected fish in all Nevada waters except Lake Tahoe and Topaz Lake. Persons may spearfish for striped bass in Lake Mead and Lake Mohave from Cottonwood Cove to the cable below Hoover Dam. Spearfishing for striped bass is prohibited in that portion of Lake Mohave from Cottonwood Cove to Davis Dam and from Davis Dam down river to the Nevada state line. In Lakes Mead and Mohave and the Colorado River system, spearfishing is prohibited within 1/2 mile of any dock or swimming area. When spearfishing, a person must display, within 100 feet, an appropriate diver's flag. A mechanical spearing device may be used only under the surface of the water, and the spear must be attached to the device by a lanyard. Fishing license regulations apply to persons taking fish by means of spear or bow and arrow. (Refer to NAC 503.590-592) Only unprotected fish may be taken with a bow and arrow except where prohibited (Refer to NAC 503.580) Please contact the county you'll be fishing in prior to assure you are in compliance with county regulations.

GENERAL STATEWIDE BAIT USE

Any person possessing a fishing license or permit, or otherwise exempted from such licenses, may capture, transport and use live baitfish, aquatic bait, or commercially prepared and preserved baitfish for fishing or personal consumption where specified by Region.

Live baitfish means live, unprotected species of freshwater fish.

Aquatic bait means live, unprotected amphibians (such as salamanders, waterdogs, and frogs), crustaceans (such as crayfish), mollusks (such as clams and snails), insects (such as grasshoppers), or worms (such as natural earthworms or purchased nightcrawlers or redworms).

The use of any **game fish** (see page 32) or **protected species** (see page 34) as bait and parts thereof is prohibited, except preserved salmon eggs.

Commercially Prepared and Preserved bait means dead dried, frozen, or liquid (such as in

GENERAL STATEWIDE REGULATIONS | 33

mineral oil, isopropyl alcohol, or ethyl alcohol), dry (such as in salt or borax), or other proprietary preserved or cured fish or their parts or aquatic bait.

Any bait obtained from a licensed dealer of live bait fish must be accompanied by a current dated receipt by that dealer. See page 36 for regulations for bait fishing by region.

CHUMMING

"Chumming" means placing fish, parts of fish or other material upon which fish feed, in the water for the purpose of attracting fish to a particular area so that they may be taken. Chumming is prohibited in Lake Tahoe, Topaz Lake, Spooner Lake and the entire Ruby Lake National Wildlife Refuge. (Refer to NRS 501.013)

UNPROTECTED FISH

Unprotected fish are all species not classified as game or protected (game fish are listed on page 38). Unprotected fish may be taken by bow and arrow, hook and line, dipnet, cast net, minnow seine or minnow trap, and, except where prohibited, by spear. In the Colorado River and Lakes Mead and Mohave, the taking of fish by bow and arrow is prohibited within 1/2 mile of any dock or swimming area. Fishing license regulations apply to persons taking unprotected fish by means of hook and line, bow and arrow or spear.

ICE FISHING

For the purposes of ice fishing, holes cut through the ice must not exceed 10 inches in diameter. (Refer to NAC 503.583)

ARTIFICIAL LURES

"Artificial Lures" means any device with a hook or hooks attached which is made partly or entirely of rubber, wood, metal, glass, plastic or feathers. (Please note: PowerBait® or similar products are not considered artificial lures.) (Refer to NAC 503.500)

ARTIFICIAL LURES WITH SINGLE BARBLESS HOOKS

A "single barbless hook" means a fish hook having one point, manufactured without barbs or on which the barbs have been bent completely closed or filed off. Double or treble hooks having a common shank are not a single barbless hook even when the barbs are closed or filed off. When single barbless hooks are required, only one single barbless hook may be attached to each hook eye or ring of the lure. (Refer to NAC 503.500)



NORTHERN PIKE

Northern pike are not classified as game fish; they are a prohibited species. Anglers wishing to keep northern pike to eat are required to kill them upon capture. There is no limit for northern pike, and anglers who wish to assist in the removal of northern pike from the waters of the state and who wish to dispose of them may do so without regard for Nevada's wanton waste laws. The importation, transportation or possession of live northern pike is prohibited (Refer to NAC 503.110).

GAME FISH TRANSPORTATION

Game fish taken under the authority of a fishing license or fishing permit may not be transported alive from the body of water where the game fish is taken. It is not illegal to keep game fish alive and in a live well, net or on a stringer while at the body of water from which they are caught. **Anglers must kill fish to be transported away from the body of water**. Under no circumstances can game fish be transported in

ARTIFICIAL LURE REGULATIONS BY LOCATION

Only artificial lures may be used in the following waters:

- 1. The Collection Ditch at Ruby Lake NWR in Elko County.
- 2. Dacey Reservoir on the Kirch WMA in Nye County.
- 3. Hinkson Slough on the Mason Valley WMA in Lyon County
- 4. Tonkin Springs Reservoir in Eureka County.

Only artificial lures with single barbless hooks may be used in these waters:

- Knott Creek Reservoir including inlet and outlet streams in Humboldt County.
- Hobart Reservoir (Washoe County), its tributaries and Franktown Creek downstream to Red House.
- Catnip Reservoir in Washoe County.
- South Fork of the Humboldt River (Elko County) from the access causeway for the Lucky Nugget subdivision upstream to Lee.
- East Walker River (Lyon County) from 1/4 mile above the confluence of the East Walker River and Sweetwater Creek downstream to 1/2 mile below the confluence of the East Walker River and Red Wash Creek.
- Marlette Lake including tributaries and outlet stream in Washoe County.
- Smith Creek Reservoir in Lander County.
- **Truckee River** (Washoe and Storey County) in that portion from the East Mustang Road bridge downstream to the Pyramid Lake Paiute Reservation boundary.

Please see pages 38-49 for more information on special regulations in the eastern, southern, and western regions.

SHOOTERS & HUNTERS: Help Prevent Wildfires.

The target shooting and hunting community prides itself on being safe and responsible with firearms in all situations—from using them outdoors to storing them safely at home. Sometimes, however, unusual conditions such as extremely dry environments require an extra level of awareness and safety on the part of shooters.

Wildfires have many possible causes. The National Shooting Sports Foundation, the trade association for the firearms and ammunition industry, reminds all shooters that during dry and hot weather conditions their use of certain ammunition and targets could accidentally ignite a wildfire. NSSF reminds all target shooters and hunters, as well as other outdoor enthusiasts, to consider the potential consequences of their activities in fireprone environments.



- Make it a point to know the regulations and rules related to shooting in areas experiencing dry and hot conditions, whether on public or private land or at shooting ranges. Many national forests, for example, do not allow recreational shooting when fire restrictions are in effect.
- Consider the type of ammunition and targets you are using. Minimize the risk of fires by not using steel-jacketed ammunition, ammunition with steel-core components, tracer rounds or exploding targets in fire-prone areas.
- Remember that equipment, such as cars and ATVs, can have extremely hot exhaust systems that could ignite dry vegetation, so park only in designated areas.
- Extinguish and dispose of smoking materials safely.
- Follow guidelines to extinguish campfires.
- Warn others of potential dangers and behaviors for starting wildfires.
- Report any wildfire you see to authorities.
- Spread this message to other target shooters, hunters and outdoor enthusiasts.



NSSF.ORG

GENERAL STATEWIDE REGULATIONS 35

a manner which would allow for their release alive at another body of water. The transport and release of live wildlife without a permit is illegal. (Refer to NAC 503.115)

BULLFROGS

There is no license requirement or limit on bullfrogs if they are taken by gig, spear, bow and arrow or by hand. However, **a license is required to take bullfrogs by hook and line.** Season is open year around anytime of the day or night in waters that are open to fishing or frogging. Bullfrogs are a non-indigenous species that may not be transported alive from the body of water where taken. (Refer to NAC 503.580 and 503.100)

CRAYFISH

A fishing license is not required to capture crayfish for personal consumption or use as bait. When used as bait, crayfish may only be used in the water where captured and other bait restrictions apply (see page 36). There is no limit on crayfish. A license is required to take crayfish by hook and line. A permit is required to take crayfish for commercial purposes at Lake Tahoe (crayfish may not be taken for commercial purposes from any other Nevada water.) (Refer to NAC 503.100 and 503.540)

COLDWATER GAME FISH

Coldwater game fish are: Bonneville cutthroat trout, Lahontan cutthroat trout, Snake River (Yellowstone) cutthroat trout, Kokanee salmon, brook trout, brown trout, bull trout, lake trout (Mackinaw), rainbow trout, redband trout, mountain whitefish and any hybrid thereof. (Refer to NAC 503.060)

WARMWATER GAME FISH

Warmwater game fish are: black bullhead, brown bullhead, channel catfish, white catfish, striped bass, white bass, black bass (largemouth, smallmouth, and spotted), black crappie, white crappie, tiger muskie, yellow perch, Sacramento perch, bluegill sunfish, pumpkinseed sunfish, green sunfish, redear sunfish, walleye and any hybrid thereof. (Refer to NAC 503.060)

PROTECTED FISH AND AMPHIBIANS

Protected fish and amphibians are those species listed in NAC 503.065, 503.075 and 503.067. There is no open season on fish or amphibians classified as protected.

NOTE: Artificial lure-only waters are listed on page 33. Fishing with Bait Fish table on page 36.

REGLAS DE LA PESCA

(Regulations in Spanish)

Una licencia o un permiso de corto plazo es requerido para cualquier persona que tiene 12 años o más cuando están pescando en la mayoría de las aguas de Nevada. Las excepciones son:

- Lake Tahoe y el Topaz Lake donde la edad mínima es 16 años; y
- El sistema del Río Colorado (Lake Mead, Lake Mohave, y el Río Colorado) donde la edad mínima es 12 años.

Por el sistema del Río Colorado, un "sello de uso especial" de Nevada o Arizona puede que sea requerido en ciertas circunstancias.

Para calificar para una licencia de caza o pesca de "residente" de Nevada, hay que:

- Ser un ciudadano de los Estados Unidos o tener derecho legal para permanecer en los Estados Unidos;
- Ha vivido continuamente en Nevada, excepto ausencias temporales, por un período de 6 meses antes de comprar una licencia de "residente" o permiso; y
- No haber aplicado para o comprado una licencia de "residente" para pesca, caza, en algun otro estado durante el período de 6 meses en lo que se ha vivido en Nevada.

Mientras pescando para la trucha en la mayoría de las aguas de Nevada, una persona debe haber comprador un sello de "trucha", firmado, y fijado a su licencia de pesca. Un sello de trucha no es requerido para una persona que tiene menos de 16 años en Lake Tahoe O Topaz Lake, una persona que tiene menos de 12 años en el sistema del Río Colorado, una persona que tiene menos de 12 años en otras aguas de Nevada, o una persona que pesca bajo la autoridad de un permiso a corto plazo.

Con pocas excepciones, una persona solo puede coger peces de "caza."

Con un anzuelo y sedal fijado a un carrete que está bien atendido por esa persona. Se puede usar un arpón para pescar para perca rayada en Lake Mead y partes particulares de Lake Mohave y el Río Colorado.

Es prohibido coger o intentar pesca de "caza" con una red, trampas, o sedales "puestos".

Es illegal pescar con una segunda combinación de anzuelos, sedales, y carretes, a menos que tenga un "sello de segundo sedal". El sello tiene que ser firmado y fijado a la licencia de pesca. Es prohibido para una persona pescar con más de dos combinaciones de anzuelo, sedal, y carrete. Para cada masa de agua en el estado, hay "limites" del número de peces que se puede coger y ser poseídos por un pescador.

Es prohibido usar partes de peces de caza para cebo.

Una vez que una persona haya cogido y tiene un limite de pescado, no se puede coger más pescado para completar su limite o el limite de otra persona.

Barcos

Hay que tener un aparato personal de flotacíon (PFD o chaleco salvavidas) del tamaño aproriado, aprobado por el Guardacostas de los Estados Unidos, para cada persona en el barco.

En barcos que midiendo 16 pies y más, tiene que haber un aparato de flotación además de los aparatos requeridos que todos llevan.

Un niño que tiene 13 años o menos tiene que llevar un chaleco salvavidas de tamaño aproriado cuando el barco está en curso, a menos que el niño está en un lugar completamente incluido en el barco.

Es illegal manejar un barco de motor o vela mientras esta bajo la influencia de alcohol o droga.

BAIT FISH



The use of bait fish, whether dead or alive or the parts thereof, other than preserved salmon eggs, is prohibited in all waters except those listed below.

EASTERN REGION

The capture, possession, or use of fish as bait, whether dead or alive or the parts thereof, including commercially prepared and preserved baitfish is prohibited other than preserved salmon eggs. Aquatic bait may be used only in the water from which it is taken. See page 33 for waters that require special lure regulations. (Refer to NAC 503.502 - NAC 503.507)

SOUTHERN REGION

In Lake Mead, Lake Mohave, and the Colorado River, only golden shiner, fathead minnow, threadfin shad, and goldfish may be lawfully purchased or may be personally taken from and used only in these waters. In addition, carp, gizzard shad, and mosquitofish may be used as bait, but only may be taken from and used in Lake Mead, Lake Mohave, and the Colorado River. Live bait fish in the Colorado River, Lake Mead, or Lake Mohave, may be taken for a person's own use with a dipnet, a cast net having a radius not exceeding four feet from horn to leadline, a seine not exceeding 10 feet in length and four feet in width, or a minnow trap not exceeding 12 inches in width, 12 inches in depth, and 24 inches in length. Commercially prepared and preserved baitfish or their parts may be used as bait. Aquatic bait may be used only in the water from which it is taken.

In all other waters of the Southern Region, the capture, possession, or use of baitfish, whether dead or alive or the parts thereof, other than preserved salmon eggs, and commercially prepared and preserved baitfish is prohibited. Aquatic bait may be used only in the water from which it is taken. See page 33 for waters that require special lure regulations. (Refer to NAC 503.502 - NAC 503.507)

SOUTHERN REGION BAIT REGULATIONS

| SPECIFIC WATERS WHERE BAIT FISH MAY BE USED | * SPECIES APPROVED FOR USE AS LIVE BAIT TAKEN ONLY | * SPECIES APPROVED FOR USE AS LIVE BAIT TAKEN OR PURCHASED |
|--|--|---|
| Lake Mead, Lake Mohave and the Colorado River located in Clark County | Mosquitofish, Carp, Gizzard Shad | Fathead Minnow, Golden Shiner, Threadfin Shad, Goldfish |
| All other waters | Capture, possession or use of baitfish whether alive or dead is prohibited | |

WESTERN REGION

In the waters of the Carson River Basin; Humboldt River Basin from Stall Diversion Dam downstream including in Rye Patch Reservoir, the Pitt Taylor Reservoir, and Chimney Reservoir; the Nevada portion of Lake Tahoe; the Truckee River except from the E. Mustang Road Bridge downstream to the Pyramid Lake Paiute Reservation boundary; and the Walker River from the railroad bridge near Wabuska downstream to and including Walker Lake, live bait fish and aquatic bait may be used only in the river basin from which it is taken. Commercially prepared and preserved baitfish or their parts may be used as bait in these waters. In all other waters of the Western Region, the capture, possession, or use of baitfish, whether dead or alive or the parts thereof, other than preserved salmon eggs, and commercially prepared and preserved baitfish is prohibited. Aquatic bait may be used only in the water from which it is taken. See page 33 for waters that require special lure regulations. (Refer to NAC 503.502 - NAC 503.507)

WESTERN REGION BAIT REGULATIONS

| WHERE LIVE BAIT FISH MAY BE USED | BAIT REGULATIONS |
|---|---|
| Carson River Basin | |
| Humboldt River Basin, in the Humboldt River from Stall Diversion Dam (near Golconda, Humboldt County) downstream, including in Rye Patch Reservoir, the Pitt-Taylor and Chimney reservoirs. All waters of the Lovelock Valley and the Little Humboldt River downstream of Chimney Reservoir. | Live bait fish and aquatic bait may be used only in the river basin t |
| The Lake Tahoe Basin located in Carson City and Douglas and Washoe Counties. | which it is taken. Commercially prepared and preserved baitfish or their parts may be used as bait. |
| The Truckee River Basin, except in the Truckee River from the E Mustang Road bridge (I-80 Exit 23) downstream to the Pyramid Lake Paiute Reservation boundary. | |
| Walker River, from the railroad bridge near Wabuska downstream to and including Walker Lake, excluding waters on the Walker River Paiute Tribe Reservation. | |

FISHING IN NEVADA

This section contains information on accessible fishing sites in wildlife management areas, lakes, ponds, streams, etc. that have Americans with Disabilities Act (ADA) ramps or entrances for people to fish and clean fish from. All of these locations are noted on the Fishable Waters Maps included in this publication. If you have a suggestion of new access locations please email bkenna@ndow.org or call one of our regional offices listed on page 3.

EASTERN NEVADA

Cave Lake - ADA pier and disabled parking.

SOUTHERN NEVADA

Eagle Valley Reservoir – Accessible fishing pier and boat ramp.

Floyd Lamb Park Ponds – Paved and hard dirt paths around ponds provide access.

Lake Mead – Access varies with lake level. Contact National Park Service at 702-293-8990. Lake Mohave – On the Nevada side of Lake Mohave, Cottonwood Cove has ADA accessible boat docks, fish cleaning stations, restrooms, marina, and restaurant. On the Arizona side of Lake Mohave, both Willow Beach and Katherine's Landing have the same amenities as Cottonwood Cove and ADA accessible fishing piers.

Lorenzi Park Pond – Accessible fishing around the pond via a paved path.

Sunset Park Pond – Accessible fishing around the pond via a paved path.

Veteran's Memorial Park Pond – Accessible fishing around the pond via a paved path.

WESTERN NEVADA

Baily Fishing Pond - One fishing pier.

Liberty Pond - One wooden fishing dock with two wheelchair accessible fishing locations, concrete path around pond.

Marilyn's Pond - One fishing pier.

Mason Valley WMA: One ADA accessible boat ramp at North Pond. The front dike at Hinkson Slough, Bass Pond and North Pond can be accessed quite easily by the ADA. There are four ADA accessible bathrooms: one at Hinkson Slough, one at the Sandridge Campground, one at the Shoveler Parking Area and one by the boat ramp and campground for North Pond.

Mitch Park Pond (Gardnerville, NV) – One concrete fishing platform.

Paradise Pond – Two concrete fishing platforms on the east side of the north pond.

Sparks Marina – One fishing pier at the southwest end of the lake.

Verdi Pond at Crystal Peak Park – Three accessible ramps and piers.

Virginia Lake - One fishing pier on the east side.



Western Range Camps, LLC • 1145 So. Blackhawk Blvd, Mt Pleasant, Utah 435-462-5300 • www.westernrangecamp.com

EASTERN REGION REGULATIONS

The **Eastern Region** includes the four counties of northeastern Nevada: Elko, Eureka, Lander and White Pine. Popular fishing waters include Wildhorse, Wilson, Willow Creek, Jakes Creek, Illipah and South Fork reservoirs, Groves Lake, Bassett Lake, Cave Lake, Ruby Lake, other high mountain lakes and several streams located throughout the area. **The Eastern Region NDOW Office** is located at 60 Youth Center Road, Elko, NV 89801, (775) 777-2300.

Important Note: Within the Eastern Region the general fishing seasons, hours, limits, and regulations apply to all waters EXCEPT those listed under **"Eastern Region Special Regulations"**. If the water in which you intend to fish is not listed under the Eastern Region's Special Regulations, then the General Regulations shall apply.

All game fish must be dead before being transported away from the body of water where caught.

STREAMS AND RIVERS

Elko County: The limit is 10 trout, 10 mountain whitefish, and 15 warmwater game fish of which not more than 10 may be black bass. No limit on northern pike or yellow perch (unlimited possession). No bull trout are allowed in possession.

Eureka, Lander and White Pine Counties: The limit is 10 trout and 15 warmwater game fish of which not more than 10 may be black bass. No limit on northern pike or yellow perch (un-limited possession).

LAKES AND RESERVOIRS

Elko, Eureka, Lander and White Pine Counties: The limit is 5 trout, and 15 warmwater game fish of which not more than 10 may be black bass. No limit on northern pike or yellow perch (unlimited possession).

ARTIFICIAL LURE WATERS

See page 33.

BAIT REGULATIONS

While fishing in this region, the capture, possession, or use of fish as bait, whether dead or alive or the parts thereof, including commercially prepared and preserved baitfish is prohibited other than preserved salmon eggs. Aquatic bait may be used only in the water from which it is taken. See page 36 for more regulations on the use of bait fish.

HEALTH ADVISORY

The Nevada Division of Public and Behavioral Health has issued health advisories that recommend limited consumption of fish species due to elevated mercury levels in their flesh.


In the Eastern Region, there is a "no consumption" advisory for largemouth bass and northern pike in Comins Lake. For more information visit *ndow.org*.

ATTENTION TROUT ANGLERS -IDENTIFY YOUR CATCH IN THE JARBIDGE

When fishing in the Jarbidge River drainage area it is essential to be able to differentiate between rainbow trout and the threatened bull trout. The most common trout you will find is rainbow trout.

The possession of bull trout is prohibited! All captured bull trout must be immediately released unharmed. Knowing how to identify your catch is important.

Bull trout have light colored spots scattered over a dark (olive-green color) background. The fins have no black spotting. Rainbow trout have a light colored background with a pink to red colored stripe across the side of the body. In addition, there is black spotting over the body, tail fin and dorsal fin.



EASTERN REGION

EASTERN REGION

Open year around, any hour of the day or night.


Except as noted under "Special Regulations,"

REGULATIONS

GENERAL

LIMITS

the limits are as follows:





All Regulations are applicable to CR 21-15.

EASTERN REGION SPECIAL REGULATIONS

| AREA | SEASON AND HOURS OF OPERATION | LIMIT |
|--|---|---|
| ELKO COUNTY | | |
| Angel Lake and inlet and outer streams | Year round; any hour of the day or night | 5 trout |
| Bruneau River and tributary streams | Year round; any hour of the day or night | 10 trout and 10 mountain whitefish |
| Dry Creek Reservoir | Year round; any hour of the day or night | 5 trout and 15 warmwater game fish of which no more than 10 may be black bass. |
| Jarbidge River, West Fork and East Fork and | Year round; any hour of the day or night | 5 trout and 10 mountain whitefish, except the possession of bull trout is prohibited. |
| its tributary streams | Special Regulations: All captured bull trout must be released immediately. Please report the capture of bull trou NDOW Eastern Region Office. | |
| Marys River and tributary streams | Year round; any hour of the day or night | 5 trout |
| Ruby Mountains and East Humboldt Range High Lakes (except for Angel Lake) | Year round; any hour of the day or night | 10 trout |
| | Year round in all areas except as posted. Refuge is open 2 hours before sunrise to 2 hours after sunset. | From Jan 1 - June 14: limit is 3 trout and 5 black bass*. From June 15 - Dec 31: limit is 3 trout and 10 black bass*. *Minimum size for black bass is 10 inches total length. |
| Ruby Lake National Wildlife Refuge | Special Regulations: The areas of the Collection Ditch that are open to fishing may be fished with artificial lures o Chumming is prohibited. It is unlawful to clean or fillet fish within the boundaries of the Ruby Lake National Wildl Refuge. The possession or use of live or dead bait fish (including crayfish and amphibians) is prohibited anywhere the refuge. *For boating regulations contact the Refuge Manager. *The Gallagher Hatchery rearing, brood and spr ponds, and Cave Creek on the west side of the County Road are closed to fishing. See page 50 for boating regulations | |
| South Fork Reservoir and the South Fork of the Humboldt River from the Lucky Nugget Subdivision causeway downstream to its confluence with the Humboldt River | Year round; any hour of the day or night. Exception: March 1 - June 30, catch and release fishing only for black bass. | 5 trout, 1 black bass, 1 white bass hybrid (wiper) and 5 channel catfish. *Minimum size for black bass and white bass hybrids is 15 inches total length. |

For Reese River regulations please see the Southern Region regulations for Nye County on page 43.

The most up-to-date regulations online.

🕀 😂 🖒 🥰 🕲







PRIVATE POND STOCKING

Take your residential pond to the next level!

Health certified fish delivered directly to your pond
 Wide selection of sport fish available

www.SunfishFishFarms.com

801.376.3571

Beaver, UT

EASTERN REGION SPECIAL REGULATIONS (CONTINUED)

| AREA | SEASON AND HOURS OF OPERATION | LIMIT |
|--|--|---|
| ELKO COUNTY (CONTINUED) | | |
| South Fork of the Humboldt River from | Year round; any hour of the day or night | 1 trout |
| the Lucky Nugget Subdivision causeway upstream to Lee | Special Regulations: Only artificial lures | with single barbless hooks may be used. |
| Wildhorse Reservoir and all inlet and outlet streams including Penrod Creek up to the bridge below the Gold Creek Ranger Station | Year round; any hour of the day or night. Exception: March 1 - June 30, catch and release fishing only for black bass. | 5 trout, 1 black bass, 1 white bass hybrid (wiper) and 5 channel catfish. Minimum size for black bass and white bass hybrids is 15 inches total length. No limit on yellow perch (unlimited possession). |
| Willow Creek Reservoir | Year round; any hour of the day or night | 5 trout and 15 warmwater game fish of which no more than 10 may be black bass and 5 may be channel catfish. Minimum size for black bass is 10 inches total length. |
| Wilson Sink Reservoir and its outlet and inlet stream up to State Route 11 | Year round; any hour of the day or night | 5 trout and 10 mountain whitefish and 10 black bass. Minimum size for black bass is 10 inches total length. |

ELKO COUNTY CLOSED WATERS: In Ruby Valley, fishing is prohibited in Gallagher Hatchery rearing, brood and spring ponds; in Cave Creek west of the county road; and on Franklin Lake Wildlife Management Area.

| EUREKA COUNTY | | |
|--------------------------|--|---------|
| T 1: C : D : | Year round; any hour of the day or night | 5 trout |
| Tonkin Springs Reservoir | Special Regulations: Artificial lures only. Stream above reservoir is closed to fishing. | |

EUREKA COUNTY CLOSED WATERS: Tonkin Springs Creek (Denay Creek) from origin to its confluence with Tonkin Springs Reservoir.

| LANDER COUNTY | | |
|--|---|---|
| | Year round; any hour of the day or night | 5 trout |
| Groves Lake, Kingston Creek, and Big Creek | Special Regulations: Only boats without motors and boats with electric motors are permitted. | |
| | April 1 - Nov. 15, any hour of the day or night. | 1 trout |
| Smith Creek Reservoir | Special Regulations: Only artificial lures with single barbless hooks may be used. Please respect "No Trespassing" signs as posted (from the inlet of Smith Creek along the north shore, including the dam) by the private land owner. | |
| Willow Creek Pond and Reservoir including inlet and outlet streams | Year round; 1 hour before sunrise to 2 hours after sunset. | 5 trout and 5 black bass. Minimum size for black bass is 10 inches total length. No limit on yellow perch (unlimited possession). |

| WHITE PINE COUNTY | | |
|---|--|---|
| | Year round; any hour of the day or night. | 5 trout |
| Cave Lake, Steptoe Creek, and Cave Creek | Special Regulations: On Cave Lake, boats must be operated at a speed which leaves a flat wake and in no case exceeds 5 nautical miles per hour. | |
| Cold Creek Reservoir | Year round; any hour of the day or night. | 5 trout and 5 black bass; Minimum size for black bass is 10 inches total length. |
| | Year round; any hour of the day or night. | 5 trout and 5 black bass. No limit on northern pike (unlimited possession). |
| Comins Lake | Health Advisory: The Nevada Division of Public and Behavioral Health has issued a health advisory recommending no consumption of largemouth bass or northern pike from Comins Lake due to elevated mercury levels in their flesh. If caught, please release tagged northern pike. Tags are located near the dorsal fin. | |
| Illipah Reservoir and Creek | Year round; any hour of the day or night. | 5 trout |
| | Special Regulations: Flat wake restrictions for boats. | |
| | Year round in all areas except as posted. Refuge is open 2 hours before sunrise to 2 hours after sunset. | From Jan. 1 through June 14: 3 trout and 5 black bass*. From June 15 through Dec. 31: 3 trout and 10 black bass*. *Minimum size for black bass is 10 inches total length. |
| Ruby Lake National Wildlife Refuge in Elko and White Pine Counties | Special Regulations: Those areas of the Collection Ditch that are open to fishing may be fished with artificial lures only. Chumming is prohibited. It is unlawful to clean or fillet fish within the boundaries of the Ruby Lake National Wildlife Refuge. The possession or use of live or dead bait fish (including crayfish and amphibians) is prohibited anywhere on the refuge. For boating regulations contact the Refuge Manager. The Gallagher Hatchery rearing, brood and spring ponds, and Cave Creek on the west side of the County Road are closed to fishing. See page 50 for boating regulations. | |
| Snake Mountain High Lakes | Year round; any hour of the day or night. | Catch and Release Only |
| Tailings Creek, Cleve Creek, Silver Creek, and White River | Year round; any hour of the day or night. | 5 trout |

WHITEPINE COUNTY CLOSED WATERS: Cold Creek Spring (Spring Pond) and creek above Cold Creek Reservoir in the Diamond Range of White Pine County.




Nevada's 5-Star Outdoor Shooting Facility

The Largest Public Recreational Shooting Facility in the United States

Trap · Skeet · Sporting Clays · Archery · Rifle-Pistol · Education Center



11357 N. Decatur Blvd., Las Vegas, NV (702) 455-2000 www.ClarkCountyNV.gov/ShootingComplex shootingcomplexinfo@ClarkCountyNV.gov



EVERY JOB. EVERY SEASON.

WE'LL BE HERE FOR YOU.

SHOP ONLINE

NEVADA | UTAH | IDAHO | ARIZONA

FOLLOW | SUBSCRIBE | LIKE

southern region REGULATIONS

The **Southern Region** includes the four counties of southern Nevada: Clark, Esmeralda, Lincoln and Nye. Popular fishing waters within this region include Lake Mead, Lake Mohave, the Colorado River, Eagle Valley Reservoir, Echo Canyon Reservoir, and the reservoirs on Kirch Wildlife Management Area. A number of small streams in northern Nye County provide wild trout fishing and a few are stocked with hatchery-reared rainbow trout. The Southern Region NDOW Office is located at 3373 Pepper Ln., Las Vegas, NV 89120, (702) 486-5127.

Important Note: Within the Southern Region the following general fishing seasons, hours, limits and regulations apply to all waters EXCEPT those listed under **"Southern Region Special Regulations."** If the water in which you intend to fish is not listed under the Region's Special Regulations, then the General Regulations shall apply.

All game fish must be dead before being transported away from the body of water where caught.



SOUTHERN REGION GENERAL REGULATIONS

Open year around, any hour of the day or night, except where noted under special regulations.

An AIS Decal Is not required for Arizona registered watercraft on Lake Mead/Mohave and the Colorado River. All Nevada registered motorized and non-motorized vessels must display a current Nevada AIS Decal.

SOUTHERN REGION LIMITS

Except as noted under "Southern Region Special Regulations" the limits are as follows: Clark, Esmeralda, Lincoln and Nye counties: the limit is 10 trout and 15 warmwater game fish of which not more than 10 may be black bass.

BAIT REGULATIONS

See page 36 for more regulations on the use of baitfish.

TACKLE RESTRICTIONS

In Lake Mead, Lake Mohave, and the Colorado River, the use of more than two hooks for bait or flies is prohibited. See below and on page 33 in General Regulations for further information. (Refer to NAC 503.590)

ARTIFICIAL LURE WATERS

See page 33.

SPEARFISHING

Persons may spearfish for striped bass in Lake Mead and in Lake Mohave from Cottonwood Cove to the cable below Hoover Dam. Spearfishing for striped bass is prohibited in that portion of Lake Mohave from Cottonwood Cove to Davis Dam and from Davis Dam down river to the Nevada state line. In Lakes Mead and Mohave and the Colorado River system, spearfishing is prohibited within 1/2 mile of any dock or swimming area. See page 36 in General Regulations for further information

When spearfishing, a person must display, within 100 feet, an appropriate diver's flag. A mechanical spearing device may be used only under the surface of the water, and the spear must be attached to the device by a lanyard. Fishing license regulations apply when spearfishing. (Refer to NAC 503.590-592)

Please contact the county you will be fishing in prior to assure you are in compliance with county regulations.

All Regulations are applicable to CR 21-15.

| SOUTHERN REGION SPECIAL REGULATIONS | | |
|---|--|-------------|
| AREA | SEASON AND HOURS OF OPERATION | LIMIT |
| CLARK COUNTY | | |
| Carpenter Canyon Creek | Year round; any hour of the day or night | 2 trout |
| Clark County Urban Ponds: (Boulder City Pond/Veteran's Memorial Park, Lorenzi Park Pond, Mesquite Urban Pond-Hafen Lane Pond, Sunset Park Pond, and Floyd Lamb Park Pond) | Year round; hours are when the park is open to public use. | 3 game fish |
| Cold Creek Pond and Cold Creek | Year round; any hour of the day or night | 3 game fish |



SOUTHERN REGION SPECIAL REGULATIONS (CONTINUED)

| AREA | SEASON AND HOURS OF OPERATION | LIMIT |
|---|---|--|
| CLARK COUNTY (CONTINUED) | | |
| Colorado River below Davis Dam | Year round; any hour of the day or night except in areas as posted. | 5 trout, 6 black bass, 10 striped bass, and 25 catfish. Mini- mum size for black bass is 13 inches total length. No limit on other game fish. |
| | Special Regulations: For b | ait restrictions see page 36. |
| Lake Mead | Year round; any hour of the day or night, except in areas as posted. | 5 trout, 6 black bass, 25 catfish and 15 crappie. No limit on striped bass less than 20 inches total length. The limit on striped bass 20 inches total length or longer is 20 fish. *No limit restriction on other game fish. |
| | Special Regulations: For bait restrictions see page 36. | |
| Lake Mohave | Year round; any hour of the day or night, except in areas as posted. | 5 trout, 6 black bass, 25 catfish and 15 crappie. No limit on striped bass less than 20 inches total length. The limit on striped bass 20 inches total length or longer is 20 fish. No limit restriction on other game fish. |
| | Special Regulations: For b | ait restrictions see page 36. |
| Virgin River and Muddy (Moapa) River systems | Year round; any hour of the day or night | 5 trout, 6 black bass, 25 catfish, 15 crappie, and 20 striped bass. No limit restriction on other game fish. |

CLARK COUNTY CLOSED WATERS: Lakes Mead and Mohave and the Colorado River areas as posted immediately above and below Hoover and Davis Dams; and except as otherwise posted by the National Park Service, all harbors, in or from marinas, from boats moored within marinas, and in mooring areas for those waters to include, but not limited to, the following on Lake Mead: Calville Bay Marina, Boulder Harbor, Hemenway Harbor, and the Las Vegas Boat Harbor/Lake Mead Marina Harbor Complex and on Lake Mohave: Cottonwood Cove.

Spring Mountain Ranch State Park Pond. Veteran's Memorial Park, Boulder City, all waters except the Boulder City Pond as posted in Clark County. Las Vegas Wash, all waters within the Clark County Wetlands Park. Cornerstone Park, all waters within Cornerstone Park as posted by Henderson Municipality.

| LINCOLN COUNTY | | |
|--|---|--|
| Eagle Valley Reservoir and Meadow Valley Wash above the reservoir | Year round, any hour of the day or night. | 5 trout and 15 warmwater game fish of which not more than 10 may be black bass. Zero black bass (catch and release only) from April 1 through June 30. |
| Echo Canyon Reservoir | Year round, any hour of the day or night. | 5 trout and 15 warmwater game fish of which not more than 10 may be black bass. |
| Nesbitt Lake (Key Pittman Wildlife Manage- ment Area) | Year round, any hour of the day or night except the por- tion above the old fence line as posted closed to entry from Feb. 15 - August 15 and closed to fishing during waterfowl season. | 50 bullhead and 15 other warmwater game fish of which not more than 10 may be black bass. |
| | Special Regulations: See boat restrictions on page 50. | |
| Pahranagat National Wildlife Refuge | Year round, any hour of the day or night except North Marsh which is closed to fishing during the waterfowl hunting season. | 3 trout and 15 warmwater game fish of which not more than 5 may be black bass. |

LINCOLN COUNTY CLOSED WATERS: Ash Springs outflow through the River Ranch to beginning of the concrete ditch, in Lincoln County. Crystal Springs and outflow for one half mile to beginning of the concrete ditch, in Lincoln County.

| NYE COUNTY | | |
|--|---|--|
| Beatty Urban Pond | Year round; any hour of the day or night. | 3 game fish |
| Kirch Wildlife Management Area | Year round; any hour of the day or night, except the upper portions of Adams-McGill, Cold Springs and Haymeadow Reservoirs, which are closed to trespass Feb. 15 - August 15 as posted. A 100-yard area as posted around the inflow from Hot Creek to Adams-McGill Reservoirs is closed to fishing Jan. 1 - April 1. | 5 trout, 50 bullhead, and 15 other warmwater game fish of which not more than 10 may be black bass. You may only possess 5 black bass from April 1 - June 30. |
| | Special Regulations: See b | oat restrictions on page 50. |
| Kirch Wildlife Management Area Tule Reservoir | Open Aug. 16 - Feb. 14 any hour of the day or night. | 5 trout, 50 bullhead, and 15 other warmwater game fish of which not more than 10 may be black bass. |
| Kirch Wildlife Management Area Dacey Reservoir | Year round except the upper portions of Dacey Reservoir closed to trespass Feb. 15 - Aug. 15 as posted. A 100- yard area as posted around the inflow from Hot Creek to Dacey Reservoir is closed to fishing Jan. 1 - April 1. | 1 trout, 50 bullhead, and 15 other warmwater game fish of which not more than 10 may be black bass. Zero black bass (catch and release only) from April 1 through June 30. |
| | Special Regulation: Artificial lures only, see page 33. | |
| Upper Reese River and tributaries from the Arc Dome wilderness boundary south of the Yomba Shoshone Tribe Reservation to its headwaters | Year round; any hour of the day or night. | No limit on trout |
| Stewart Creek from its confluence with the Reese River to its headwaters | Year round; any hour of the day or night. | No limit on trout |

NYE COUNTY CLOSED WATERS: Kirch Wildlife Management Area - Hot Creek to its confluence with Adams-McGill Reservoir; Sunnyside Creek above Sunnyside / Adavin County Road crossing in Sec 36, T7N, R61E in Nye County.

western region REGULATIONS

The **Western Region** includes the nine counties of northwestern Nevada: Carson City, Churchill, Douglas, Humboldt, Lyon, Mineral, Pershing, Storey and Washoe. Several popular fishing waters are located within this region including Lake Tahoe, Topaz Lake, Knott Creek Reservoir, Pyramid Lake, and the Truckee, Carson and Walker River systems. Pyramid Lake is managed by Pyramid Lake Paiute Tribe. Please contact the Pyramid Lake Paiute Tribe for regulations and license requirements pertaining to Pyramid Lake. Waters that are popular for warmwater species are Lahontan, Chimney and Rye Patch reservoirs, Humboldt River, Washoe Lake, Mason Valley Wildlife Management Area and several canals and drains in the Lahontan Valley. The Western Region office is located at 1100 Valley Road, Reno, NV 89512, (775) 688-1506.

Important Note: Within the Western Region the general fishing seasons, hours, limits, and regulations apply to all waters EXCEPT those listed under **"Western Region Special Regulations."** If the water in which you intend to fish is not listed under the Region's Special Regulations, then the General Regulations shall apply.



All game fish must be dead before being transported away from the body of water where caught.

INTERSTATE WATERS FISHING AND LICENSE INFORMATION

For information on fishing on interstate waters and license requirements: Lake Tahoe and Topaz Lake, see pages 44 and 45. Lake Mead, Lake Mohave and the Colorado River, see page 47.

WESTERN REGION GENERAL REGULATIONS

Open year around, any hour of the day or night.

An AIS Decal is not required for California registered watercraft on Topaz Lake or Lake Tahoe. All Nevada registered motorized and non-motorized vessels must display a current Nevada AIS Decal.

WESTERN REGION LIMITS

Except as noted under "Special Regulations" the limits are as follows:

Carson City, Douglas County, Mineral County, Storey County and Washoe County: The limit is 5 trout, 10 mountain whitefish and 15 warmwater game fish of which not more than 5 may be black bass. **Churchill County and Lyon County:** The limit is 5 trout, 10 mountain whitefish and 15 warmwater game fish of which not more than 5 may be black bass and 5 may be walleye.

Humboldt and Pershing County: The limit is 5 trout and 15 warmwater game fish of which not more than 5 may be black bass and 5 may be walleye.

ARTIFICIAL LURE WATERS

See page 33.

TACKLE RESTRICTIONS

See page 33 for more regulations on tackle restrictions.

BAIT REGULATIONS

See page 36 for more regulations on the use of baitfish.

All Regulations are applicable to CR 21-15.

| WESTERN REGION SPECIAL REGULATIONS | | |
|------------------------------------|---|--------------|
| AREA | SEASON AND HOURS OF OPERATION | LIMIT |
| CARSON CITY | | |
| Baily Fishing Pond | Season is open year round during the hours the park is open to the public. | 3 game fish. |
| Lake Tahoe | Special Regulations: Persons under 16 years of age are not required to have a fishing license. Persons 16 years of age or older must have either a Nevada fishing license or a Nevada Interstate Boundary Waters license; a Nevada short-term fishing permit or a California fishing license. | |

WESTERN REGION SPECIAL REGULATIONS (CONTINUED) AREA SEASON AND HOURS OF OPERATION LIMIT CARSON CITY (CONTINUED) Lake Tahoe and Tributaries Season is open year around, 1 hour before sunrise to 2 hours after sunset, except for the following closed areas: within a 200 yard radius of the mouths of Third, Incline and Wood Creeks; 500 yard radius from Sand Harbor Boat Ramp; and within the boat launch area inside the jetty at Cave Rock Boat Ramp. 5 game fish. CHURCHILL COUNTY

| Lahontan Reservoir | Season is open year around, any hour of the day or night except for the Lahontan Dam spilling pool (bowl) which is closed to fishing. | 15 game fish of which not more than 5 may be black bass, 5 may be walleye, and 2 may be white bass or white bass hybrids (wiper) 15 inches total length or longer. White bass or white bass hybrids (wiper) under 15 inches may be included in the 15 game fish limit. | | |
|---|--|--|--|--|
| Carson River below Lahontan Reservoir and all waters in Lahontan Valley | Season is open year around, any hour of the day or night. | 25 game fish of which not more than 5 may be black bass and 5 may be walleye. | | |
| | Health Advisory: The Nevada Division of Public and Behavioral Health has issued a health advisory recommending no consumption of any fish from the Carson River from Dayton to Lahontan Dam and all waters in Lahontan Valley due to elevated mercury levels in their flesh. | | | |
| Liberty Pond | Season is open year around, during the hours the park is open to the public. | 3 game fish. | | |

CHURCHILL COUNTY CLOSED WATERS: Lahontan Dam spilling pool (bowl) on the Carson River below Lahontan Dam. All waters within the boundaries of the Stillwater NWR.

| DOUGLAS COUNTY | | | | |
|---|--|--|--|--|
| Lake Tahoe and Tributaries See Carson City. | | | | |
| Mitch Park Pond, Lampe Parke Pond, Mar- tin Slough Pond, Seeman Pond | ar- Season is open year around, hours when park is open to 3 game fish. | | | |
| Spooner Lake | Season is open year around, 1 hour before sunrise to 2 hours after sunset. 5 trout. | | | |
| | Season is open year around one hour before sunrise to two hours after sunset, except for the area within the jetties of Topaz Marina which is closed to fishing. 5 trout, 5 mountain whitefish, and 25 warmwater gan fish of which not more than 5 may be black bass. | | | |
| Topaz Lake | Special Regulations: There is no chumming at Topaz Lake (see page 33). Persons under 16 years of age are not required to have a fishing license. Persons 16 years of age or older must have either a Nevada fishing license or a Nevada Interstate Boundary Waters license; a Nevada short-term fishing permit or a California fishing license. | | | |

DOUGLAS COUNTY CLOSED WATERS: Lake Tahoe within the boat launch area, inside the jetty at the Cave Rock boat ramp, north end. Glenbrook Creek from Lake Tahoe to Hwy 50. Topaz Lake within the jetties of Topaz Marina.

| HUMBOLDT COUNTY | | | |
|--|--|--|--|
| Big Springs Reservoir | Season is open the second Saturday in May through the last day of February, any hour of the day or night. | 5 trout. | |
| | Note: The reservoir has been dry for several | years, check on conditions before heading out. | |
| Bilk Creek Reservoir | Season is open year around any hour of the day or night. | 5 game fish. | |
| Blue Lakes | Season is open the second Saturday in June through November 15, any hour of the day or night. | 5 trout. | |
| | Special Regulations: Only boats without motors are | e permitted and the area is closed to vehicular traffic. | |
| Chimney Reservoir | Season is open year around any hour of the day or night. Season is open year around any hour of the day or night. Season is open year around any hour of the day or night. Season is open year around any hour of the day or night. Season is open year around any hour of the day or night. Season is open year around any hour of the day or night. Season is open year around any hour of the day or night. Season is open year around any hour of the day or night. Season is open year around any hour of the day or night. | | |
| | Health Advisory: The Nevada Division of Public and Behavioral Health has issued a health advisory recommending no consumption of walleye from Chimney Reservoir due to elevated mercury levels in their flesh. | | |
| James Kinney Pond | Season is open year around, during the hours the park is open to the public. 3 game fish. | | |
| Knott Creek Reservoir including inlet and outlet streams | Season is open the second Saturday in June through November 15, any hour of the day or night. | 1 trout, minimum size 18 inches total length. | |
| | Special Regulations: Only artificial lures with single barbless hooks may be used. Boats must be operated at a speed that leaves a flat wake. | | |
| Onion Valley Reservoir | Season is open the second Saturday in June through November 15, any hour of the day or night. | 5 trout. | |

HUMBOLDT COUNTY CLOSED WATERS: All tributaries to Summit Lake. All waters of the Sheldon National Wildlife Refuge (within Humboldt County) except Big Springs Reservoir and Dufurrena Ponds. Crowley Creek in the Montana Mountains. Eightmile Creek in the Santa Rosa Range. Donnelly Creek in the Calico Range.

| WESTERN REGION SPECIAL REGULATIONS (CONTINUED) | | | | |
|---|---|---|--|--|
| AREA | SEASON AND HOURS OF OPERATION | LIMIT | | |
| LYON COUNTY | - | - | | |
| | Season is open year around, any hour of the day or night. | 5 trout, 10 mountain whitefish and 15 warmwater game fish of which not more than 5 may be black bass. | | |
| East Walker River | Special Regulations: Except in that portion of the East Walker River which is from ¼ mile above the confluence of the East Walker River and Sweetwater Creek downstream to ½ mile below the confluence of the East Walker River and Red Wash Creek, which is catch and release fishing only. Only artificial lures with single barbless hooks may be used. | | | |
| Lahontan Reservoir | See Churchill County. | | | |
| Mason Valley Wildlife Management Area Fort Churchill Cooling Pond Cooperative | Season is open the second Saturday in February through September 30, 1 hour before sunrise to 2 hours after sunset. | 5 trout and 15 warmwater game fish of which not more than 2 may be black bass. Minimum size for black bass is 14 inches total length. | | |
| Management Area | Special Regulations: Fishing is prohibited from the center dike and posted areas. Wading or the use of boats and other floating devices is prohibited. | | | |
| Mason Valley Wildlife Management Area | Season is open the second Saturday in February through September 30, any hour of the day or night on the fol- lowing waters: Bass, Crappie, North Pond, Beaver Slough and that portion of the Walker River within the Mason Valley Wildlife Management Area. | 5 trout and 15 warmwater game fish of which not more than 2 may be black bass. Minimum size for black bass is 14 inches total length. | | |
| Mason Valley Wildlife Management Area Hinkson Slough | Same season as above. | 2 trout and 15 warmwater gamefish of which not more than 2 may be black bass. Minimum size for trout is 16 inches total length. Minimum size for black bass is 14 inches total length. | | |
| | Special Regulations: Artificial lures only (see page 33). | | | |
| Mason Valley Wildlife Management Area Eastside Waterfowl Series Ponds | Season is open Aug. 16 through Sept. 30, any hour of the day or night. | 5 trout and 15 warmwater game fish of which not more than 2 may be black bass. Minimum size for black bass is 14 inches total length. | | |
| Mason Valley Wildlife Management Area Kuenzli Pond, Hatchery Outpond 1, Hatch- | Season is open on the first Saturday in May, from 8 a.m. to sunset. | 3 game fish of which not more than 1 may be black bass. | | |
| ery Outpond 2, and Hatchery Outpond 3 | Note: These ponds are open for one day only. | | | |
| Mountain View Park Pond | Season is open year around when park is open to public. 3 game fish. | | | |

LYON COUNTY CLOSED WATERS: All waters within the Mason Valley Wildlife Management Area except for those listed above.

| MINERAL COUNTY | | | |
|----------------------|---|--------------|--|
| | Season open year around, any hour of the day or night. | 3 game fish. | |
| Rose Creek Reservoir | Note: Anglers must obtain permission from the Hawthorne Army Depot at (775) 945-7101 or (775) 945-7601. Anglers can also email maryjean.a.belzer.ctr@army.mil for the forms and information. | | |

MINERAL COUNTY CLOSED WATERS: Rose Creek Confluence from the diversion pipe downstream to Walker Lake and Walker Lake within a 100-yard radius of the inflow.

| PERSHING COUNTY | | | | |
|--|--|---|--|--|
| Rye Patch Reservoir and Humboldt River | Season open year around, any hour of the day or night. | 25 game fish of which not more than 5 may be trout, 5 may be walleye, 5 may be black bass and 2 may be white bass or white bass hybrids over 15 inches total length or longer. White bass or white bass hybrids under 15 inches total length may be included in the 25 game fish limit. | | |
| | Health Advisory: The Nevada Division of Public and Behavioral Health has issued a health advisory recommending no consumption of wipers and walleye and no more than one eight-ounce meal per week of any other fish from Rye Patch Reservoir due to elevated mercury levels in their flesh. | | | |

| STOREY COUNTY | | | | |
|---------------|---|---|--|--|
| Truckee River | Season open year around, any hour of the day or night, except in that portion from Derby Dam downstream 1,000 feet, which is closed to fishing. | 3 game fish except in that section from E Mustang Road bridge (I-80 Exit 23) downstream to Derby Dam and from 1,000 feet downstream from Derby Dam to the Pyramid Lake Paiute Reservation boundary where the limit is three gamefish of which 1 may be trout. | | |
| | Special Regulations: In that portion from E Mustang Road bridge (I-80 Exit 23) to Derby Dam and from 1,000 feet downstream of Derby Dam to the Pyramid Lake Paiute Reservation boundary, only artificial lures with single barbless hooks may be used. | | | |

STOREY COUNTY CLOSED WATERS: Five Mile Reservoir, and the Truckee River from Derby Dam downstream 1,000 feet.

| WESTERN REGION SPECIAL REGULATIONS (CONTINUED) | | | | |
|--|--|---|--|--|
| AREA | SEASON AND HOURS OF OPERATION LIMIT | | | |
| WASHOE COUNTY | | | | |
| Catnip Reservoir, tributaries and outlet stream | Season open the second Saturday in June through November 15, any hour of the day or night. | 1 trout | | |
| outer stream | Special Regulations: Only artificial lures | with single barbless hooks may be used. | | |
| Hobart Reservoir and tributaries and Franktown Creek downstream from Hobart | Season open May 1 through September 30, 1 hour before sunrise to 2 hours after sunset. | 5 trout, only one of which is longer than 14 inches. | | |
| Reservoir to Red House | Special Regulations: Only artificial lures | with single barbless hooks may be used. | | |
| Lake Tahoe and Tributaries | See Car | son City. | | |
| Marlette Lake, tributaries and outlet stream | Season is July 15 through Sept. 30, 1 hour before sunrise to 2 hours after sunset. | Zero (0) fish, catch and release only. | | |
| | Special Regulations: Only artificial lures with single barbless hooks may be used. | | | |
| Truckee River | Season open year around, any hour of the day or night, except in that portion from Derby Dam downstream 1,000 feet, which is closed to fishing. | 3 game fish except in that section from E Mustang Road bridge (I-80 Exit 23) downstream to Derby Dam and from 1,000 feet downstream from Derby Dam to the Pyramid Lake Paiute Reservation boundary where the limit is three gamefish of which 1 may be trout. | | |
| | Special Regulations: In that portion from E Mustang Road bridge (I-80 Exit 23) to Derby Dam and from 1,000 feet downstream of Derby Dam to the Pyramid Lake Paiute Reservation boundary, only artificial lures with single barb-less hooks may be used. | | | |
| Washoe County Urban Ponds: Sparks Marina, Davis Creek Park Pond, Marilyn's Pond, Paradise Pond, Virginia Lake, Idlewild Ponds, Rancho San Rafael Pond, Wilson Common, and Verdi Pond | Season is open year around, during public park hours. | 3 game fish. | | |
| Washoe Lake | Season open year around, any hour of the day or night. | 10 game fish of which not more than 5 may be catfish. | | |
| | Special Regulations: Scripps Wildlife Management Area is closed to trespass February 15 through August 15. | | | |
| | Health Advisory: The Nevada Division of Public and Behavioral Health has issued a health advisory recommending no consumption of white bass from Little and Big Washoe Lakes due to elevated mercury levels in their flesh. | | | |

WASHOE COUNTY CLOSED WATERS: Third Creek and its tributaries from Lake Tahoe to the Mt. Rose Highway No. 431. Incline Creek and its tributaries from Lake Tahoe to Ski Way and the Mt. Rose Highway No. 431. Wood Creek from Lake Tahoe to the Mt. Rose Highway No. 431. Lake Tahoe within a 200-yard radius of the mouths of Third, Incline and Wood Creeks. A 500-yard radius from Sand Harbor boat ramp. Truckee River from Derby Dam downstream 1,000 feet.

HEALTH ADVISORY

The Nevada Division of Public and Behavioral Health has issued health advisories that recommend limited consumption of fish species due to elevated mercury levels in their flesh.

In the Western Region the health advisories recommend no consumption of any fish from the **Carson River from Dayton** to Lahontan Dam and all waters in Lahontan Valley. No consumption of white bass from Little and Big Washoe Lakes; no consumption of wipers and walleye and no more than one eight-ounce meal per week of any other fish from Rye Patch Reservoir and no consumption of walleye from Chimney Dam Reservoir. For more information, go to www.ndow.org.

ATTENTION ANGLERS -MASON VALLEY WILDLIFE MANAGEMENT AREA

The Nevada Department of Wildlife (NDOW) has stocked STERILE GRASS CARP in the **Mason Valley Wildlife Management Area.** Grass carp are beneficial in controlling the aquatic vegetation, thereby enhancing habitat for sportfish populations. Their behavior is very different from common carp, which can be destructive to sport fisheries.

NDOW asks anglers that catch grass carp to please return them to the water unharmed. Images to the right help identify the differences between the two.



REGULATIONS

| AREA | BODIES OF WATER | SEASON RESTRICTIONS | USE OF VESSELS | CAMPING & USE OF CAMPFIRES |
|---|---|---|--|---|
| Bruneau River WMA (Elko Co.) | Bruneau River | None | No Restrictions | Camping & campfires are permitted. Camping is not permitted in any build- ing or other structure located within the WMA. |
| Key Pittman WMA (Lincoln Co.) | Nesbitt Lake | Access restricted from Feb. 15 through Aug. 15 in the portion of Nesbitt Lake north of the buoy line. | Flat wake restriction in effect. | Camping & campfires not permitted. |
| Kirch WMA (Nye Co.) | Dacey Reservoir, Tule Reservoir, Cold Springs Reservoir, Haymeadow Reservoir, and Adams- McGill Reservoir | Access restricted from Feb. 15 through Aug. 15 in the upper portion of Adams- McGill, Cold Springs, Dacey and Haymeadow reservoirs, and all of the Tule Reservoir. | Flat wake restriction in effect. Vessels may not exceed 5 nautical miles per hour. Only vessels without motors may be used on the Dacey Reservoir from Feb. 15 through August 15. Flat wake restriction in effect all other dates. | Camping & campfires only permitted within the David Deacon Campground. |
| Mason Valley WMA (Lyon Co.) | Hinkson Slough, North Pond, Bass Pond, Beaver Slough, Crappie Pond, Walker River | Season is open the sec- ond Saturday in February through September 30. | Flat wake restriction in effect. | Camping & campfires only permitted in those sites designated for camping. |
| Mason Valley WMA (Lyon Co.) | Eastside Waterfowl Series Ponds | Access restricted from Feb. 15 through Aug. 15. Fishing season is open Aug. 16 through Sept. 30. | All vessels are prohibited from Feb. 15 through Aug. 15 each year. Flat wake restriction in effect. | Camping & campfires only permitted in those sites designated for camping. |
| Overton WMA (Clark Co.) | Lake Mead, Honeybee Pond, Center Pond | Access restricted from March 1 through Aug. 1 on Honeybee Pond and Center Pond. | Vessels are prohibited on all ponds. Vessels are allowed on the portion of the area inundated by Lake Mead, except that on Overton Hunt Days, vessels may be used only by persons authorized to hunt waterfowl. | Camping & campfires only permitted within the rest and trails areas. |
| Steptoe Valley WMA (White Pine Co.) | Comins Lake | None | Waterskiing authorized between 11 a.m. and sunset. During other hours flat wake restriction in effect. | Camping & campfires not permitted. |

WILDLIFE MANAGEMENT AREA

Wildlife Management Areas (WMA) are managed specifically for their wildlife values. Fishing is provided on some of the areas and anglers are subject to the following regulations.

VEHICULAR TRAVEL (NAC 504.115)

Vehicular travel within a WMA may be controlled so as to not impact area management and for safe and beneficial use of the area by both the public and the wildlife. Within a Wildlife Management Area, it is prohibited to operate a motor vehicle off an interior road or trail that is designated for vehicular travel; or on an interior road or trail that is marked as closed to vehicular travel.

REMOVAL (NAC 504.110)

Persons may be removed from a WMA for disorderly conduct, intoxication or any other conduct which endangers the area, other persons, or wildlife and livestock.


LITTERING (NAC 504.155)

The Department may deny further use of a WMA to any person who abuses or litters the area.

LAUGHLIN AREA

The following activities are **prohibited** within the Laughlin boating and Fishermen's Access Area in Clark County:

- Camping in any type of motor vehicle or recreational vehicle;
- Erecting a tent or structure for the purpose of sleeping or living in it;
- Parking any type of motor vehicle or recreational vehicle or otherwise blocking or restricting the access of a person or vessel, to the boat ramp;
- Parking a bus hired to carry passengers or a semi-trailer anywhere within the access area;
- Parking a motor vehicle in the access area in a location other than a designated parking space; or
- Being under the influence of a controlled substance or an intoxicating liquor, or consuming an intoxicating liquor.



CRITICAL EQUIPMENT

DON'T LEAVE HOME WITHOUT IT!

LIFE JACKETS

One correctly sized life jacket is required by law for each person on board. Children under the age of 13-years-old must wear it.

TYPE IV FLOTATION AID

Any boat 16 feet or longer must carry a type IV throwable cushion or ring.



FIRE EXTINGUISHER

Most boats that use gasoline must carry one, and it must be charged. Larger boats need two or even three fire extinguishers.

ENGINE CUT-OFF SWITCH

An Engine cut-off switch or kill switch, are a time-proven safety device used to stop the boats engines should the driver unexpectedly fall overboard.

MUFFLING DEVICE

Every boat must be properly muffled.

WATER SKI AND DIVE FLAGS

If you ski or dive you need to display the appropriate signal flag.

SOUND PRODUCING DEVICE All boats must carry a horn, whistle or other

All boats must carry a horn, whistle or other sound producing device.

ANCHOR

If the boat breaks down, an anchor is essential for protecting yourself and your boat, although not legally required.

VISUAL DISTRESS SIGNALS

Though not required, signal flares and flags can attract attention if the need arises.

FOLLOW THE BOATING SAFETY SEVEN

If you remember nothing else about boating rules, remember the **Boating Safety Seven**. Boating can be a fun activity for the entire family, but you should go boating with safety in mind to make sure your great day on the water doesn't turn sour. NDOW reminds you to have a good time, and be safe...it just makes sense.

- 1. Wear your life jacket
- 2. Take a boating education course (Visit *ndow.org* to learn more)
- 3. Carry all your required safety gear
- 4. Know your boat and its limitations
- Follow the boating "rules of the road"
- 6. Be aware of weather and water conditions
- 7. Boat sober and be considerate of other boaters





REPORT WILDLIFE CRIME WITH NEW NDOW TIP APP

"NDOW Tip" allows the public to report information on wildlife crime or suspicious activity via a new free smartphone app.

- Send a report through the app or connect directly to the Operation Game Thief (OGT) hotline.
- Download the app on your iPhone or Android through app stores.
- Send in pictures or video to the department.



REGULATIONS

The following information provides a summary of some of the boating laws and regulations for Nevada anglers who use boats. Safe boating in Nevada starts with knowing Nevada's boating regulations. All boats in Nevada are required to carry safety equipment appropriate to the type and size of vessel used, and every boater should know and practice safe boating, including learning the rules of the road. To learn more about boating in Nevada, contact NDOW and request a Nevada Boater's Handbook or visit Nevada's safe boating website: www.ndow.org.

REDUCED SPEED AREAS

- 1. On the following waters, a vessel must be operated at a speed that leaves a flat wake, but in no case may a vessel be operated at a speed in excess of 5 nautical miles per hour:
 - (a) Bassett Lake in White Pine County
 - (b) Cave Lake in White Pine County
 - (c) Knott Creek Reservoir in Humboldt County
 - (d) Jakes Creek Reservoir in Elko County
 - (e) Onion Valley Reservoir in Humboldt County
 - (f) Wayne E. Kirch Wildlife Management Area in Nye County
 - (g) The lagoon south of Laughlin in Clark County within Section 33, T 32 S. R. 66E. M.D.B.&M., as marked with signs or buoys, or both
 - (h) Likes Lake in Churchill County
 - (i) The Pitt-Taylor Arm of Rye Patch Reservoir in Pershing County
 - (j) Illipah Reservoir in White Pine County(k) Mason Valley Wildlife Management
 - (k) Mason Valley Whome Management
 Area in Lyon County
 (l) Upper Wall Canyon Reservoir in Wash-
 - (i) Opper Wall Canyon Reservoir in Washoe County
 - (m) Echo Canyon Reservoir in Lincoln County
 - (n) Silver Creek Reservoir in White Pine County; and
 - (o) Key Pittman Wildlife Management Area in Lincoln County
 - (p) Colorado River, the backwater south of Big Bend of the Colorado State Recreation Area within sec. 5, T. 33 S., R. 66 E., M.D.B. & M., as marked with signs or buoys, or both
 - (q) Jiggs Reservoir
- (Refer to NAC 488.455.)
- All boat harbors and other areas designated by buoys on any of the following waters are zones in which a vessel must be operated at a speed that leaves a flat wake, but in no case may a vessel be operated at a speed in excess of 5 nautical miles per hour:
 - (a) Lake Mead National Recreation Area in Clark County
 - (b) South Fork Reservoir in Elko County
 - (c) Wildhorse Reservoir in Elko County
 - (d) Lake Tahoe, Zephyr Cove, Cave Rock, Round Hill Pines Beach and Glenbrook

Bay in Douglas County; Sand Harbor, Incline Village General Improvement District Boat Ramp and Crystal Shores West in Washoe County

- (e) Washoe Lake State Park Boat Ramps in Washoe County
- (f) Walker Lake State Recreation Area and Sportsmen's Beach in Mineral County
- (g) Lahontan Reservoir, Churchill Beach, and North Shore Marina in Churchill County; Silver Springs Beach in Lyon County
- (h) Rye Patch Reservoir, Rye Patch Dam Access in Pershing County
- (i) Topaz Lake boat ramps in Douglas County
- (j) Colorado River, adjacent to Harrah's Casino in Laughlin in Clark County; and
- (k) Big Bend of the Colorado River State Recreation Area in the lagoon used for launching boats in Clark County

(Refer to NAC 488.455)

BOATING PROHIBITED AREAS

Vessels are prohibited in areas which are designated by signs or buoys as follows:

- 1. Within the Lake Mead National Recreation Area;
- 2. On the Colorado River:
 - (a) Below Davis Dam; and
 - (b) The swimming area of Harrah's Casino in Laughlin;
- 3. On Lake Tahoe at:
 - (a) The main beaches at Sand Harbor and Divers' Cove within Lake Tahoe State Park;
 - (b) The swimming area of the Incline Village General Improvement District and Burnt Cedar Beach;
 - (c) The swimming area of Galilee at the Episcopal Camp and Conference Center;
 - (d) The swimming area of the Lakeridge General Improvement District;
 - (e) The swimming area of the Glenbrook Homeowner's Association;
 - (f) The swimming area of the Hyatt Regency Lake Tahoe;
 - (g) The swimming area of the Zephyr Cove Marina;

- (h) The swimming area of Crystal Shores West; and
- The swimming and beach area adjacent to Nevada Beach described in 33CFR 162.215.
- 4. At the dam and swim beach at the state recreation area in Rye Patch Reservoir;
- 5. At Lahontan Reservoir Dam;
- 6. At South Fork Reservoir Dam;
- 7. At Wildhorse Reservoir Dam;
- 8. At Eagle Valley Dam at Spring Valley State Park;
- 9. At Chimney Reservoir Dam in Humboldt County;
- 10. At the county swim beach at Topaz Lake; and
- 11. At the swimming area and dive area at Sparks
- Marina Park. (Refer to NAC 488.465)

BOATING RESTRICTIONS IN WILDLIFE MANAGEMENT AREAS

(See page 48 for table of restrictions.)

- Except as otherwise provided in this section, use of vessels is restricted in the following Wildlife Management Areas:
 - (a) In the Overton Wildlife Management Area, located in Clark County, vessels are prohibited on all ponds. Vessels are allowed on the portion of the area inundated by Lake Mead, except that on Overton Hunt Days, vessels may be used only by persons authorized to hunt waterfowl;
 - (b) In the Humboldt Wildlife Management Area, located in Churchill and Pershing Counties:
 - All vessels are prohibited on the ponds in the Humboldt and Toulon Sink areas 5 days before the opening day of the waterfowl season.
 - (2) Airboats are prohibited on the Humboldt Sink until 1 hour after the legal shooting time on the opening day of the waterfowl season.
 - (3) Airboats are prohibited on the Toulon portion of the area during the waterfowl season.
 - (c) In the Mason Valley Wildlife Management Area, located in Lyon County, all vessels are prohibited from February 15 through August 15 of each year, except on:
 - (1) Hinkson Slough;
 - (2) Bass Pond;
 - (3) Crappie Pond;
 - (4) Beaver Slough;

NEVADA BOATING REGULATIONS

- The Walker River; and (5)
- (6) North Pond.
- (d) In the Fort Churchill Cooling Pond Cooperative Wildlife Management Area, all vessels and floating devices, except for vessels used by employees of NV Energy in the performance of their official duties, are prohibited on the pond.
- (e) In the Wayne E. Kirch Wildlife Management Area, only vessels without motors may be used on Dacey Reservoir from February 15 through August 15 of each year.
- 2. The provisions of subsection 1 do not apply to vessels owned, operated and used for official purposes by the Department.
- 3. For the purposes of this section, a vessel is being used if the vessel: (a) is upon the waters of this state, including, without limitation, if it is tied or fastened to a dock, mooring or shore; and (b) is not aground on the shore. (Refer to NAC 488.467)

AREAS LIMITED TO BOATS WITHOUT MOTORS AND BOATS WITH ELECTRIC MOTORS

1. Only vessels without motors are permitted on the following waters:

| Waters | County |
|-------------------|----------|
| (a) Angel Lake | Elko |
| (b) Blue Lakes | Humboldt |
| (c) Marlette Lake | Washoe |

- 2. Only vessels without motors and vessels which are powered by electric motors are permitted on the following waters:
 - (a) Groves Lake in Lander County
 - Sparks Marina Park in Washoe County (b) The Lagoon South of Laughlin within (c) section 33, T. 32 S., R66 E., M.D.B. & M., as marked with signs or buoys, or both in Clark County.
 - (d) Spooner Lake in Douglas County

(Refer to NAC 488.470)

FEDERAL BOATING REGULATIONS

Informational Note: The following areas are subject to Federal Regulations in addition to the general provisions of the Nevada Boat Act, which include rules for registration, equipment, and operation. Please contact refuge managers for descriptions of restricted zones and/or motor and speed regulations prior to your visit. Regulations are subject to change.

Pahranagat National Wildlife Refuge

Phone: (775) 725-3417

Boats without motors (except electric motors) are permitted on the Upper Lake, Middle Ponds, and Lower Lake.

The North Marsh is closed to boating, including float tubes.

Ruby Lake National Wildlife Refuge Phone: (775) 779-2237

- North of Brown Dike No boats permitted. Float tubes permitted in Unit 21 as posted.
- South of Brown Dike (South Marsh)
 - » January 1 through June 14: Boats prohibited. Float tubes permitted at Main Boat Landing, as posted; at Narciss Boat Landing, as posted; and at mouth of Collection Ditch at west end of Brown Dike, as posted.
 - » June 15 through July 31: ONLY motorless boats, float tubes and boats with electric motors are permitted. Boats with gas motors prohibited.
 - August 1 through December 31: Motorless boats, float tubes and boats propelled by motors with 10 h.p. or less are permitted.

Sheldon National Wildlife Refuge

Phone: (775) 941-0199

Big Springs Reservoir, Dufurrena Ponds and Catnip Reservoir: Anglers may bank fish, fish by wading, or use nonmotorized boats, boats with electric motors, float tubes and similar flotation devices only.

Stillwater National Wildlife Refuge

Phone: (775) 423-5128

Special boating regulations are now in effect at Stillwater NWR. Contact refuge manager before operating a boat in this area. Fishing is not allowed.

CLEAN, DRAIN AND DRY



HELP PROTECT NEVADA'S WATERS

Stop the spread of aquatic hitchhikers! CLEAN, DRAIN and DRY your:





If it gets wet, it could harbor Aquatic Invasive Species.



Inspect and decontaminate your watercraft and equipment

Here are some methods to minimize your chances of accidentally transporting invasive species. By following these steps you can help protect your valuable fishing and boating resources for the future:



CLEAN Remove all mud, plants and animals from every part of your boat, trailer and equipment.



DRAIN Remove all drain plugs and water from your boat including live-wells, ballast, hull, and engine-cooling water when you leave the waterbody.



DRY Allow boat, equipment, and gear to completely dry before deploying into another waterway.

NOTE: When transferring your watercraft from one water to another or across state borders, you may be required to have your watercraft inspected or decontaminated. For additional information, visit www.westernais.org.

- NEVER release plants, fish or animals into a body of water unless they came out of that body of water.
- AIS DECAL requirement (NRS 88.536) includes in-state and out-of-state motorized watercraft as well as most non-motorized watercraft including paddle-craft, canoes and kayaks. Watercraft that are capable of retaining water are required to display the decal.

OF THE WILD EAST OF THE WILD WEST

NEVADA'S EAGLE VALLEY RESERVOIR OFFERS FISHING AND A FORAY INTO THE STATE'S PIONEER PAST

By Eric Cachinero

In a special pocket in Nevada's southeastern corner lies a reservoir as wild and pristine as they come. Located some 27 miles east of Pioche—one of Nevada's roughest and most notorious mining camps—lies Eagle Valley Reservoir, one of the state's least notorious fishing locales. Planted firmly in the heart of Spring Valley State Park, the reservoir offers a host of fishing opportunities for the whole family. Those who make the journey are often rewarded with a heaping helping of spectacular views, historic structures, and—if not a limit of whoppers—at least a good story or two to take home.

HISTORIC HAPPENINGS

Archaeologists believe the area now referred to as Spring Valley State Park has been inhabited for at least 7,500 years by native Americans, who relied upon the valley's lush vegetation and plentiful natural resources. In 1864, Mormon settlers made their way into the valley and constructed permanent dwellings, some of which still stand at the park today. Stone Cabin—one of the park's main attractions—gives visitors a glimpse into what life was like during the early days. Constructed during the 1870s by pioneer George Moody, the cabin is comprised of handhewn volcanic tuff blocks quarried from the surrounding hills. In 1965, Eagle Valley Dam was built to support Lincoln County's vital agriculture operations, and the resulting reservoir has acted as a hub for an abundance of outdoor activities ever since.

FINNED FUN

The 65-acre Eagle Valley Reservoir is known for its offerings of rainbow, tiger, and brown trout. Anglers can sail their boat or kayak from the park's boat launch, or fish from one of several shoreline access points. Bait anglers frequently have luck using nightcrawlers and PowerBait. The reservoir also freezes during the winter months, providing anglers with ample ice-fishing opportunities.

Near the boat launch, visitors can enjoy a day use picnic area or take a stroll on one of the park's many hiking and walking paths, enjoying the spectacular scenery and abundant wildlife sightings. The reservoir is home to a variety of waterfowl and shorebirds, including mallards, herons, avocets, and trumpeter swans. Eagle, hawk, songbird, and road runner sightings are also common.

Those wanting to stay the night can pick a spot Horsethief Gulch Campground, located just west of the reservoir. The campground offers 37 sites, each with its own table, grill, and shade structure. The campground also offers three restrooms, two of which offer showers. Ranch Campground–located two miles north of Horsethief Gulch–offers seven campsites with tables, grills, and primitive restrooms.

EXPLORE IT ALL

Oftentimes in Nevada, the journey is as important as the experience. Sure, the fishing at Eagle Valley Reservoir is spectacular, but take some time to enjoy all that the area has to offer. Historic cabins, scenic drives and hikes, and abundant wildlife make this destination well worth the journey.



Left: Stone Cabin was built in the 1870s and restored in the 1990s. Right: Historic agriculture equipment is scattered throughout Spring Valley State Park.

54 NATIVE FISH SLAM ENTRY FORM

| Name of Angler | | | |
|---|------------------------------------|-------------|------|
| NV Client ID # | and/or Date of Birth | | |
| | | | |
| City | State | Zip 0 | Code |
| Telephone | Email Addre | ess | |
| COMPLETE INFORM | AATION BELOW FOR SPE | CIES CAUGHT | |
| | Bonneville Cutthroat Trout | | |
| | Water where caught | | |
| | County where caught | | |
| South States and States and States | Date caught | | |
| | Bull Trout | | |
| | Water where caught | | |
| | County where caught | | |
| | Date caught | | |
| | | | |
| 114 4×10-20 | Lahontan Cutthroat Trout | | |
| | Water where caught | | |
| | County where caught Date caught | | |
| | | | |
| | Mountain Whitefish | | |
| A LANK CONTRACTOR | Water where caught | | |
| A Salar and the | County where caught | | |
| | Date caught | | |
| | Redband Trout | | |
| | Water where caught | | |
| 10000 C 2 2 2 2 2 2 2 2 2 2 2 2 2 2 2 2 2 | County where caught | | |
| STOTIC TO | Date caught | | |
| | Yellowstone Cutthroat Trout | | |
| | Water where caught | | |
| | County where caught | | |
| | Date caught | | |

FOR A NATIVE SPORT FISH TO BE CONSIDERED FOR THE NATIVE FISH-SLAM PROGRAM THE FOLLOWING MUST APPLY:

- 1. Fish must be taken legally from Nevada waters. Review current regulations regarding harvest of fish.
- A photograph of the fish caught must be provided. (All photos submitted are then the property of NDOW and may be used in NDOW publications.)
 There is no time limit for completing the Native Fish-Slam Program, but an entry form must be submitted within 60 days of a fish being caught (NDOW will maintain angler records).
- 4. No weight or length measurements are required to enter this program.
- 5. A certificate and custom hat will be awarded once all species of fish have been entered.
- 6. As of March 1, 2018, an angler may complete additional, consecutive Native Fish-Slams; however, fish for a succeeding slam cannot be caught and entered within one month after the preceding slam is finished and awarded. The same rules apply for entering into subsequent Native Fish-Slams. Only a certificate will be awarded for additional Native Fish-Slams.
- 7. Anglers are also encouraged to submit fish into the Nevada Trophy Fish Program if it meets the minimum weight qualification. (A separate Nevada Trophy Fish entry form must be completed.)
- 8. NDOW has the right to accept/reject/disqualify any entry form submitted. All decisions made by the NDOW Trophy Fish Committee (Fisheries Chief, Regional Fisheries Supervisor, and Staff Sport Fish Coordinator) are final.

MAIL ENTRIES AND PHOTOS TO:

Fisheries Division Nevada Department of Wildlife 6980 Sierra Center Parkway, Suite 120 Reno, NV 89511

| Kind of fish caught | Date caught |
|---|------------------|
| Weightlbsoz. Length (total) inc | hes Girth inches |
| Water where caught | County, Nevada |
| Specific Location (cove name, mountain range for streams) | |
| Specific Location where fish was weighed | |
| Type of Tackle | Lure or bait |
| Name of Angler | Age |
| Mailing Address | |
| City | State Zip Code |
| Telephone | E-mail Address |
| Measurements witnessed by: | |
| 1. Name | Address |
| 2. Name | Address |

ENTER YOUR FISH - IT MAY BE A TROPHY

The following minimum weight qualifications are established for the various species of fish in the Nevada Trophy Fish Program. Each entry which meets the minimum qualifications will receive a Trophy Fish Certificate.

| 1. Largemouth Bass | 5 lbs. |
|---------------------------------------|---------|
| 2. Smallmouth Bass | 3 lbs. |
| 3. Spotted Bass | 2 lbs. |
| 4. Striped Bass | |
| 5. White Bass | 2 lbs. |
| 6. Carp | 15 lbs. |
| 7. Bullhead Catfish | 1 lb. |
| 8. Channel Catfish | 10 lbs. |
| 9. White Catfish | 4 lbs. |
| 10. Black Crappie | 2 lbs. |
| 11. White Crappie | 2 lbs. |
| 12. Sacramento Perch | |
| 13. Yellow Perch | 0.5 lb. |
| 14. Kokanee | 2 lbs. |
| 15. Bluegill | 1 lb. |
| 16. Green Sunfish | 0.5 lb. |
| 17. Pumpkinseed | 0.5 lb. |
| 18. Redear Sunfish | 0.5 lb. |
| 19. Brook Trout | 2 lbs. |
| 20. Brown Trout | 5 lbs. |
| 21. Cutthroat Trout | 10 lbs. |
| 22. Bull Trout | 0.5 lb. |
| 23. Mackinaw | 10 lbs. |
| 24. Rainbow Trout | 5 lbs. |
| 25. Rainbow/Cutthroat Hybrid Trout | |
| 26. Tiger Trout | 2 lbs. |
| 27. Walleye | 6 lbs. |
| 28. Mt. Whitefish | 1 lb. |
| 29. Wiper (White/Striped Bass Hybrid) | 5 lbs. |
| 30. Tiger Muskie | 10 lbs |
| | |

For a fish to be considered in the Nevada Trophy Fish Program the following must apply:

- 1. Fish must be taken legally from Nevada waters.
- 2. Weight is to be taken of whole fish before freezing.
- 3. Length is to be measured from tip of nose to tip of tail.
- 4. Measurements must be witnessed by two other persons, at least one of whom must not be a relative of angler entering contest.
- 5. Angler must provide positive means of identifying the species of fish and include an adequate photograph.*
- 6. Entry must be made within calendar year of date caught to be included in that year's contest.
- 7. If the fish being entered is a possible Nevada State Record, the fish must be weighed on a scale which has been certified as accurate. The fish must also be witnessed by a Nevada Department of Wildlife employee.
- 8. An entry form must be submitted within 60 days of the fish being caught. To be considered for the Trophy Fish Book, all entries must be submitted by Jan. 31.
- * All photos and stories submitted may be used in NDOW publications and on the agency website unless otherwise requested.

Mail entries and photos to: Fisheries Division

Nevada Department of Wildlife 6980 Sierra Center Parkway, Suite 120 Reno, NV 89511

STATE RECORD FISH OF NEVADA

| SPECIES | WE | IGHT | LENGTH | NAME OF WATER | NEVADA RECORD HOLDER | DATE CAUGHT | WORLD RECORD |
|-----------------------------|-----|------|--------|-----------------------|-------------------------|----------------|-----------------|
| COMMON NAME | LBS | OZS | INCHES | LAKE OR STREAM | ANGLER NAME | M/D/Y | ALL TACKLE |
| Bass, Largemouth | 12 | 0 | 26 | Lake Mead | Michael R. Geary | 3/8/1999 | 22 lbs 4 oz |
| Bass, Smallmouth | 8 | 11 | 21.5 | Sheep Creek Reservoir | Curtis Ockerman | 5/31/2010 | 11 lbs 15 oz |
| Bass, Spotted | 4 | 6 | 19.75 | Sparks Marina | Dante Ray | 4/19/2013 | 11 lbs 4 oz |
| Bass, Striped | 63 | 0 | 49 | Lake Mohave | Allan S. Cole | 3/15/2001 | 69 lbs 9 oz |
| Bass, White | 4 | 0 | 19 | Lahontan Reservoir | Greg Ackerman | 5/13/1984 | 6 lbs 13 oz |
| Bluegill | 3 | 10 | 15.25 | Colorado River | Mike Tahash | 9/14/2010 | 4 lbs 12 oz |
| Carp | 35 | 3 | 38 | Virginia Lake | Brenden Burnham | 3/8/2020 | 75 lbs 11 oz |
| Catfish, Bullhead | 6 | 11 | 21.5 | Lida Junction Pond | Wayne B. Logan | 6/29/2004 | 8 lbs 2 oz |
| Catfish, Channel | 32 | 7 | 35.5 | South Fork Reservoir | Scott Barrett | 6/27/2011 | 58 lbs 0 oz |
| Catfish, White | 17 | 4 | 31.75 | Lahontan Reservoir | Corey Ryan | 6/26/2008 | 19 lbs 5 oz |
| | 17 | 4 | 33.2 | Humboldt River | Jose Mendoza | 9/17/2005 | 19 lbs 5 oz |
| Crappie, Black | 3 | 5 | 16.5 | Weber Reservoir | Lake A. Pressey | 4/21/2017 | 5 lbs 7 oz |
| Crappie, White | 3 | 1 | 16.1 | Rye Patch Reservoir | David Lorain | 6/17/2006 | 5 lbs 3 oz |
| Grayling, Arctic | 0 | 15 | 13.75 | Desert Creek | George Delich | 7/1/1978 | 5 lbs 15 oz |
| Kokanee | 4 | 13 | 25.7 | Lake Tahoe | Dick Bournique | 7/31/1973 | 9 lbs 10 oz |
| Mackinaw | 37 | 6 | 44 | Lake Tahoe | Robert Aronsen | 6/21/1974 | 72 lbs 0 oz |
| Muskie, Tiger | 17 | 10 | 39.75 | Barth Pit | Jason A. Edgar | 5/2/2002 | 51 lbs 3 oz |
| Perch, Sacramento | 4 | 9 | 17 | Pyramid Lake | John Battcher | 7/18/1971 | 3 lbs 3 oz |
| Perch, Yellow | 1 | 8 | 13.3 | Dufurrena Ponds | Warren Todd Goodale | 5/23/1987 | 4 lbs 3 oz |
| | | | 13.5 | Wildhorse Reservoir | John Shorter III | 2/16/2019 | |
| Pumpkinseed | 0 | 15 | 10.13 | Peavine Ponds | Dante Ray | 8/2/2009 | 1 lb 8 oz |
| Salmon, Silver | 8 | 12 | 28.5 | Lake Mead | William Musso | 5/9/1974 | 33 lbs 4 oz |
| | 8 | 12 | 30.3 | Lake Mead | Charles W. Caskey | 10/25/1974 | 33 lbs 4 oz |
| Sunfish, Green | 1 | 13 | 12.75 | Battle Mtn. H.S. Pond | Keegan Quintana | 6/23/2010 | 2 lbs 2 oz |
| Sunfish, Redear | 2 | 5 | 13.75 | Colorado River | Bill Condon | 6/26/2004 | 6 lbs 4 oz |
| Trout, Brook | 5 | 10 | 22.8 | Bull Run Reservoir | Richard Baker | 7/19/1980 | 14 lbs 8 oz |
| Trout, Brown | 27 | 5 | 33 | Cave Lake | Dennis Mangum | 12/9/1984 | 42 lbs 1 oz |
| Trout, Bull | 4 | 6 | 22 | Jarbidge River, WF | Rex Shelburne | 7/9/1985 | 32 lbs 0 oz |
| Trout, Cutthroat | 24 | 12 | 33.5 | Pyramid Lake | Tim Bayles | 2/27/2005 | 41 lbs 0 oz * |
| Trout, Golden | 0 | 15 | 14.5 | Hidden Lakes | Don Capps | 8/31/1969 | 11 lbs 0 oz |
| Trout, Rainbow | 16 | 8 | 30.5 | Ruby Lake NWR | Mike Mott | 2/10/2011 | 48 lbs 0 oz |
| Trout, Rainbow x Cutthroat | 24 | 10 | 36 | Pyramid Lake | Lloyd Lowery | 4/3/1976 | 34 lbs 11 oz |
| Trout, Tiger | 15 | 9 | 28 | Ruby Lake NWR | Joe Elegante | 3/20/2011 | 20 lbs 13 oz |
| Walleye | 15 | 4 | 33 | Lahontan Reservoir | Billy Foster | 4/10/1998 | 25 lbs 0 oz |
| Whitefish, Mountain | 3 | 9 | 18.5 | Truckee River | Kirill Solovykh | 9/11/2011 | 5 lbs 8 oz |
| Wiper, White x Striped Bass | 25 | 9 | 33 | Lahontan Reservoir | Adam Truran | 6/6/2009 | 27 lbs 5 oz |

NOTE: These records are officially recognized by the Nevada Department of Wildlife as state records established from the year 1968, the first year of the Nevada Trophy Fish Program through December 2021. These records include fish taken in interstate waters including Lake Tahoe, Topaz Lake, Lake Mead, Lake Mohave and the Colorado River. It is recognized that some species of fish of larger size have been caught from Nevada waters prior to 1968.

World Record data was obtained from the International Game Fish Association's World Record Game Fishes 2021 edition.

* The recognized world record Cutthroat trout of 41 pounds was caught from Pyramid Lake in 1925.



Manufacturers pay federal excise taxes on guns and ammunition.

2

3

Revenue from these excise taxes is distributed to state wildlife agencies. wildlife abundance.

State wildlife agencies use these funds to purchase land for wildlife habitat and to manage wildlife populations.

This System Has Provided MORE \$12.5 Billion

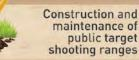
For Conservation So Far

Where the Money Goes 35

Buy, develop, maintain and operate wildlife management areas

Research projects RERERUR focused on wildlife conservation

Hunter safety and education programs



Quick History

Early 1900s

As many wildlife species are dwindling in numbers or disappearing, firearms industry steps forward and asks Congress to redirect excise tax on sale of guns and ammo to help fund wildlife conservation.

1937

Congress passes and President Franklin D. Roosevelt signs the Pittman-Robertson Federal Aid in Wildlife Restoration Act into law.

1938 to today:

Revenue from this act has purchased millions of acres of prime habitat that is maintained by state wildlife agencies. These lands, where game and non-game species flourish, are purchased with sportsmen's dollars but used by all Americans.

Since the late 1930s, hunters, target shooters and the firearms industry have been the nation's LARGEST contributors to conservation, paying for programs that benefit America's wildlife and all who love the outdoors.



OTHER WAYS SPORTSMEN CONTRIBU

Excise taxes combined with revenue from hunting and fishing license sales fund the majority of state wildlife agency budgets.



DIOI Million CONTRIBUTED

Duck stamp proceeds are used by the government to buy or lease wetland habitat for ducks. geese and hundreds of non-game birds and animals

SOME HEROES OF THE MOST SUCCESSFUL CONSERVATION MODEL IN THE WORLD ARE:





Shhhhh. No wake zone.



Protect your baby (and their toys) with coverage for fishing gear and personal property too. 1-800-PROGRESSIVE / PROGRESSIVE.COM

