# Whatever your need is, we are here to serve you!



# **OPEN 7 DAYS A WEEK**

# **Weigh Station**

LCI sign up location











# RACK 'N REEL



### **A Special Message** from the Commissioner

"A true conservationist is a man who knows that the world is not given by his fathers but borrowed from his children."

— John James Audubon

This quote from Audubon aligns well with the mission of the Fish and Wildlife Department. Every one of our 189 employees here strives to ensure the beauty, resilience and diversity of our natural world is conserved for future generations of Vermonters.

This effort, however, is not limited solely to biologists and other folks who work for our department but includes all of you. The role of hunters, anglers and trappers as conservationists must not be overlooked. You are part of the cooperation that is necessary to sustain the natural balance and harmony.

As Commissioner, I remind you that you are the original conservationists. I encourage you to enjoy the woodlands, grasslands, rivers and streams. But most important, I need you to ensure that they remain a natural resource for those who venture out to enjoy the best of Vermont for years to come.

Christopher Herrick, Commissioner





# **Features**

- 4 .....Strategic Wood **Addition Sees Results**
- 6 .....Fishing is for Everyone
- 8 .....Take a Closer Look: Walleye Management
- 11 .... Stocking the Eagle **Lake Strain**
- 23....Lake Sturgeon: Lake Champlain's **Living Fossil**

### CONTENTS

- 2 ..... Quick Reference Guide
- 4 ..... How to Use this Guide
- 12 ... License Information Types of licenses for residents and nonresidents, and related rules.
- 16 ... General Regulations Basic regulations to know before going fishing.
- 20... General Requirements, **Definitions, and Prohibitions** Understanding regulation terms, what's allowed and what's not.
- 25 ... Baitfish Use and Restrictions Rules for using purchased or harvested baitfish.
- 30 ... Where the Fish Are Handy guide to what species are found in waterbodies across Vermont.
- 34 ... Fish Identification: What a **Difference a Fin Makes**

Brook or brown trout? Smallmouth or largemouth bass? Find out here.

38... Index of Rivers and Streams

Sections of rivers and streams with specific regulations, references regulation tables.

- 46 ... Index of Lakes and Ponds Listing of lakes and ponds with specific regulations, references to regulation tables.
- 52 ... Table 1: General Fishing **Regulations for Vermont**
- 54 ... Table 2: General Fishing **Regulations for Lake Champlain**
- 56 ... Table 3: General Fishing Regulations for the Connecticut River
- 58 ... Fish & Wildlife Department **Contact Information**

Who to contact for help or additional information.

#### Cover Photo:

A brown trout caught through the ice using a tip-up on Lake Bomoseen.

VTF&W photo by Dan Lovell

#### Fish and Wildlife Laws

Vermont's fish and wildlife laws help protect, manage, control, and conserve the fish and wildlife of the state. Every individual who hunts, fishes, or traps is responsible for knowing the fish and wildlife laws. This lawbook provides the Vermont Fish & Wildlife Department's interpretation of fishing laws. It is formatted to make the laws easier to read and laws are the laws easier to read easier to read and laws are the laws easier to read easier to read easier to the laws eaunderstand. For a complete wording of Vermont's fish and wildlife statutes and regulations, consult Vermont Statutes Annotated, Part 4, Title 10, available at town clerks' offices and on the internet at https://legislature.vermont.gov/ statutes/title/10. Any questions you have regarding these laws should be directed to your local game warden.

# **2024 Quick Reference Guide**

For complete fishing regulations, see page 16. Please reference pages 38-51 for waters with special regulations and pages 52-56 for fishing regulation tables. Any water not listed on pages 38-51 (except for Lake Champlain and the Connecticut River) are managed under general regulations (Table 1, page 52).

# **Annual Free Fishing Days**

Summer Free Fishing Day — Second Saturday in June Wir

Winter Free Fishing Day — Last Saturday in January

### **Vermont Fishing License**

vormone i formig Liconov	
LICENSE	FEE
RESIDENT	
Fishing (ages 18–65)	\$28.00
Youth Fishing (ages 15–17; under age 15, no license needed)	\$8.00
Permanent Licenses (residents only, age 66 or older)	\$60.00
Five-Year Fishing License	\$134.00
Three-Day Fishing <sup>1</sup>	\$11.00
Combination Fishing and Hunting	\$47.00
Five-Year Combination License	\$229.00
Youth Combination Fishing and Hunting (age 17 or under)	\$12.00
NONRESIDENT	
Fishing	\$54.00
Youth Fishing (ages 15–17; under age 15, no license needed)	\$15.00
Five-Year Fishing License	\$264.00
One-Day Fishing <sup>1</sup>	\$21.00
Three-Day Fishing <sup>1</sup>	\$23.00
Seven-Day Fishing <sup>1</sup>	\$31.00
Combination Fishing and Hunting	\$143.00
Five-Year Combination License	\$709.00
Youth Combination Fishing and Hunting (age 17 or under)	\$30.00

<sup>1 -</sup> Term Licenses: All dates are inclusive and consecutive.

#### INTERACTIVE, INSTANTANEOUS

# **Vermont's Online Fishing Regulations Tool**

Our Online Fishing Regulations Tool uses technology to make accessing regulation information quick and simple, whether you're at home planning your next Vermont fishing trip or out on the water!

#### **Features of the Fishing Regulations Tool**

#### **Interactive Map System:**

Allows users to select any waterbody in the state and have instantaneous access to fishing regulations specific to that body of water.

#### **Current Location Feature:**

The map works in coordination with the Global Positioning System (GPS) in many mobile devices, allowing users to view fisheries regulations for their current location.

#### **Lookup Tables:**

Allows users to view regulations by selecting a waterbody, town, or county from a comprehensive lookup list.

Regardless of the pathway, the final result is a simple and clear list of fisheries regulations for all of Vermont's great fishing spots!

Visit www.vtfishandwildlife.com to use the tool!






# VTrans offers many different exciting job opportunities for maintenance workers!

In winter, we clear snow and keep the roads safe for travel. In spring, we green up Vermont and repair roads from seasonal damage. In summer, we repair bridges and guardrails. When foliage appears, we wrap up summer work and start prepping for winter.

The State of Vermont offers great benefits under a solid union contract. Maintenance workers enjoy regular wage increases, overtime opportunities, excellent health and dental insurance, a defined pension, and training and tuition reimbursement. We even offer Commercial Driver's License (CDL) training.

Hard work, dedication, and pride are the qualities that our team values. At VTrans, you can make a difference and find new adventures year-round on Vermont's highways.

VTrans. Working to get you there. Every season, 365 days a year.



Learn more or apply at https://careers.vermont.gov/
Type "transportation" in the search bar to view current openings.

Contact the Recruitment Services office for assistance finding job openings or completing your application online. Call 802-828-6700, and choose option 1 and then 4.

Hours are Monday through Friday, 8 a.m. to 4:30 p.m.

#### FISHERIES MANAGEMENT HIGHLIGHT

# **Strategic Wood Addition Sees Results**



Since 2012, Vermont Fish and Wildlife Department and Trout Unlimited have been working together to improve fish habitat and stream function by strategically adding large woody material, in the form of trees, to northeastern Vermont streams. To date, the partners have spent over 300 days working to improve habitat on over 50 miles

of stream. Based on observed responses of brook trout populations to large wood addition, we conservatively estimate that **there** are approximately 60,000 more brook trout in northeastern Vermont streams as a result of these efforts! These results highlight the value of streamside forests and the trees that they contribute as crucial habitat to our streams

and rivers. Streamside forests provide shade that helps to keep the water cool, and they filter runoff to keep water clean. Leaves that fall into streams become food for insects, which are food for fish. When the trees themselves fall into streams, they provide valuable hiding places for fish. In summary, we like to say that "fish grow on trees."



#### STEP BY STEP

### How to Use This Guide

#### Step 1 – Where are you going to fish?

- Lake Champlain Go to Table 2 (page 55).
- Connecticut River Go to Table 3 (page 56).
- Other Vermont waters Go to Step 2

# Step 2 – Check for special regulations on the specific water you want to fish.

- Review the Index of Rivers and Streams (pages 38–44) or the Index of Lakes and Ponds (pages 46–51).
  - For waters listed in either index, the special regulations override the general regulations listed in Table 1 (page 52) and must be followed.
  - Follow general regulations in Table 1 (page 52) for all other areas not mentioned in the special regulations.

# Step 3 – For all waters not listed in either index follow Table 1 (page 52).

Note that some regulations vary by water type such as rivers/streams vs lakes/ponds. Daily limits are not additive across water types.

Step 4 - GO FISHING





of Engineers®

### Enjoy USACE Lands & Waters in Vermont at:

Ball Mountain Lake, North Hartland Lake, North Springfield Lake, Townshend Lake, & Union Village Dam









#### FISHING OPPORTUNITIES

# **Fishing is for Everyone**

he Vermont Fish & Wildlife Department is here to help everyone have an authentic connection to nature through our many fishing programs and opportunities.

#### Let's Go Fishing

These in-person workshops reach 9,000 people from all walks and diverse backgrounds annually with the help of volunteer instructors from a wide range of backgrounds. We offer introductory shore fishing in the summer and ice fishing in the winter, and species-specific programs for experienced anglers.

#### **Fishing Festivals**

Our two annual fishing festivals — ice fishing in the winter, and open water fishing in the summer — are open to the public and not to be missed! We regularly draw 500–600 anglers to enjoy each day of workshops, fish fries, and of course great fishing with all gear provided.

#### **Fish Processing Clinics**

These hands-on courses give participants the opportunity to fillet or clean a fish and then cook and eat it! They are a great way to get anglers excited about catching their own meals.

#### **Vermont Wild Kitchen**

These live and on-line workshops feature delicious recipes, show wild game and fish processing techniques, and pair them with farm fresh or wild edibles in-person and virtually. Stay tuned to our Facebook page for details!

#### Become a Let's Go Fishing Instructor

If you are passionate about the outdoors and teaching others, then becoming an instructor may be a good fit. You pick the program topics, from aquatic ecology to ice fishing, and we provide the gear at no cost. If you're a teacher, you can even receive one graduate level credit for the certification course!

#### **Master Angler Program**

The Master Angler Program is a fun and challenging program that sets trophy length goals for 33 eligible fish species. There are categories for both adult and youth anglers and if you enter five different species within a calendar year, you will earn Master Angler status and a unique pin for that year.

#### Fish with a Warden

State Park for the scenic setting and top-notch fishing? Check. Game Warden to answer all your questions? Check. You bring your questions, your gear, and your license, we waive the State Park admission fee, and you get to learn from some of Vermont's finest.



#### VERMONT YOUTH CREATE FISH ART

Thanks and congratulations to all the kids who participated in the national Fish Art Contest. This collaboration with Wildlife Forever uses art, science, and creative writing to foster connections to the outdoors and inspire the next generation of conservation stewards.

# Grades K-3



**1st Place** Pumpkinseed by Lyra Heft




**2nd Place**Northern Pike by Raine Chaleff



**3rd Place**Smallmouth Bass by Dorothy Krahn



**1st Place** Pickerel by Victor Stahler



**2nd Place**Walleye by Emelia Brothers



**3rd Place**Mottled Sculpin by Siler Russ

Grades 7-9



**1st Place**Brown Bullhead by Hannah White



**2nd Place** Northern Pearl Dace by Alexander Weber

**3rd Place**Slimy Sculpin
by Elizabeth
Palfalvi

# **Grades 10–12**



**1st Place**Brook Trout by Sloane Urette

VERMONT'S OFFICIAL WARM

# Vermont Walleye Management: Take a Closer Look

id you know that Vermont is one of only two states in the country that have both an official cold water state fish and an official warm water state fish? Brook trout is the obvious choice as Vermont's official cold water fish because they thrive in cold streams throughout the state. Our official warm water fish has a much more limited distribution, but its significance to the state's natural history, past commercial fisheries, and present-day recreational fishing opportunities have won the walleye this unique honor.

A fish more often associated with the midwestern United States and central Canada, walleye are native to Lake Champlain and the lower ends of its tributaries. In the early 1900's, the Vermont Fish and Wildlife Department made efforts to establish walleye populations in waters throughout the state. Most of these waters were not suitable for walleye, but self-sustaining walleye populations became established in waters like Lake Carmi, Salem Lake, and Island Pond, and in New Hampshire's Connecticut River.

Decades later, the Department continues efforts to manage the state's walleye fisheries by protecting habitat, implementing and enforcing fishing regulations, and stocking. As with any fish population, habitat is critical. This is why Department

fisheries biologists engage in environmental permitting processes to protect walleye and other fish from habitat degradation. Walleye populations can be very responsive to fishing regulations because they are a long-lived, slow growing fish that people love to harvest and eat. The Department's fisheries biologists develop and evaluate fishing regulations for walleye populations, and the warden service does the work of enforcing those regulations. In some cases, stocking is an appropriate and effective tool for managing walleye populations. For many years, the Department has worked with the Lake Champlain Walleye Association to annually stock walleye in Lake Champlain. Along the way, the Department has continually refined its facilities and techniques to become a world leader in walleye culture. Stocking has enhanced the Lake Champlain walleye fishery by supplementing natural reproduction. Walleye stocking is also responsible for restoring walleye fishing opportunities in the Northeast Kingdom's Salem Lake and Island Pond, and for establishing a walleye fishery in southwestern Vermont's Chittenden Reservoir.



# **Aquatic Invasive Species Laws**



### **Prohibited Species**

The possession of zebra mussels, quagga mussels, rusty crayfish, Asian clam, spiny water flea, fishhook water flea, and all aquatic plants is prohibited.

# **Vessel Inspections**

All watercraft operators are required to inspect their own vessels and trailers and remove and

dispose of all aquatic plants and aquatic invasive species prior to launching and upon leaving a state water.

# **Draining of Vessels**

Prior to leaving state waters, all watercraft operators are required to drain their vessels, trailers, and all other equipment of water, including water in live wells, ballast tanks, and bilge areas. When transporting vessels on the

road, all drain plugs, bailers, valves, and other devices that are used to control the draining of water must be removed or placed in the open position. Bait buckets, water hauling, and emergency-response vehicles are exempted from this requirement.

# Mandatory Boat Inspections

Boat inspections are mandatory whenever a Vermont Department of Environmental Conservation (DEC) authorized inspection station is present, is open/staffed, and one's vessel is identified as requiring inspection. Refusing to comply with a mandatory inspection and decontamination is considered a violation of state law.

**NOTE:** the term "vessel" means any type of watercraft that can be used as a means of transportation on water, including boats, canoes, kayaks, paddleboards, personal watercraft, and so on.

### IDENTIFICATION

# **Aquatic Invasive Species Identification**

It is illegal to possess or transport the following aquatic invasive species found in Vermont:



Jeff Gunderson, Minnesota Sea Grant

An invasive crayfish species that can displace native crayfish and destroy aquatic habitat. Rusty crayfish can reach 5 inches in length and can be identified by dark reddish spots on either side of their shell and large, strong, smooth claws that can be a brownish-olive color or a reddish-brown color with black or orange tips.

#### Alewife



North American Native Fishes Association

**Asian Clam** 



GB Nonnative Species Secretariat

Spiny Water Flea

Jeff Gunderson, Minnesota Sea Grant

#### **Water Chestnut**



B. Smorgans

#### **Variable-Leaf Watermilfoil**



Dennis Roberge, Courtesy of Maine VLMP

#### **Zebra Mussel**



U.S. Fish & Wildlife Service

**Note:** Transporting any aquatic plant or aquatic plant part, zebra mussel, or quagga mussel on the outside of a vehicle, boat, personal watercraft, trailer, or other equipment is illegal. Violators are subject to a penalty of up to \$1,000.

# **Hey!** Let Me Go!

The Vermont Fish & Wildlife Department works to protect and restore rare and endangered fish species. To help us in this effort, we're asking anglers to learn to identify these species and release them immediately if caught while fishing.

### Muskellunge (or "muskie")



More than 50,000 muskies have been stocked in the Missisquoi region in an effort to bring this majestic fish species back to Lake Champlain. If these muskies survive and begin reproducing naturally, they will provide an exciting fishing opportunity in Vermont. They are sometimes difficult to distinguish from northern pike or chain pickerel, or the increasingly common pike-pickerel hybrid.

While anglers may legally target muskie statewide with artificial flies and lures, all muskie caught anywhere in Vermont must be released immediately.

### **Lake Sturgeon**



The lake sturgeon is listed as an endangered species in Vermont. Biologists have documented spawning activity in Vermont rivers that were historical sturgeon spawning sites, and they are working to restore sturgeon by improving habitat, restoring stream flow, removing obstructions in rivers, and lessening the impact of sea lamprey predation. It is illegal to target, harass, or disturb sturgeon and you must immediately cut your line if one is hooked. Do not play or land the fish and never remove a sturgeon from the water. Report any violations to a state game warden.

#### Sauger



Sauger populations are declining across their range and Vermont is no exception. To help protect this fish, a regulation prohibits anglers from harvesting sauger. Since walleye and sauger are similar in appearance, anglers should learn how to distinguish between the two. If a sauger is caught incidentally, anglers must release it and should report the sighting to the department.

# **Catch and Release Tips**

# Always be Gentle

# Remove hooks carefully. Never rip out a hook!

Use the "hook shake" technique. Reach into the fish's mouth and grasp the hook shank with fingers or pliers. Lift the fish and rotate the hook shank down and shake gently, allowing the fish to slide off the hook.

# Hooked in the gills, throat, or stomach?

Cut the hook off and leave it in. It will rust out of the fish in a short time period.



# Consider using barbless hooks and replacing treble hooks.

Single hooks reduce injury and make live release quicker and easier on the fish.

Using live bait?
Watch your line and set the hook as soon as possible to avoid having the fish swallow the bait.



#### Don't wear out the fish!

Exhausted fish are at higher risk of dying after release. Landing and releasing a fish quickly will improve its recovery.



#### Use the right size net!

Big fish shouldn't be folded into small nets.





# Before releasing a tired fish, cradle it in a swimming position.

Move it gently in an "s" pattern to force fresh water through its gills until the fish is able to maintain an upright position on its own.



# Keep the fish in the water, if possible.

Limit the fish's contact with other objects to protect its slime coating, which is critical to fish health.



#### Ice fishing?

Avoid exposing the fish to the freezing air. Unhook in the water.

#### STOCKING REPORT

# Rainbow Trout Strain Evaluation: Final Year to Contribute

**2024** marks the final year of our rainbow trout strain evaluation, and we are looking for anglers to continue to contribute important data.

For the past three years, we have been stocking two different strains of rainbow trout side by side into twelve waterbodies in Vermont to see how a new hatchery-raised rainbow trout — whose ancestors are from the deep, cold Eagle Lake — compares to the strain we have stocked since 2008, the Erwin-Arlee strain. The strain caught more frequently by anglers fishing these waterbodies will be used in the future for all our rainbow trout stockings in the state. So far, over 50% of all fish used in the study have been submitted by anglers.

Want to contribute to the strain evaluation? It's as easy as going fishing at one of the 12 waterbodies where we are stocking both strains and snapping a pic of the ventral fins of any rainbows you land. Eagle Lake fish will be clipped on the left, and Erwin-Arlee fish will be clipped on the right. Send us a shot of your catch along with a few other details, and your fishing trip will help influence the future of Vermont's rainbow trout stocking program.

Get all the details at vtfishandwildlife.com.







#### HELPFUL TIPS

# Sauger or Walleye? Please Learn the Difference



Black membrane between last two or three spines on dorsal fin. No dark spots on the membrane of the dorsal fin.

White tip on bottom of tail

Black spots on dorsal fin

Dark, mottled coloration often present on sides

# **License Information**

# **Buying Your License**

Anyone can apply for a fishing license. There is no requirement to have had a previous fishing license.

Important things to remember:

- Fill in your information as you wish it to appear on your license. Be sure to check that your personal information, such as your address, is up to date every time you buy a license.
- If you are purchasing a term fishing license (a fishing license for a shorter duration than the whole year), make sure you specify the day you plan to start fishing. Term fishing licenses are for consecutive days.
- If you are purchasing a hunting, combination, archery, or trapping license, you must have held a previous hunting, combination, archery, or trapping license in Vermont, any other state, or Canada, or have passed a state of Vermont–approved safety course. You may complete the license affidavit form certifying that you have held this type of license previously or passed a state of Vermont–approved safety course.
- A photo ID should be carried whenever you go fishing, hunting or trapping. Either a printed or a digital version of your license carried with you is acceptable.

#### We offer three easy ways to purchase all fishing or combination licenses:

- I. Go online to www.vtfishandwildlife.com.
  You will need the following:
  - Adobe Acrobat Reader on your computer. You can download the free Acrobat Reader software from our website.
  - A credit card. We accept Visa, Discover, or MasterCard for payment.

#### Nice to have ready if you have one:

- Your Conservation Identification Number or CID #. You can look up your Conservation ID on the website or find it on your previous license.
- Visit one of our district offices or authorized license agents. A list of license agents is available at www.vtfishandwildlife.com, or you can call us at (802) 828-1190 for an agent closest to you.
- Print a license application from www. vtfishandwildlife.com, fill out, and send in with your payment.

# **Licenses Are Required**

Any person engaged in fishing, hunting, or taking any wild animals must be properly licensed, except as listed below under exceptions. Wild animals are defined by law as ALL animals, including birds, amphibians, and reptiles, other than domestic animals.

### **License Possession**

Appropriate licenses must be carried while hunting, fishing, trapping, or transporting fish, game, or furbearers. The licenses must be exhibited on demand of a state game warden or other enforcement officer, or the owner of the land on which such person is hunting, fishing, or trapping. See *Title 10 V.S.A. Section 4266*. An electronic or digital copy of the license is acceptable, except for minor children who are hunting with rifle or bow must still carry a paper license signed by their parent.

### VERMONT IS A MEMBER OF THE

# **Interstate Wildlife Violator Compact**

The Interstate Wildlife Violator Compact (IWVC) ensures that, in participating states, nonresident violators will receive the same treatment as resident violators. IWVC member states reciprocate in the suspension or revocation of licenses and permits resulting from violation of hunting, fishing, or trapping laws.

If an individual's license or permit privileges are revoked in one compact member state, they are subject to suspension or revocation in all other member states. For example, if a Vermont resident has their hunting privileges suspended in Minnesota, their privileges may also be suspended in Vermont and in all other compact states. This helps prevent habitual violators from relocating their illegal activities to other member states.

The IWVC also has established procedures that cause a nonresident violator who fails to comply with the terms of a citation issued in a participating state to face the possibility of the suspension of their wildlife license privileges in their home state until the terms of the citation are met. The goal of the IWVC is to facilitate improved enforcement of hunting, fishing, and trapping laws through the cooperation of law enforcement units in member states.



### **FREE Fishing Days**

The second Saturday in June and the last Saturday in January are Free Fishing Days in Vermont. Residents and nonresidents may fish without a license. All legal fishing methods and limits apply.

# My License Covers What?

Fishing licenses cover fishing throughout the year.

Combination licenses include fishing as well as a late-season bear tag and a November regular season legal buck tag. They also cover small-game hunting. Add-on licenses are required for early season bear, archery deer season, muzzleloader deer season, and turkey seasons (each with their own tags).

### **Resident Status**

In order to obtain resident annual licenses, a person must have lived in Vermont for the six months immediately prior to applying for a license and NOT claimed residence elsewhere for any other reason.

An applicant for a resident lifetime license must have been a resident for at least 12 months or must be a dependent of a resident.

A nonresident student who is enrolled in a high school, college, or university within the state is entitled to a resident fishing, hunting, or combination license.

To qualify, the student must have successfully completed two successive semesters at his or her Vermont secondary school, college, or university, must present an admission card, and must pay the resident fee.

# Exceptions to License Requirements

A resident owner of land in Vermont, his or her spouse, and minor children may hunt within the boundary of that land and take fish from a private pond within the boundary of that land without a license within season (except if their right to obtain a license is under suspension). A nonresident owner of land has equal privilege if his or her land is NOT posted (except if their right to obtain a license is under suspension). "Posted" means any signage that would lead a reasonable person to believe that hunting is prohibited on the land, except for "Safety Zone" signs. Children under 15 never need a license to fish.

### Military Personnel

Any resident of Vermont who is serving on active duty in the armed forces of the United States or is performing, or is under orders to perform, a homeland defense or stateside contingency operation for a period of 120 or more consecutive days may obtain at no cost a hunting or fishing license or combination hunting and fishing license.

A person who obtains a license under this provision may keep the license until it expires, whether or not the person continues to serve in the armed forces.


A nonresident member of the armed forces of the United States who is on active duty and stationed at a military, air or naval post, station or base within Vermont may buy a license to hunt or fish at the resident fee.

# Any questions on eligibility for military licenses?

Call (802) 828-1190 or email fwlicensing@vermont.gov or send to:

Vermont Fish & Wildlife Department Attn: Licensing 1 National Life Drive, Dewey Building Montpelier, VT 05620-3208





### **Permanent Licenses**

Any Vermont resident who is 66 or older may apply for and purchase a permanent license on our website, at an authorized license agent, at our district offices, or by mail.

If a permanent license holder wishes to hunt for more than one archery deer, he/she must purchase additional archery licenses. If waterfowl hunting, he/she must also purchase state and federal duck stamps and register with H.I.P. each year.

Permanent licenses do not include duck stamps or entries into the moose and antler-less lotteries or permits.

# Permanent Disability Licenses

A legally blind person who is a Vermont resident may apply for a free permanent fishing license. Information is available from the Fish & Wildlife office or www.vtfishandwildlife.com.

A Vermont resident who is paraplegic or who is certified by a physician to have permanent severe physical mobility disability may receive a free permanent fishing, hunting, or combination license, if qualified, with the proper proof of disability.

"Paraplegic" is a person with permanent paralysis of the lower half of the body with involvement or loss of both legs. A Statement of Disability form is available from the office or our website.

A Vermont resident who is a veteran of the armed forces of the United States and who is 60 percent disabled due to a service-connected disability may receive a free fishing or combination license, if qualified, upon presentation of a certificate issued by the Department of Veterans Affairs so certified by *Title 10 V.S.A. Section 4255*.

To see if you qualify for the license, call Licensing at (802) 828-1190. If you meet the requirements, you will need to present a copy of your VA documentation listing your service-connected disability rating. You can obtain a copy of this documentation from *benefits.va.gov/benefits*. If you qualify for a combination license, you will also receive turkey and muzzleloader deer licenses. If you qualify for an archery license, you will receive one.

Permanent licenses do not include duck stamps or entries into the moose and antlerless lotteries or permits.

### **Lifetime Licenses**

A resident or nonresident lifetime fishing, hunting, or combination fishing and hunting license may be obtained from the Fish & Wildlife Department. Applications are available on our website or from the office. Fees are as follows:

- for children < 1 year old = 8x current adult license price;
- for children 1–15 years old = 16x current adult license price;
- for adults 16–24 years old = 31x current adult license price;
- for adults 25–64 years old = 26x current adult license price.

### Lifetime and Permanent License Renewal

If you intend to hunt, fish, or trap this year, you must update by reprinting your lifetime, permanent disability or permanent license regardless of whether or not you used your tags. This statutory requirement has been put in place to allow the department to collect accurate harvest and licensing information for lifetime licenses. There is no penalty for the failure to renew.

This updated license will include current year tags. You may update your license at no cost online at www.vtfishandwildlife.com. If you are unable to go online, you can call (802) 828-1190 or go to any authorized license agent or Fish & Wildlife office. A license agent may charge you up to \$1.50 for a reprint.

# Requirements for Hunting, Combination Hunting and Fishing, Archery, and Trapping Licenses

An applicant for a hunting, combination hunting and fishing, archery, or trapping license must present either

- A previous or current hunting, combination, archery, or trapping license from Vermont or any state or Canadian province; or
- A certificate or a letter of proof showing satisfactory completion of an approved hunter safety, archery, or trapping education course from Vermont or any other state or province; or
- A signed affidavit attesting to having a prior hunting, combination, archery, or trapping license from Vermont or any other state or province.



508-951-9991

capt.meltrue@gmail.com • www.captainmeltrue.com

A person under age 16 must have his or her parent or quardian sign to obtain a hunting license.

NOTE: Federal firearms laws, found at 18 U.S.C. Sect. 922, prohibit certain individuals, including those convicted of felonies or any domestic violence offense, those subject to a final relief from abuse order, and unlawful users of controlled substances, from possessing centerfire and rimfire firearms. For a complete list of prohibitions, contact the Bureau of Alcohol, Tobacco, Firearms, and Explosives at (802) 865-4020.

#### **State Border Requirements**

A person with a resident Vermont fishing license may take fish anywhere in the Connecticut River, subject to the regulations of Vermont and New Hampshire. Hunting licenses for residents and nonresidents are only valid to the New Hampshire state boundary, which is the low-water mark on the Vermont side of the Connecticut River. For Lake Champlain fishing license information, see Lake Champlain Regulations, page 54.


#### **License Revocation**

10 V.S.A. Sect. 4502 — the "Uniform Point System" • provides that hunting, fishing, and trapping

licenses will be revoked based on the number of points received when a person is convicted of violating a fish or wildlife law.

#### Suspensions

- For 10 to 14 points accumulated in five years: one-year suspension.
- For 15 to 19 points accumulated in five years: two-year suspension.
- For 20 points or more accumulated in five years: three-year suspension.
- Conviction of carelessly or negligently wounding a person by gunshot, or manslaughter by the careless and negligent use of firearms, will, by statute, revoke the hunting license privilege or the right to obtain such license for five years.
- It is illegal to hunt, fish, or trap while a license or right to obtain a license is under suspension in Vermont or any other state that is a member of the Interstate Wildlife Violator Compact.
- Landowners may not hunt, fish, or trap on their land if their license is suspended.
- Fine: up to \$2,000 and additional suspension period.
- Remedial Course: A person whose license is revoked with 15 or more points accumulated



in five years must successfully complete a remedial course designed to teach hunters, trappers, and anglers correct legal and ethical behavior while hunting, trapping, and fishing.

Suspension Per Family Court Orders: Vermont hunting, fishing, and trapping licenses and permits may be suspended for failure to comply with child support orders of the Family Court. 15 V.S.A. Sect. 798(b).



# MEAT COOLER

- Save \$1,000s by building your own walk-in cooler
- Cool a well insulated room down to 34 degrees with a CoolBot and window air conditioner
- Perfect for meat curing and aging
- Over 100,000 units sold in 70 different countries

Go to eregulations.com/coolbot to savě \$20 on your order!



- · 20 year security retirement
- 80% State paid medical premium
- Dental Plan at no cost for employees and their families
- Flexible Spending healthcare and childcare reimbursement accounts
- Two ways to save for your retirement: A State defined benefit pension plan and a deferred compensation 457(b) plan
- Work/Life balance: 11 paid holidays each year and a generous leave plan; many jobs also allow for a flexible schedule.
- · Low-cost group life insurance
- Tuition Reimbursement/ Free degree programs with CCV
- Incentive-based Wellness Program
- Qualified Employer for Public Service Student Loan Forgiveness Program



### Scan to Apply!

Find us on Facebook: @VTCorrections Email us at: AHS.DOCRecruit@vermont.gov

# **General Regulations and Definitions**



"Take" and "Taking": This means pursuing, shooting, hunting, killing, capturing, trapping, disturbing, harrying, worrying, wounding, snaring, or netting fish, birds, or other animals. It includes placing, setting, drawing, or using any net or other device commonly used to take fish or wild animals, whether they result in taking or not. It includes every attempt to take and every act of assistance to another person in taking or attempting to take fish or wild animals.

Camping and Trespass: It is illegal to park, drive, or camp on another person's land without permission of the landowner. You must immediately leave the property when the landowner requests it, whether the property is posted or not. Roadside or public highway turnouts are not legal for overnight camping.

**Importation of Wildlife:** It is illegal to bring live wild mammals, birds, amphibians, reptiles, or fish into Vermont without previously obtaining an importation permit from the Fish & Wildlife Department.

Interfering With Hunters, Anglers, and Trappers: It is illegal to intentionally interfere with someone who is lawfully taking fish or wild animals, or to disrupt the taking of any fish or wild animal by harassing or disturbing the fish or animal.

**Interstate Highways:** No one may legally travel on foot within the right-of-way or cross-boundary fences along interstate highways. Rest areas and pullouts are NOT access areas for hunting,

fishing, or entering on adjacent lands unless posted as such.

**Private Roads and Lands:** Vermont law prohibits obstructing private driveways, barways, or gateways with motor vehicles. People shall not drive over private lands or enter these lands for the purpose of camping without the permission of the landowner.

**Season Dates:** All season dates in this book are inclusive.

**Violators:** A person who drives, transports, scouts, counsels, or otherwise aids another person in a violation, or who knowingly possesses, consumes, or otherwise shares in the proceeds of such a violation by receiving or possessing fish or wild animals, or any parts thereof, shall be punished as a principal.

Damage to Fish & Wildlife Property: A person who damages or destroys a wildlife facsimile (decoy) owned by the Fish & Wildlife Department shall pay restitution for its replacement or repair. Whoever intentionally or recklessly damages, injures, interferes with, or destroys any property, real or personal, belonging to or controlled by the state for fish, game, or wildlife purposes shall be fined not more than \$2,500 and pay restitution to repair or replace the damaged property.

# Reimbursement for Illegally Taken Fish or Wildlife

In addition to any court penalties, anyone convicted of illegally taking, destroying, or possessing wild animals must pay, as restitution, into the fish and wildlife fund no more than the following amounts:

Big Game	\$2,000.00
<b>Endangered Threatened</b>	
Species (T10, 5401)	\$2,000.00
Small Game	\$500.00
Fish	\$50.00

# Threatened and Endangered Species

Anyone who takes or injures a Vermont Threatened or Endangered Species is subject to either civil enforcement or criminal prosecution for a big game violation. Criminal penalties include up to 60 days incarceration, a \$500 to \$2,000 fine, a \$2,000 payment to the fish and wildlife fund, and restitution costs. Agency civil enforcement penalties are capped at \$42,500 for a single violation. The complete list of threatened and endangered species is available on the Fish & Wildlife website (<a href="https://www.vtfishandwildlife.com">www.vtfishandwildlife.com</a>). The list includes lake sturgeon, channel darter, eastern

sand darter, stonecat, timber rattlesnake, spruce grouse, beach heather, great laurel, Canada lynx, marten, little brown bat, and Indiana bat. Federal penalties also may apply.

# Posted Property Under Fish & Wildlife Law

Hunting, fishing, or trapping on properly posted land is illegal without **written permission**. This includes land posted for hunting, fishing, or trapping **by permission only**. Properly posted land will have records filed with the town clerk and the Fish & Wildlife Department. See *Title 10, V.S.A., Sections 5201 to 5206*.

Whether the property is posted or not, a hunter or angler shall show their license if requested by the landowner.

It is illegal to damage or remove posters prohibiting hunting, fishing, or trapping.

A person must leave the land immediately on demand of the owner, whether the land is posted or not.

# Posting and By Permission Only Signs

A landowner, or a person having the exclusive right to take fish or wild animals on land or the waters thereon may maintain signs stating that hunting, fishing, or trapping, or any combination of the three is **prohibited** or **by permission only.** 

See 10 V.S.A. Appendix Sect. 14 for fish stocking requirements to post against fishing.

**Permission Only signs** shall state the owner's name and a method by which to contact the owner or a person authorized to provide permission to hunt, fish, or trap on the property.

#### **Posting and Permission Only Signs**

- The owner or person posting the land shall annually record the posting at the town clerk's office for a fee of \$5.00.
- Signs must be not less than 8½ inches by 11 inches.
- Lettering and background on the signs must be of contrasting colors.
- Signs must be maintained at all times and dated each year.
- Signs must be erected on or near all boundaries, at each corner, and not over 400 feet apart.
- Signs shall not be considered void if other language is added, as long as a reasonable person would understand that hunting, fishing, or trapping are prohibited.

**Safety Zone:** A property owner may establish a 500-foot Safety Zone around an occupied dwelling, residence, barn, stable, or other building with signs provided by the Fish & Wildlife Department. These signs shall be placed at each corner of the Safety Zone and no more than 200 feet apart. Shooting is prohibited in the Safety

Zone, and no wild animal may be taken within it without permission from the owner.

# Sale or Purchase of Fish and Game

Sale and Purchase of Fish: A person shall not buy or sell a salmon, trout, lake trout, walleye, northern pike, muskellunge, black bass, or other fish specified by regulation, taken in this state, or imported from another state or country where sale of such fish is prohibited, except such fish reared in licensed propagation farms within the state. No person shall buy fish for resale without a Fish Buyer Permit issued by the commissioner.

**Game Suppers:** Game suppers may be held at any time by a church, volunteer fire department, fish and game club, or other nonprofit organization with a permit issued by a state game warden.

Wild animals and fish legally taken in this state, or another state or country, may be transported and sold as part of a game supper authorized by permit. Big game provided by the Fish & Wildlife Department may also be sold at such suppers. Migratory waterfowl, cottontail rabbits, snowshoe hare, and anadromous salmon may not be sold. Permits for game suppers must state the name of the organization holding the supper, as well as the date and location of the supper. A permit needs to be applied for at least 10 days before the date of the supper. Contact the Law Enforcement Division of the Fish & Wildlife Department for a permit application.

# Transportation of Fish or Game

Transportation of fish or game is only permitted in the presence of the person who took that fish or game. A person shall not transport fish or game

- Taken by someone else unless the person who took the fish or game accompanies it;
- · During closed season for that fish or game;
- If it exceeds the number or limit of fish or game that may legally be taken in a day.

However, a person traveling on land between a temporary abode, such as a hunting camp, and his or her home may transport in one day the number of fish or game that may legally be taken in two days.

While on the waters of the state, a person may not transport more than one day's limit of fish unless the fish is frozen, processed, and packaged for storage.

# Public Use of Fish & Wildlife Lands

Vermont Fish & Wildlife owns 100 Wildlife Management Areas (WMAs), two conserva-

tion camps, five fish culture stations, and other conservation lands totaling more than 130,000 acres throughout Vermont. WMAs were created for the conservation of fish, wild-life, and their habitats, and to provide people with opportunities to enjoy these resources through fish- and wildlife-based outdoor activities such as fishing, hunting, trapping, and wildlife viewing and photography. Wildlife Management Area maps are available at <a href="https://www.vtfishandwildlife.com">www.vtfishandwildlife.com</a> or at Vermont Fish & Wildlife District Offices.

#### **Definitions**

**Commercial activity** means any activity or service that produces income for any person, group, business, or entity, including any activity or service by any nonprofit entity where a fee is required or requested.

**Emergency situation** means an unintended or unforeseen situation that poses a risk to health or life of a person or animal.

#### **Authorized Activities**

- A. Hunting, fishing, trapping, target shooting at designated shooting ranges, and associated activities in accordance with all applicable Vermont Fish & Wildlife laws and regulations (where WMA maps are referred to below, go to www.vtfishandwildlife.com for more information);
- B. Fish and wildlife viewing and photography;
   C. Boating, including launching and landing, for fish- and wildlife-based activities where not
- fish- and wildlife-based activities where not otherwise prohibited by any other relevant regulations or statutes;
- D. Dispersed, wildlife-based pedestrian activities, including walking, snowshoeing, swimming, cross-country skiing, and collection of shed antlers;
- E. Noncommercial picking of berries, nuts, fungi, and other wild edibles except ginseng;
- F. Guiding for purposes of fishing, hunting, and trapping;
- G. Camping for purposes of hunting, fishing, or trapping:
  - Nonprimitive camping with a portable shelter equipped with a self-contained, portable, sanitary toilet on sites designated by the department for this purpose, for no more than 16 days during the periods of May 1–31 and Sept. 1–Dec. 15; see WMA maps for designated campsite locations.
  - Primitive camping (occupying a site in a natural environment with no developed facilities, leaving the site in its original condition so there is no or minimal evidence of human visitation) on the following WMAs for no more than three consecutive nights; campsites must be at least 200 feet from any waterbody, property line, or road within the following WMAs: Arthur Davis, Atherton Meadows (not allowed south or east of Route 100), Bald Hill, Bill Sladyk, Birdseye, Buck Lake (not allowed June, July, August), Calendar Brook, Clover Hill, East Hill (not

allowed on Hunting Rights Only parcels), Hawks Mountain, Les Newell, Middlesex, Middlesex Notch, Pine Mountain, Plymsbury, Podunk, Pomainville (not allowed west of Route 7), Riley Bostwick, Roaring Brook (allowed only on WMA contiguous with Vernon Town Forest; not allowed on private inholdings and Hunting Rights Only parcels), Roy Mountain, Steam Mill Brook (not allowed on Flagg Pond parcel), Victory Basin, Washington, West Fairlee, West Mountain, Whipple Hollow, Whipstock Hill, White River (not allowed east of the White River), Wild Branch, Willoughby Falls WMA (allowed only on main parcel in area not mapped as wetland, west of Tarbox Hill Rd and east of Interstate 91), Worcester Woods.

#### **Prohibited Activities**

- The operation of any ATV, UTV, or any wheeled or tracked motorized vehicle not registered for public highway use, except as provided under special permit from the commissioner issued in accordance with Vermont law and the Americans With Disabilities Act;
- Use of motorized vehicles, except on roads specifically designated for such use (see WMA maps);

- Snowmobiling, except as approved by the department and on designated corridors (see WMA maps);
- Horseback riding, dog sledding, nonmotorized cycle riding, or use of motorized vehicles, except on designated corridors (see WMA maps);
- Draft and pack animals, except for retrieval of legally harvested moose, deer, and black bear during the respective hunting season(s);
- Commercial activities, except for guiding for purposes of fishing, hunting, and trapping, or wildlife viewing;
- · Artifact or fossil collection;
- Fires, except in emergency situations, or for nonprimitive and primitive camping as specified in this rule;
- Abandoning or disposing of any animal carcass, or their parts, except that portions of fish or game legally harvested on the property may be deposited on site during routine field processing for preservation and transport, or parts used in conjunction with legal trapping;
- Construction or placement of temporary or permanent structures, except for tree stands and ground blinds as specified for use on state Wildlife Management Areas under General Hunting Information, and duck blinds

- as specified under the **Game Bird Hunting** section of the Hunting/Trapping Guide;
- Collection of plants, trees, evergreen brush, or limbs, except wild edibles when allowed under of this rule;
- Use of any fireworks or pyrotechnic devices, except signal flares in an emergency situation;
- Feeding or baiting of wildlife, except if otherwise authorized by law;
- Taking of fish from a fish culture station, except during special events established by the department, including, but not limited to, fishing derbies, clinics, and educational events:
- Entering within 500 feet of any building or other associated infrastructure that is associated with a department fish culture station or conservation camp during times of the day other than those times posted for public use;
- Parking of vehicles, except while engaged in an authorized activity;
- All other activities not specifically authorized by this rule, or authorized in writing by the commissioner, including, but not limited to, para-sailing, hang gliding, recreational rock climbing, and geocaching.



# **THANK YOU!**

Anglers help keep woods connected and wildlife thriving with a Vermont Habitat Stamp. We put these funds to work conserving public land, maintaining public access, and restoring crucial wildlife habitat across the state.



Get the 2024 Vermont Habitat Stamp today at vtfishandwildlife.com





A sleep-away camp exploring the natural world:
Basic Weeks for kids 12-14
(Advanced Weeks for Basic Week graduates)

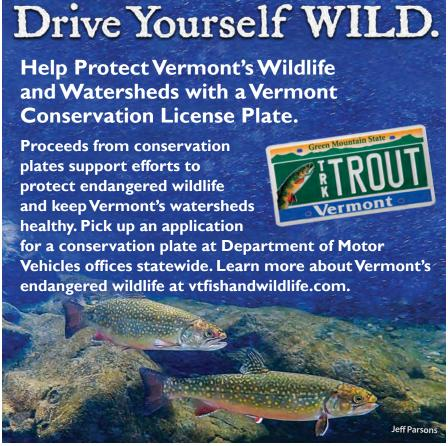




Please ask about financial assistance for registration fees: 802-522-2925







# General Requirements, Definitions, and Prohibitions



### **Fishing Licenses**

Anyone fishing, in possession of, or transporting fish taken in Vermont waters or the Vermont/New Hampshire waters of the Connecticut River must be properly licensed and must carry the license on his/her person. The license must be shown on demand of a state game warden or other enforcement officer, or at the request of the owner of the land on which he/she is fishing.

See Table 3 (page 56) for specific Connecticut River fishing license requirements.

See Lake Champlain Regulations for reciprocal license information, page 54.

# Shooting by Bow and Arrow or Spear Gun or Spearing

A person is required to hold a hunting or combination license to take fish by hand-held spear, spear gun, or shooting. A person is required to hold a fishing or combination license to take fish by bow or crossbow except on Lake Champlain between March 25th to May 25. During that period on Lake Champlain a person is required to hold a hunting or combination license to take northern pike and pickerel by bow or crossbow (10 V.S.A. § 4252).

A person who takes a fish by hand-held spear, spear gun, bow or crossbow with line attached to arrow, in accordance with 10 V.S.A. App § 122, shall keep the fish in his or her possession until the fish is permanently removed from waters of the state and used or disposed of properly.

**Hand-Held Spear:** A manually powered spear used from above the water's surface.

**Spear Gun:** A pneumatic or rubber band-powered device, with a line not to exceed 20 feet attached to a spear, used from below the water's surface. Spear guns shall be loaded and discharged only beneath the surface of the water and shall be used while snorkeling/free diving only. Spearing while scuba diving is not permitted.

# **Fishing Methods**

#### Angler

Any person engaged in the take or attempted take of fish, by any method.

#### **Open-Water Fishing**

Fishing by means of hook and line in hand or attached to a rod or other device in open water, or fishing by casting or trolling baited hooks, artificial flies, or lures is considered open-water fishing. A person may take fish only by using not more than two lines of which he or she has immediate control. Each line may not have more than two baited hooks or three artificial flies or two lures with or without bait.

#### Ice Fishing

Ice fishing is fishing by means of hook and line in hand or attached to a rod, tip-up, jack, or bob, where the angler is fishing through a

hole in the ice, from the ice, or on an object supported by the ice. Fishing by casting or trolling baited hooks, artificial flies, or lures shall not be considered ice fishing. A person may take fish only by using not more than eight lines, except on Lake Champlain where no more than fifteen lines may be used. He or she must have immediate control over all lines. Each line may not have more than two baited hooks or three artificial flies or two lures with or without bait. Six lines are allowed on the Connecticut River.

#### **Catch and Release**

For species with defined harvest seasons, targeted catch and release (C&R) angling with immediate release can occur outside of harvest season, using artificial lures and flies except on those waters/areas that are closed to fishing.

### **Fishing Tools**

**Baited Hook:** A single shank hook with one, two, or three points that may be baited with natural or artificial bait or both.

**Downrigger:** A device used to deliver fishing lines to a desired depth, and when so used, not considered a fishing line.

**Fly:** A single pointed hook, dressed with feathers, hair, thread, tinsel, or any similar material wound on or about the hook to which no hooks, spinners, spoons, or similar devices have been added.

**Lure:** A man-made device designed to catch only one fish at a time, to include a spoon, plug, spinner, bait harness, tandem-hook streamer, or lead head jig.

**Planer Board:** A device used to deliver fishing lines to a desired location, and when so used, not considered a fishing line.

### **Seasons and Hours**

It is illegal to harvest fish of a species unless the season for that species is open on those waters. It is illegal to fish when no season is open in those waters, or if those waters are posted as closed by regulations of the Fish & Wildlife commissioner or board.

The legal fishing day is the 24-hour period beginning at 12:00 midnight and continuing until the next 12:00 midnight. During the open season, fish may be taken at any hour of the legal fishing day, except where a shorter legal fishing day is specified in the **General Fishing Regulations** and **Exceptions**, or where posted otherwise.

# **Free Fishing Days**

Vermont has two Free Fishing Days during which anyone, resident or nonresident, may fish without a license. Vermont's summer free fishing day occurs each year on the second Saturday in June. Vermont's winter free fishing day occurs each year on the last Saturday in January. All legal fishing methods and limits still apply.

### Limits

The daily limit refers to the number of fish legal to keep during the legal fishing day.

The possession limit is the number of fish caught on more than one legal fishing day that an angler or ice fisherman may have in his/her possession; equal to double the daily limit.

### **Cull Fish**

Carp, tench, rudd, shad (alewife and gizzard shad), and goldfish are considered to be "cull fish." Additional invasive/exotic fish species may be designated by the commissioner as "cull fish."

### **Immediate Control**

#### **Open-Water Fishing**

A person fishing by open-water fishing must have immediate control over his or her lines. Immediate control refers to such constant control as would enable an angler to respond without delay to a fish taking his or her bait, lure, or fly.

#### Ice Fishing

A person ice fishing shall, at all times, have immediate control over all lines they operate. A person ice fishing shall be able to visually observe lines they operate. Any line that indicates a fish shall be tended within 30 minutes.

# Fish Length Restrictions and Filleting Fish

Fish with a length restriction may be filleted or consumed on the water so long as the head, vertebrae, and tail are retained intact to enable determination of fish length. The length of a fish is considered the longest straight line and flat distance from the tip of the fish's snout to the tip of the longer lobe of its tail when the two lobes are forced together.

# **Foul Hooking**

Foul hooking (PROHIBITED) is hooking a fish in any other part of the body than the mouth with a hook or hooks, or manipulating hooks to hook a fish in a body part other than the mouth. A person fishing by open-water fishing or ice fishing shall not take any fish unless it is hooked in the mouth. Any fish not hooked in the mouth shall be immediately released without unnecessary injury.

# **Snagging**

Taking or attempting to take fish by snagging is PROHIBITED in all Vermont waters. Snagging shall mean the intentional hooking of a fish in a place other than the inside of the fish's mouth. No person shall pull, jerk, or otherwise purposefully and/or repeatedly manipulate a hook, or hooks and line, to snag or hook a fish in any method other than to entice a fish into taking, by mouth, a hook, lure, or fly. Repeated and/or exaggerated jerking or pulling of the fishing line and/or hooks in any attempt to snag fish, whether it results in physically snagging a fish or not, shall be prima-facie evidence that snagging has taken place. This shall not apply to the use of a gaff to land a fish that has been legally hooked.

# **Fish Stocking**

A person shall not introduce fish into any public waters without a permit from the Fish & Wildlife Department.

**Note:** Updated requirements for persons stocking fish into private ponds and public waters took effect in 2018. Permit requirements have changed. Please consult the Fish & Wildlife Department website <a href="https://www.vtfishandwildlife.com">www.vtfishandwildlife.com</a> for more information.

# **Fish Importation**

It is unlawful for any person to bring into the state any fish that will be introduced into any waters of the state without an importation permit from the Vermont Fish & Wildlife Department.

These importation permits also require that the fish come from a fish hatchery approved by the Vermont Fish & Wildlife Department.

The importation and possession of dead fish for personal consumption or taxidermy purposes is exempt from this regulation provided any associated waste products are disposed of to guard against the introduction of fish diseases to state waters. Acceptable disposal methods include

- Placement of all fish waste products in an approved state landfill;
- Incineration of all fish waste products;
- Burial of fish on private land only, no less than one hundred feet from any public water.

For more information, go to www.vtfishandwildlife.com.

### **Fishing Tournaments**

Fishing tournaments are contests in which anglers or ice fishermen pay a fee to enter and in which the entrants compete for a prize based on the quality, size, or number of fish they catch. In order for a person or organization to hold a fishing tournament on the waters of Vermont, a permit must first be obtained from the Vermont Fish & Wildlife in Essex Junction [call (802) 878-1564]. Where appropriate, a fishing tournament permit will contain a provision for live transport of fish by participants during the tournament. An angler may not enter a fish that was caught and confined to an enclosed area prior to the beginning of the tournament.

### **Fishing Houses**

A fishing house is a fishing shanty, bob house, smelt shanty, tent, or other structure designed to be placed on the ice of the waters of Vermont for fishing or to be occupied for other purposes. These houses must have the name and address of the owner permanently and legibly affixed in waterproof paint or rustproof tag in a clearly visible place near the entrance outside of the shanty.

Tents or portable shelters are considered to be fishing houses if used for ice fishing and must be labeled with the name and address of the owner.

A fishing house shall not be placed on the ice before November 20, and it shall be removed with its contents and any surrounding debris before the ice becomes unsafe or loses its ability to support the fishing house out of the water, or before the last Sunday in March, whichever comes first.

### Possession of Live Fish

No person shall have live fish in their possession that are transported in a manner that attempts to keep them alive when leaving waters of the state [10 V.S.A. Sect. 1251 (13)] except as follows:

The person has been issued a scientific collection permit by the commissioner;

- The person has been issued a fish transportation permit by the commissioner;
- The person has been issued a breeder/s permit or fish importation permit by the commissioner.

# Aquatic Nuisance Species

It is illegal to possess or transport an aquatic plant or aquatic plant part, zebra mussels, quagga mussels, rusty crayfish, Asian clam, spiny water flea, fishhook water flea, or other aquatic nuisance species to or from any Vermont waters on a vehicle, boat, personal watercraft, trailer, or other equipment.

# Obstruction to Fish Passage

People are prohibited from preventing the passing of fish in any stream or outlet or inlet of a natural or artificial pond on any public stream, by means of a rack, screen, weir, or other obstruction, unless authorized by the commissioner of Vermont Fish & Wildlife.

# State-Controlled Fishing Access Areas

#### **Definitions**

**Commercial Activity** is any activity or service that produces income to any entity or individual.

Nonprofit Charitable Organization means an entity organized and operated exclusively for exempt purposes set forth in section 501(c)(3) of the Internal Revenue Code.

**Picnicking** includes, but is not limited to, any activity that involves cooking, grilling, food preparation, and setup associated with eating (including setting blankets or tablecloths laid on the ground).

**Camping** includes any activity using a tent, camper, or motor home, or any activity involving preparation of an area for sleeping or any overnight sleeping.

**Group Use** is use actually or potentially involving 10 or more people or two or more vehicles at a time.

**Parking** is the leaving of motor vehicles or trailers unattended in an access area.

**Motor Vehicles** are all vehicles propelled or drawn by power other than muscle power.

**Vessel** means motorboats, boats, kayaks, canoes, and sailboats.

#### **Authorized Activities**

In order of priority:

- Open-water fishing, ice fishing, and the launching of any vessel to be used for fishing and parking of vehicles and trailers necessary for and contemporaneous with these purposes.
- The launching of inboard and outboard motorboats engaging in any activity, and parking of vehicles and trailers necessary for and contemporaneous with that purpose.
- Trapping, hunting, and parking of vehicles and boat trailers necessary for and contemporaneous with that purpose.
- Launching of all nonmotorized vessels not used for commercial purposes, and parking of vehicles and boat trailers necessary for and contemporaneous with that purpose. Users shall launch from the designated nonmotorized launch site when such a site is identified.
- ATVs and snowmobiles when being used solely for the purposes of ice fishing.
- 6. Permitted special uses.

#### **Prohibited Activities**

- Discarding of bottles, glass, cans, paper, junk, litter, food, or any other garbage or trash.
- Discarding of dead fish, wildlife, or portions thereof.
- Washing or cleaning of vehicles and equipment other than for the purpose of removing aquatic plants and organisms.
- Washing or cleaning of fish or wildlife.
- Camping.
- Picnicking.
- · Making or maintaining fire of any kind.
- Water skiing.
- Swimming.
- Use of snowmobiles and ATVs, except for those being utilized solely for the purpose of ice fishing.
- Parking of vehicles and or trailers while the vehicle owner or user is not present at the access area or on the adjacent public waters except as otherwise permitted by the commissioner.
- Storage of vehicles and or trailers or placing of vehicles or trailers for sale.
- Withdrawal of water except as authorized under Authorized Users listed below.
- Parking in excess of 72 consecutive hours except that the commissioner may issue permits for longer parking when the commissioner determines that there will be no adverse impact on authorized uses found in Authorized Activities.
- Commercial activity except as authorized by Limited Commercial Activity described below.
- Activity that interferes with a priority use, such as, but not limited to, the mooring or beaching of boats, using the ramp to rig a boat or boats thus obstructing use of the ramp, and the storing of boats or trailers at an access area.
- Group use not specifically authorized by the commissioner.

- Launching and recovery of sailboards, rafts, snow kites, and the parking of vehicles and trailers supporting these activities.
- All other activity that is not specifically permitted by this rule, unless specifically authorized by the commissioner.

#### **Authorized Users**

- Any person who is engaged in any authorized activity.
- Any group that has received approval for group use in accordance with this rule.
- Fire departments that have executed a Memorandum of Agreement (MOA) with the commissioner for the installation and use of a dry hydrant. And then, only in accordance with their MOA. Fire departments may also use access areas without dry hydrants as emergency water sources to fight fires and will notify the local warden as soon as practicably possible.
- Individuals participating in a fishing tournament permitted under 10 V.S.A. §4613.

#### **Limited Commercial Activity**

Commercial activity at fishing access areas is limited to entities and persons taking part in activities authorized by Authorized Activities 1, 2, and 3.

#### **Special Permits**

The commissioner may authorize special permits for entities or persons to use an access area for group use when the commissioner determines that there will be no adverse impact on authorized priority uses.

The commissioner may authorize the use of access areas by an educational institution or a nonprofit charitable organization conducting a fundraising event of limited duration, provided that the event will not conflict with a priority use of the access area.

Special permits shall not be issued and may be revoked immediately for activities that substantially interfere with authorized uses.

Permit fees shall be in accordance with the schedule of fees established under 10 V.S.A. §4132(e).

#### Speed Limit

The maximum speed on access areas shall be 15 miles per hour.

### Littering

A person shall not leave trash on the ice, in the water, or on the shore or stream bank.

### **Lead Sinkers**

It is illegal to sell, offer for sale, or use a lead sinker in Vermont. "Sinker" means any device that weighs one-half ounce or less and is attached to a fishing line for the purpose of sinking the line, and does not include other lead fishing-related items such as weighted fly line, lead-core fishing line, downrigger cannonballs, weighted flies, lures, spoons, or jig heads.

#### LAKE CHAMPLAIN

# Lake Sturgeon: Lake Champlain's Living Fossil





ake sturgeon are one of Vermont's most fascinating fish and have existed as a species for over 150 million years! These prehistoric living dinosaurs are relics of another era with many features that make them easy to identify and hard to confuse with other species. First distinction — their size! Adult lake sturgeon will regularly reach three to five feet in length and some can grow up to 8 feet long and weigh over 300 pounds. In Lake Champlain, department biologists have measured lake sturgeon that were just shy of 7 feet and 160 pounds!

Much like catfish, lake sturgeon have whisker-like barbels they use to feel for food. They spend much of their time in relatively shallow water cruising over soft lake bottoms searching for food items such as insect larvae, worms, leeches, crayfish, snails, and clams. A lake sturgeon's tube-like mouth is set far back on the underside of its head and is thrust out to yacuum food off the bottom.

Sturgeon were commonly observed in the lake until the 1940's and 50's. Unfortunately, over-fishing, habitat loss in the rivers that were used as spawning and nursery grounds, and the introduction of non-native species caused their numbers to plummet, ultimately leading to their listing as an Endangered Species under Vermont Law.

Because they are a Vermont-listed Endangered Species, it is illegal to target, harass, or disturb lake sturgeon. To help protect the lake sturgeon population, anglers should be especially cautious when fishing in areas where lake sturgeon may be present, such as in spawning rivers in the spring. Consider using these tactics to reduce the risk of a lake sturgeon being caught and harmed:

- Use barbless hooks if fishing with live bait
- Avoid fishing bait on the bottom in deep pools
- Stop fishing and move to a different location if a lake sturgeon is caught
- Never remove a sturgeon from the water
- Report any violations you see to a Game Warden

Following these tips will help lake sturgeon populations recover to a point where these fascinating and unique fish are no longer endangered!

For more info on Lake Champlain sturgeon restoration, check out our Lake Champlain Lake Sturgeon Recovery Plan at vtfishandwildlife.com.

#### HELPFUL TIPS

# **Seasonally Closed Waters**

The following lakes and ponds are hereby designated seasonally closed waters and shall be closed to all fishing except between Second Saturday in April through October 31.

Bald Hill Pond, Westmore
Beaver Pond, Holland
Beck Pond, Newark
Beebe Pond, Sunderland
Big Mud Pond, Mt. Tabor
Bourn Pond, Sunderland
Branch Pond, Sunderland
Cary Pond, Walden
Cow Mountain Pond, Granby
Duck Pond, Sutton
Forest Lake, Averill
Griffith Lake, Mt. Tabor
Holland Pond, Holland

Jobs Pond, Westmore

Lake Pleiad, Hancock
Levi Pond, Groton
Lewis Pond, Lewis
Little Rock Pond, Wallingford
Long Pond, Westmore
Marl Pond, Sutton
Martins Pond, Peacham
North Pond, Chittenden
Notch Pond, Ferdinand
Perch Pond (Zack Woods Pond), Hyde Park
Pigeon Pond, Groton
Red Mill Pond, Woodford
Silver Lake, Leicester
South America Pond, Ferdinand

South Pond, Marlboro
Spring Lake, Shrewsbury
Stannard Pond, Stannard
Sterling Pond, Cambridge
Stoughton Pond, Weathersfield
Stratton Pond, Stratton
Unknown Pond, Averys Gore
Unknown Pond, Ferdinand
Vail Pond, Sutton
Vernon Hatchery Pond, Vernon
West Mountain Pond, Maidstone
Wheeler Pond, Barton and Sutton
Zack Woods (Perch Pond), Hyde Park

**Rivers and Streams** - All rivers and streams are hereby designated seasonally closed waters. For species with defined harvest seasons, targeted catch and release angling with immediate release can occur outside of harvest season, using artificial lures and flies.

#### HELPFUL TIPS

# **Trophy Trout Streams**

Vermont offers some of the best trout fishing in the Northeast with wild brookies, rainbows and browns found in many streams having good habitat. But our Trophy Trout Program kicks it up a notch. Anglers looking to hook into a big lunker should give one of our trophy trout streams a try. Thousands of two-year-old brookies, rainbows and browns, some more than 18 inches long, are stocked each spring and are just waiting for your cast.

#### Here's where you can find them:

- Black River along Rt. 131 in Weathersfield and Cavendish —
  From Downers covered bridge upstream approximately 4 miles
  to the next bridge (the Howard Hill Bridge) across the river.
- Deerfield River in Searsburg From the downstream edge
  of the East Branch Trailhead Bridge in Searsburg upstream
  4 miles to the downstream edge of the bridge on Somerset
  Road near the junction with Forest Road 71 in Searsburg.
- East Creek in Rutland City From the confluence with Otter Creek upstream approximately 2.7 miles to the top of the Patch Dam in Rutland City.
- Lamoille River in Fairfax From the downstream edge of the bridge on Route 104 in the Village of Fairfax upstream approximately 1.6 miles to the top of the Fairfax Falls Dam in Fairfax.
- Little River in Waterbury From the confluence with Winooski River in Waterbury upstream to the top of the Waterbury Reservoir Dam in Waterbury.

- Missisquoi River in Enosburg and Sheldon From the downstream edge of Kane Road (TH-3) bridge upstream approximately 5.7 miles to the top of the Enosburg Falls Dam in Enosburg Falls.
- Otter Creek in Danby and Mt. Tabor From the Vermont Railway Bridge north of the fishing access upstream approximately 2 miles to the Danby-Mt. Tabor Forest Rd. Bridge (Forest Road # 10).
- Passumpsic River in the Village of St. Johnsbury From the top of the Gage Dam in St. Johnsbury upstream approximately 2.4 miles to the top of the Arnold Falls Dam.
- Moose River in St. Johnsbury From the confluence with the Passumpsic River upstream approximately 350 feet to the downstream edge of the Concord Avenue bridge in the Village of St. Johnsbury.
- Walloomsac River in Shaftsbury and Bennington From the Vermont/New York border in Shaftsbury upstream to the top of the former Vermont Tissue Plant Dam (downstream of Murphy Road) in Bennington.
- Winooski River in Duxbury and Waterbury From the top
  of the Bolton Dam in Duxbury and Waterbury upstream to the
  Route 2 Bridge (east side of Waterbury Village).

These stream sections are open to trout harvest from the second Saturday in April through October 31 with a daily limit of 2 trout. Catch and release angling using artificial flies and lures is allowed year-round.

# **Baitfish Use and Restrictions**



If you use live baitfish in Vermont you need to follow our baitfish regulations by keeping a receipt, making sure not to transport your baitfish illegally, and displaying a current Wild Baitfish Endorsement if you harvest your own bait. Full details on Vermont's baitfish regulations are available on the department's website. If you have questions that this FAQ does not answer, play it safe and check online before moving baitfish between waterbodies. Our fisheries will thank you!

# Why Do We Have Baitfish Regulations?

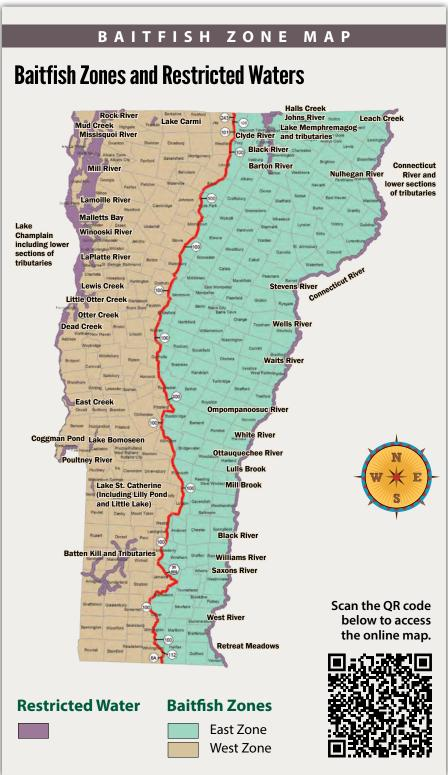
- Baitfish regulations reduce the risk of spreading invasive species or diseases while fishing with live bait
- These regulations cover the purchase, commercial harvest and personal harvest of baitfish. For more information on the commercial harvest of baitfish visit vtfishandwildlife.com.

# Where Do the Baitfish Regulations Apply?

- Vermont is divided into an Eastern Zone and a Western Zone
- You may purchase or harvest baitfish and use them in multiple waterbodies within the same zone

# Why Are Some Waterbodies Restricted?

- Restricted waterbodies have one or more invasive species in them and may be a higher risk for having fish diseases
- Baitfish used or harvested in these waterbodies may NOT be transported to or used in a different waterbody



### **Restricted Waters**

- Connecticut River (R-CT) defined as all waters of the river including the bays, setbacks, and tributaries, only to the first highway bridge crossing said tributaries on the Vermont side. Also including the following tributaries to the following boundaries:
  - Ottauquechee River to the top of the North Hartland Dam in the town of Hartland
  - West River to the Interstate 91 highway bridge in the town of Brattleboro
    - » Including Retreat Meadows, Brattleboro
- Lake Champlain (R-LC) (see 10 App. \$122 Section 7.0) including setbacks at the same level and tributaries to the following boundaries:
  - Dead Creek to Panton Road bridge in Panton
  - East Creek to the falls in Orwell (downstream of Mount Independence Road)
  - Lamoille River to the top of the first dam (Peterson Dam) in Milton
  - LaPlatte River to the falls in Shelburne (under Falls Road bridge)
  - Lewis Creek to falls in North Ferrisburgh (just upstream of Old Hollow Road)
  - Little Otter Creek to falls in Ferrisburgh Center (downstream of Little Chicago Road)

- Malletts Creek to the first falls upstream of Roosevelt Highway (US 2 and US 7) in Colchester
- Mill River in Georgia to the falls in Georgia (just upstream of Georgia Shore Road bridge)
- Missisquoi River to the top of Swanton
   Dam in the Village of Swanton
- Mud Creek to the dam in Alburg (just upstream of Route 78 bridge)
- Otter Creek to the top of the dam in the city of Vergennes
- Poultney River to Central Vermont Power Dam at Carver Falls in West Haven
  - » Including Coggman Pond, West Haven
- Rock River to the first Canadian border crossing
- Winooski River to the Winooski One hydropower dam west of Main Street (US 7) in Winooski and Burlington
- Lake Bomoseen (R)
- Lake Carmi (R) including the outflow to the top of Mill Pond Dam in the town of Franklin
- Lake Memphremagog (R–M) including the following tributaries:
  - Clyde River to the top of the abandoned Mill Dam immediately upstream of the Number 1, 2, 3 hydroelectric powerhouse in Newport City

- Barton River to the downstream side of the US Route 5 bridge southernmost and closest to the village of Barton
- Johns River to the downstream edge of the bridge on Beebe Road (TH #3) in the town of Derby
- Halls Creek to the headwaters
- Black River to the top of the falls at Old Harmon Mill in the town of Coventry
- Lake St. Catherine (R) Including Lilly Pond and Little Lake
- Batten Kill (R–BK) and its associated tributaries including but not limited to:
  - Bourn Brook
  - Bromley Brook
  - Chunks Brook
  - Dry Brook
  - Green River
  - Lye Brook
  - Mad Tom Brook
  - Mill Brook
  - Roaring Branch
- Warm Brook
- West Branch Batten Kill
- White Creek



### How to Use Purchased Baitfish

# Buying Baitfish?

Where do you want to fish?

#### **Restricted Water**

- Purchase baitfish from a shop authorized to sell in the specific Restricted Water you want to fish, a shop authorized to sell in the zone that includes the Restricted Water, or a statewide shop
- If your receipt lists a specific zone, you may use your baitfish in a Restricted Water that is within that
  zone but you MAY NOT transport the baitfish away from that Restricted Water
- If your receipt lists a specific Restricted Water, you may ONLY use those baitfish on that waterbody but MAY transport the baitfish on and off the water

#### **Eastern Zone**

- Purchase baitfish at a shop authorized to sell baitfish in the Eastern Zone or statewide
- · You can use and transport your baitfish between any non-Restricted Waterbodies in the Eastern Zone

#### **Western Zone**

- · Purchase baitfish at a shop authorized to sell baitfish in the Western Zone or statewide
- · You can use and transport your baitfish between any non-Restricted Waterbodies in the Western Zone

**Carry your receipt with you.** Your receipt is valid for 10 days after purchase.

#### CARRYING YOUR RECEIPT

# Why Do I Need a Receipt if I Purchase Baitfish?

- The receipt will indicate where you can use your baitfish, which can be sold for use in either Zone or for use in specific Restricted Waters.
- If you purchase baitfish for use on a Restricted Water like Lake Champlain, your receipt will indicate that this is the only waterbody the bait can be used on, but having the receipt will allow you to take the bait off the lake at the end of your fishing trip.
- If you buy baitfish for a specific Zone and then use them on a Restricted Waterbody you may not transport that baitfish off the Restricted Waterbody or use them in another waterbody.
- Your receipt is valid for 10 days after purchase. After that time you may no longer use any baitfish purchased under that receipt.



### How to Use Harvested Baitfish

# Harvesting Wild Baitfish?

Where do you want to harvest baitfish?

#### **Restricted Water**

• Baitfish harvested from a Restricted Water MAY NOT be transported away from the waterbody, even to use it on the same Restricted Water on another day

#### **Eastern Zone**

- Baitfish harvested in the Eastern Zone can be used in any waterbody in that zone OR in a Restricted Water in that zone
- Any baitfish used on a Restricted Water MAY NOT be transported off that waterbody

#### **Western Zone**

- Baitfish harvested in the Western Zone can be used in any waterbody in that zone OR in a Restricted Water in that zone
- Any baitfish used on a Restricted Water MAY NOT be transported off that waterbody

Prior to harvesting baitfish, you must take the Wild Baitfish Endorsement Quiz. When you pass the quiz, you may add the Wild Baitfish Endorsement to your fishing license.

#### AOUATIC SPECIES MONITORING

# **Identifying the Round Goby**



he invasive Round Goby has been found both in the Hudson River to the south and the Richelieu River to the north in Canada, spelling trouble for Lake Champlain's world class fisheries.

Round Gobies are small, sculpin-like fish native to Eurasia, where they feed on aquatic invertebrates and are prey for many fish species. In North America, however, they are a devastating invader.

When gobies invade a waterbody, they aggressively out-compete native fish like darters and sculpins. Gobies also carry diseases that can spread to fish, waterfowl, and shorebirds. Most worrisome for anglers, gobies are extremely effective at raiding the spawning grounds of native sportfish like smallmouth bass and lake trout. Some studies have shown that gobies can clear a smallmouth bass nest of eggs in just fifteen minutes. In addition to displacing native fish, carrying diseases, and preying on fish eggs, studies show that goby invasions may also

decrease bass populations over the long haul.

To prevent Round Gobies from invading Lake Champlain, make sure not to unintentionally help the fish navigate further up the Hudson: don't move live fish from one waterbody to another and thoroughly clean and dry watercraft. Know how to properly identify round gobies and let us know if a round goby is caught or collected in any Vermont water.

#### BAITFISH ENDORSEMENT

### Personal Harvest of Wild Baitfish



**Northern Redbelly Dace** 

Vermont's wild baitfish endorsement operates on a 3-year cycle, with the current endorsement covering 2023, 2024, and 2025. To receive your 2023–2025 endorsement please complete the free online certification course below.

#### I want to harvest and use my own wild caught baitfish. What do I need to know?

Any person who wants to use, sell, or transport personally harvested wild baitfish beyond the waterbody in which they were harvested must have a wild baitfish endorsement on their fishing/combination license. To obtain this FREE endorsement, anglers must successfully complete a wild baitfish certification course. The online course, provided at no charge, instructs anglers wanting to use wild harvested baitfish not only the legal requirements of personally harvesting baitfish but also the risks associated with moving baitfish and the potential to spread fish diseases and aquatic invasive species.

#### Why do I need a wild baitfish endorsement?

The FREE wild baitfish endorsement course educates anglers on risks associated with the movement and use of baitfish. Moving wild caught baitfish increases the risk of spreading fish diseases and aquatic invasive species that can cause large scale fish die-off's or alter our native food web. This can negatively affect the state's fisheries and impact Vermont's fishing economy and public welfare. When an angler catches and transports personally harvested wild baitfish to another waterbody, they must accept increased personal responsibility in slowing the spread of fish disease and aquatic invasive species by taking proper precautions. The wild baitfish endorsement is a means of educating anglers who want to catch and use personally harvested baitfish on the potential risks of moving baitfish to reduce the risk of spreading aquatic invasive species and fish diseases.

#### How do I get a wild baitfish endorsement?

In short here's what you need to do to get a FREE wild baitfish endorsement so you can catch and use your own wild baitfish.

- · Go to www.vtfishandwildlife.com/wild-baitfish to review the wild baitfish certification course materials and learn the rules and regulations regarding harvesting and moving personally harvested wild baitfish.
- Successfully complete the wild baitfish certification quiz to be eligible to receive a wild baitfish endorsement.
- Once you've successfully completed the certification, go online to www.vtfishandwildlife.com to update your fishing or combination license to include your wild baitfish endorsement. This endorsement is a free add-on that you must have on your license.
- · You're now ready to personally harvest and use wild baitfish! Be sure to have your fishing or combination license with your wild baitfish endorsement with you while you harvest, transport, or use personally harvested wild caught baitfish and be sure to follow all other pertinent baitfish rules.



To learn more and acquire your wild baitfish endorsement please visit: www.vtfishandwildlife.com/wild-baitfish.

STOP AQUATIC

Prevent the transport of nuisance species. Clean all recreational equipment. www.ProtectYourWaters.net

#### When you leave a body of water:

- Remove any visible mud, plants, fish or animals before transporting equipment.
- Eliminate water from equipment before transporting.
- · Clean and dry anything that comes into contact with water (boats, trailers, equipment, clothing, dogs, etc.).
- Never release plants, fish or animals into a body of water unless they came out of that body of water.

# Where the Fish Are

# **Champlain Valley**

LAKES AND PONDS	ACREAGE	ACCESS	BROOKTROUT	RAINBOW TROUT	BROWN TROUT	LAKETROUT	LANDLOCKED SALMON	RAINBOW SMELT	YELLOW PERCH	WALLEYE	NORTHERN PIKE	CHAIN PICKEREL	LARGEMOUTH BASS	SMALLMOUTH BASS	BULLHEAD	PANFISH	CRAPPIE	BURBOT
Arrowhead Mountain Lake	760	Ut							C	C	C	Р	Р	C	C	C	C	
Lake Carmi	1,402	St							C	C	C		Р	C	U	C	Р	
Cedar Lake (Monkton Pond)	123	St							C		C		C		Р	C	Р	
Lake Champlain	279,067	Xt		Р	Р	С	c	Р	c	С	С	С	С	С	С	С	С	С
Colchester Pond	186	Мс							c		c			С	c	c	Р	
Dead Creek	753	Scr							Р		C	C	Р	Р	C	C	Р	
Dunmore, Lake	985	St		Р		C	C	C	C		C		C	C	U	C	C	
Fairfield Pond	446	Sud							C	Р	C		C	C	C	C	Р	
Fern Lake	69	Мс							C		Р		C		U	C	C	
Indian Brook Reservoir	50	Мс	Р						C				Р	C	Р	Р	Р	
Lake Iroquois	243	St							C		Р	C	C	C	C	C	Р	
Long Pond, Eden	97	Pc	Р						C		C	C		C	C	C	Р	
Long Pond, Milton	47	Pf							C		c		c	C	C			
Metcalf Pond	81	Мс							C			C		C	C	C		
Richville Reservoir	129	St							C		C		C		C	C	C	
Shelburne Pond	452	St							C		C		C		C	C	C	
Silver Lake	101	Sc	C	C	c			C	C						C	C		
Sugar Hill Reservoir	63	Uf	C												C	C		
Sunrise Lake	57	Pc							C		Р		c					
Sunset Lake	202			C		Р			C				c	Р	C	C		
Winona Lake (Bristol Pond)	248	St							C		C	Р	C		C	C	C	

#### **RIVERS AND STREAMS**

Browns River		Р	Р	C								Р				
Huntington River		Р	C	Р											П	
Lamoille River		Р	Р	C		Р	Р	Р	Р	Р	Р	C	C	C	Р	Р
Lamoille River North Branch		C	C	С												
Lemon Fair River							C		Р		Р		C	C	П	
Lewis Creek		Р	Р	С			Р		Р	Р	Р	Р	Р	Р		
Middlebury River		C	C	C											П	
Missisquoi River		Р	Р	С			Р	Р	C	Р	Р	C	C	C	Р	
New Haven River		C	C	C											П	
Otter Creek		C	C	C			C	C	C		C	C	C	C	C	
Rock River							C		C	C	C	Р	C	C	П	
Trout River		C	Р	Р												
Tyler Branch		C	C	Р											П	
Winooski River		Р	C	C		Р	Р	Р	Р	Р	Р	C	C	C	Р	
		_			_	_										

**ACCESS KEY:** S = State; M = Municipal; G = Federal; U = Utility; P = Private; X = Multiple Owners; f = foot or carry in; ud = undeveloped; t = boats on trailer; c = cartop; r = regulated.

FISH SPECIES KEY: C = Common; P = Present.

# **Central Region**

LAKES AND PONDS	ACREAGE	ACCESS	BROOKTROUT	RAINBOW TROUT	BROWN TROUT	LAKETROUT	LANDLOCKED SALMON	RAINBOW SMELT	YELLOW PERCH	WALLEYE	NORTHERN PIKE	CHAIN PICKEREL	LARGEMOUTH BASS	SMALLMOUTH BASS	BULLHEAD	PANFISH	CRAPPIE	виквот
			F	E		Ξ	_			ш	П					_		
Berlin Pond	256	Mc	L						C			C	C	Р	C	C	Р	
Buck Lake	39	Sc	L		L				C					C	C	C		
Curtis Pond	72	St	L						C			C	C		C	Ш	Р	
East Long Pond	188	Pf	L			Р			C					C	Р	C		
Eden, Lake	194	St		C					C			C		C	C	C		
Elmore, Lake	219	St							C		C		C	C	C	C		
Ewell Pond	51	St		C					C									
Forest Lake (Nelson Pond)	133	St		C	C	C		Р	C			C		C	C	C		
Fosters Pond	61	St										C			C			
Green River Reservoir	554	Sc							C		Р	C		C	C	c		
Lake Greenwood	91	St		C	c				C			C		c	C	C		
Lake Groton	414	Sr							C			C	C	C	C	С		
Halls Lake	85	Mt							C			C	C	c	c	C		
Harveys Lake	351	St	Г	C	c	Р		Р	C			C			Р	Р		
Joes Pond	396	St		C	c			Р	C		Р	C		c	c	Р		
Keiser Pond	33	St	Г	П					C			C			Р	П	П	
Kettle Pond	109	Sf		c					C					C	c	С		
Levi Pond	22	Sf			Г								c		Г	П	П	
Marshfield Pond	68	Pc	T						Р					Р	Р	Р		
Martins Pond	82	St	Р	Р											c	П		
Mirror Lake (No. 10 Pond)	85	St	Т	c		Р		Р	c			c		С	c	c		
Mollys Falls Reservoir	397	St	Т	c	c				C		Р	C		c	c	c		
Mollys Pond	38	Pf	Т						c			C				П		
Nichols Pond	171	Pc	Т	Р	Т	Р			C					c	Р	c		
North Montpelier Pond	72	St	H						C			C			c	c		
Noyes Pond (Seyon Pond)	39	Sr	c		Н				Ť			Ť			Ť	Ť		
Osmore Pond	48	Sf	c												Р	П		
Peacham Pond	340	St	Ť	Н	c			c	c				Р	Р	c	c	$\exists$	_
Ricker Pond	92	Sc	H		Ĕ				c			C	C	C	c	c	$\exists$	
Sabin Pond (Woodbury Lake)	142	St		c	c			Р	c			C	C	C	c	c		
Ticklenaked Pond	54	St		Ť	Ť			Ė	C			C	С	C	С	С		
Valley Lake (Dog Pond)	88	Sc							c			<u></u>		C	c	c		
Waterbury Reservoir	859	St		c	C			C	C			_	F	C	C		Р	
Wolcott Pond	74	St			-				C					Р	C	C	•	
	190	St		H					c			C	C	C	C	C		
Wrightsville Reservoir	190	ા							C			C	_	_	1	C		

#### **RIVERS AND STREAMS**

Dog River		C	C	C							
Gihon River		C	Р	C							
Mad River		C	C	C							
Waits River		C	С	Р							
Waterbury (Little) River		C	C	C							
Wells River		Р	Р								
Winooski River		C	C	C							

# **Northeast Kingdom**

							LAN						_	S				
				Ŗ			LANDLOCKED SALMON	, ,			_		LARGEMOUTH BASS	M				
			굒	Ž	BR.		녓	RAINBOW SMELT	띮		NORTHERN PIKE	CHAIN PICKERE	틝	틹				
	_		õ	ВО	8	ĮĘ	lê	IBO	6		뎦	Z	ğ	Į į	ᇤ			
	ACREAGE	Þ	BROOK TROUT	INBOW TROU	BROWN TROUT	LAKE TROUT	SA AS	8	YELLOW PERCH	WALLEYE	冒	₫	븊	<b>UTH BASS</b>	BULLHEAD	№	£	В
	ΈA	ACCESS	찡	RO	밍	౭	ļ≽	Ĭ	멼		₽	蛗	ВА	ВА	픮	PANFISH	CRAPPIE	BURBOT
LAKES AND PONDS	유	SS	5	5	5	5	Įĕ	5	달	¥	줆	P	SS	SS	þ	뚤	m	읙
Bald Hill Pond	108	St	Р	C	Г			Р			Г				П	Р		
Bean Pond	30	Sc	Р										Р		Р	Р		
Beaver Pond	40	Sf	Р				Г											
Beck Pond	6	Sud	Р				Г				П					П		
Blake Pond	8	Sf	Р				Г				П							
Brownington Pond	139	St							C			c		C	c	Р		
Caspian Lake	789	Mt		C	Р	C		C	C						Р	Р		
Center Pond	79	St	Р			Р												
Charleston Pond	40	Uf							C			Р	Р	Р	Р	Р		
Clyde Pond	186	Uc							C	Р		С	C	С	С	С		
Coles Pond	125	Мс							C			Р		Р	Р			
Comerford Reservoir	777	Ut		Р	Р				C		Р	Р	Р	С	Р	Р	Р	Р
Cow Mountain Pond	10	Mf	Р															
Crystal Lake	763	St		Р		c			С			Р		c	Р	Р		
Daniels Pond	66	St				Г			c			c			Р	Р		
Derby Pond	207	St							С			c	C	c	Р	Р		
Duck Pond, Sutton	8	Sc	Р															
Duck Pond, Waterford	16	Mud							С			c						
Echo Lake	550	St		C		С			С					С		Р		C
Flagg Pond	111	Sud	Г		Г		Г		C		Г	c			Р	Г	П	
Forest Lake	132	St	Г		Р		Г				Г	Ė			Р	Г	П	
Great Averill Lake	828	St	Р		Ė	c		Р				Т			Ė	Т		
Great Hosmer Pond	140	St							С			c	c		Р	Р		
Halfway Pond	22	Sf							Ť			Р						
Hardwick Lake	145	Sc							Р			Р			Р	Р		
Holland Pond	325	St		Р	Р			Р				c			Р			
Horse Pond	32	Sc			İ				c			P			Р			
Island Pond	626	St	Р	C	c			Р	C	P		c	P	c	c	c		Р
Jobs Pond	39	St	c		Ť							Ť		Ť	Ť	Ť		
Lake Elligo	174	St	_	c		c		Р	С			c	P	c	c	c		Р
Lake Memphremagog	5,966	St	$\vdash$	P	Р	P	Р	C	c	P	c	C	C	C	c	c	П	P
Lake Parker	250	St			Ė		Ė		c		Ť	c	C	c	c	c	П	
Lake Willoughby	1,653	St		C		c	Р	c	Р			Ť		Ť	Ť	Ť		C
Lewis Pond	68	Gc	Р	Ť		Ť	Ė	Ť	Ė					С			f	Ħ
Little Averill Pond	467	Pt	P			С		Р						Ť				
Little Hosmer Pond	180	St				Ť			C			Р	P		Р	P		
Long Pond, Sheffield	38	Sf							C			Ė	Ė		Ė	Ė		
Long Pond, Westmore	90	St	Р	Г		Р		Г	Ť			Г				P	f	
Long Pond, Greensboro	100	Sf				Ť			С			P			Р	⊢		
Lower Symes Pond	57	Sud							С			c			c			
Lyford Pond	33	Sc		f				Г	C			Р	P		-	P		
Mackville Pond	11			Р					Р									
Maidstone Lake	745	St		C		С			C					Р	С	Р		C
May Pond	116	St	Р			ĺ												
Miles Pond	215	St							С			c	C	C	Р	P		
Moore Reservoir	1,235	Ut		Р	Р				С		P	P	_		P	-	P	Р
Neal Pond	185	St		f	Ė	f		Г	С		P	c	<u>.</u> Р	_	P	-	Ė	
Newark Pond	153	St		С	Р				C			Ť		C	P			
Norton Pond	583	St		Ť					C		c		C	-	c	Р		
Notch Pond	22	Sc	Р						Ť		Ť		Ī		Ť			
Nulhegan Pond	37	Pf							Р			P			Р			
Paul Stream Pond	20	Sf							C						-	P		
			_			_	_						_	_	_			

LAKES AND PONDS (CONTINUED)	ACREAGE	ACCESS	BROOK TROUT	RAINBOW TROUT	BROWN TROUT	LAKE TROUT	LANDLOCKED SALMON	RAINBOW SMELT	YELLOW PERCH	WALLEYE	NORTHERN PIKE	CHAIN PICKEREL	LARGEMOUTH BASS	SMALLMOUTH BASS	BULLHEAD	PANFISH	CRAPPIE	BURBOT
Pensioner Pond	173	St			Г	Г			С	Г	П	С		С	c	Р		
Perch Pond	7	Pc	Р															
Round Pond, Holland	14	Sf										Ρ						
Round Pond, Sheffield	13	Sf							Р					C	Р			
Salem Lake	764	St			Р		Р	C	c	Р		C	Р	C	c	Р		Р
Seymour Lake	1,769	St			Р	c	C	c	Р			Р		C	Р	Р		C
Shadow Lake, Concord	128	St							c			C	Р	Р	Р	Р		
Shadow Lake, Glover	210	St		c		Р			C			Р		C	Р	Р		
South America Pond	29	Pf	Р															
Spectacle Pond	103	St		Р					C			C	C	C	C	U		
Stannard Pond	25	Sf	Р															
Stiles Pond	154	Sud							C			C		C	C	C		
Turtle Pond	27	Sf										Р			Р			
Unknown Pond, Averys Gore	19	Sf	Р															
Unknown Pond, Ferdinand	12	Sf	Р															
Upper Symes Pond	20	Sf							Р			Р			Р			
Vail Pond	16	Sud		Р														
Wallace Pond	532	St			C			Р	C			C		C	C	Р		
West Mountain Pond	60	Sc	Р															
Wheeler Pond, Barton	15	Sc	Р													Р		
Wheeler Pond, Brunswick	66	Sud							Р				Р		Р	Р		
Zack Woods Pond	23	Sc	Р													Р		
																		_

#### **RIVERS AND STREAMS**

Barton River		Р	Р	Р			Р									
Black River		Р	Р	Р				Р					Р			
Clyde River		Р	Р	Р	Р	Р	Р	Р				Р	Р	Р		
Connecticut River		Р	Р	Р			Р	Р	Р	Р	Р	Р	Р	Р	Р	Р
Granby Stream		Р														
Lamoille River		Р	Р	Р												
Madison Brook		Р														
Millers Run		Р														
Missisquoi River		C	Р	С												
Moose River		Р	Р													
Nulhegan River		Р														
Nulhegan River Black Branch		Р														
Nulhegan River East Branch		Р	Р													
Nulhegan River North Branch		Р														
Passumpsic River		Р	Р	Р												
Passumpsic River East Branch		Р														
Passumpsic River West Branch		Р		Р												
Paul Stream		Р														
Stevens River		Р	Р													
Willoughby River		Р	Р	Р												
															_	

# **Southwest Region**



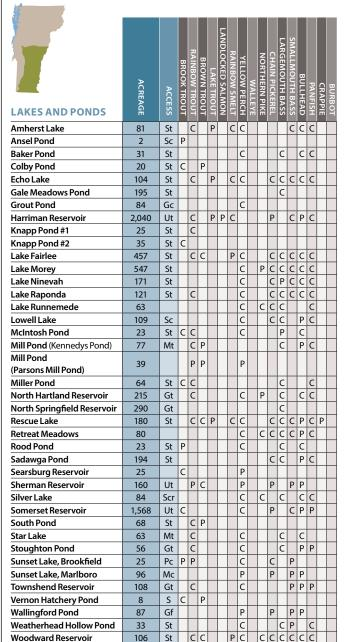
#### **RIVERS AND STREAMS**

	Р		Р													
	Р		Р													
	C		C													
	c	C	C													
	C	C	C													
	Р		Р													
	Р		Р													
	C	C	C													
	C		C													
	C		C					C	C		C	Р	C	C	Р	
	C	C	C													
		P C C C	P C C C C C P	P P P C C C C C C C C C C C C C C C C C	P P C C C C C C C C C C C C C C C C C C	P P C C C C C C C C C C C C C C C C C C	P P C C C C C C C C C C C C C C C C C C	P P P C C C C C C C C C C C C C C C C C	P P P	P P P	P P P	P P P	P P P	P P P	P P P	P P P

**ACCESS KEY:** S = State; M = Municipal; G = Federal; U = Utility; P = Private; X = Multiple Owners; f = foot or carry in; ud = undeveloped; t = boats on trailer; c = cartop; r = regulated.

FISH SPECIES KEY: C = Common; P = Present.

# **Southeast Region**



#### **RIVERS AND STREAMS**

Black River		Р	Р	Р							Р				
Connecticut River			Р	Р		Р	Р	Р	Р	Р	Р	Р	Р	Р	
Deerfield River		Р	Р	Р											
Ompompanoosuc River		C	C												
Ottauquechee River		Р	Р	Р											
Saxtons River		Р	Р	Р											
West River		Р	Р	Р							Р				
White River		C	C	C							C				
1st Branch White River		c	C	Р											
2nd Branch White River		c													
3rd Branch White River		C	C	C											
Williams River		Р	Р	Р							Р				

#### HELPFUL TIPS

### Fish Grow ON TREES!

# Some of Vermont's most productive and beautiful streams are lined by forest.



Leaves that fall into the water feed bugs that are eaten by fish.




Trees shade the water and keep it cool for fish.



Trees that fall into the water provide habitat for fish.



Trees and shrubs slow the flow of water, which can reduce risks during floods, and filter runoff to keep streams, rivers, and lakes clean.



#### What can you do?



Maintain at least 100 feet of forest along streams, rivers, and lakes.



Plant trees along streams and rivers to jump-start forest restoration.



When possible, leave fallen trees and boulders in place.

### HELPFUL TIPS

# **Hooked a Turtle? Here's What to Do**

Vermont's turtles primarily eat live prey, which means they can get hooked by anglers. This is a problem because turtles are slow at nearly everything they do, including reproducing. The loss of even a few adult turtles could result in population declines or local extinction.

- 1. Be aware and keep your fingers away from the turtle's mouth.
- Position the turtle on a sturdy surface with its head pointing away from you. Never pick up a turtle by its tail.
- 3. For hooks in the body or limbs, drape a cloth over the turtle's head.
- 4. Use snips to break the hook or pliers to pinch the barb, then back the hook out
- 5. If removing the hook is not possible, either transport the turtle to a licensed wildlife rehabilitator or cut the fishing line close to the hook.





# **What a Difference a Fin Makes**

# Detailed descriptions to help you identify fish

Identifying your fish is an important step to being a responsible angler. Here are a few species that are commonly targeted in Vermont, and some tips to identify them.

#### **Brook Trout** – Salvelinus fontinalis



#### **Cold-water species**

Vermont's only native stream-dwelling trout. Actually a char, they have worm-like markings against a greenish back, and their flanks are covered with light yellowish spots, with small bright red spots surrounded by blue halos along the lateral midsection. They have squarish tails, hence the nickname "squaretails".

#### **Rainbow Trout** – Oncorhynchus mykiss



#### **Cold-water species**

A true native to the American West, rainbow trout were introduced in Vermont in the 1800s. Their tail and flanks are heavily spotted with small, well-defined black spots, and their flank usually has a pink or reddish stripe, for which they are named. Migratory lake-run rainbow trout are silverish in color and are called steelhead.

#### Pumpkinseed -Lepomis gibbosus



#### Warm-water species

A small, brightly colored sunfish that is representative of a group of fish called "panfish," which in Vermont includes bluegill, redbreast sunfish, rock bass, and black crappie. Panfish rarely exceed 10 inches, but they are excellent eating, abundant, and fun to catch for anglers of all ages.

#### **Brown Trout** - Salmo trutta



#### **Cold-water species**

A true trout, brown trout were first brought to Vermont from their native Europe in 1892. They have a light brown overall color, especially in streams, with dark spots intermixed with reddish-orange spots along their flanks, with each spot surrounded by a light halo.

#### **Brown Bullhead** – Ameiurus nebulosus



#### Warm-water species

The "horned pout" are the most common member of the catfish family in Vermont. They have smooth, olive-brown to dark-brown flanks with a sharp, stout spine on the leading edge of their dorsal and pectoral fins. They have a broad, flat mouth surrounded by six whisker-like barbels.

#### Smallmouth Bass - Micropterus dolomieu



#### Warm-water species

Closely related to largemouth bass, except they prefer cooler, clearer waters, and when their mouth is closed, their upper jaw extends only to just below their eye. Their flanks are golden green to brownish bronze, with eight to 15 dark, thin vertical bars.

### Lake Trout - Salvelinus namaycush



### **Cold-water species**

A native to many of Vermont's deep, cold lakes, and like brook trout, are actually a char. They have a forked tail, white leading edges on their lower fins, and irregular light spots against a background color that ranges from light olive green to gray.

### **Chain Pickerel** – Esox niger



### Warm-water species

Chain pickerel is a member of the same family that includes northern pike. Unlike pike, pickerel have fully scaled gill covers, and their tail, dorsal, and anal fins have no conspicuous spots or blotches. Their flanks are a light, golden green, with dark, chain-like markings.

### Yellow Perch - Perca flavescens



### **Cool-water species**

One of Vermont's favorite food fishes and common to waters throughout the state. A schooling fish, yellow perch have golden-yellow flanks with six to eight dark vertical bars. In late winter and early spring, spawning males develop bright orange lower fins.

### Landlocked Atlantic Salmon – Salmo salar



### **Cold-water species**

Identical to seagoing Atlantic salmon. They have a forked tail, silvery flanks, and black spots on the upper half of their body. Unlike lakedwelling brown trout, which they can closely resemble, salmon have no spots on their adipose and tail fins.

### Largemouth Bass - Micropterus salmoides



### Warm-water species

The largest member of the sunfish family in Vermont, largemouth bass have a large, round mouth when open, and when their mouth is closed, their upper jaw extends well past their eye. Their flanks are light green to golden green, with a pronounced horizontal bar.

### Rainbow Smelt - Osmerus mordax



### **Cold-water species**

A small, slender schooling fish found in Vermont's deeper and colder lakes, rainbow smelt have a strongly forked tail and iridescent silver flanks. They are a favorite forage fish of trout and salmon, and are popular with ice fishermen.

### Northern Pike - Esox lucius



### **Cool-water species**

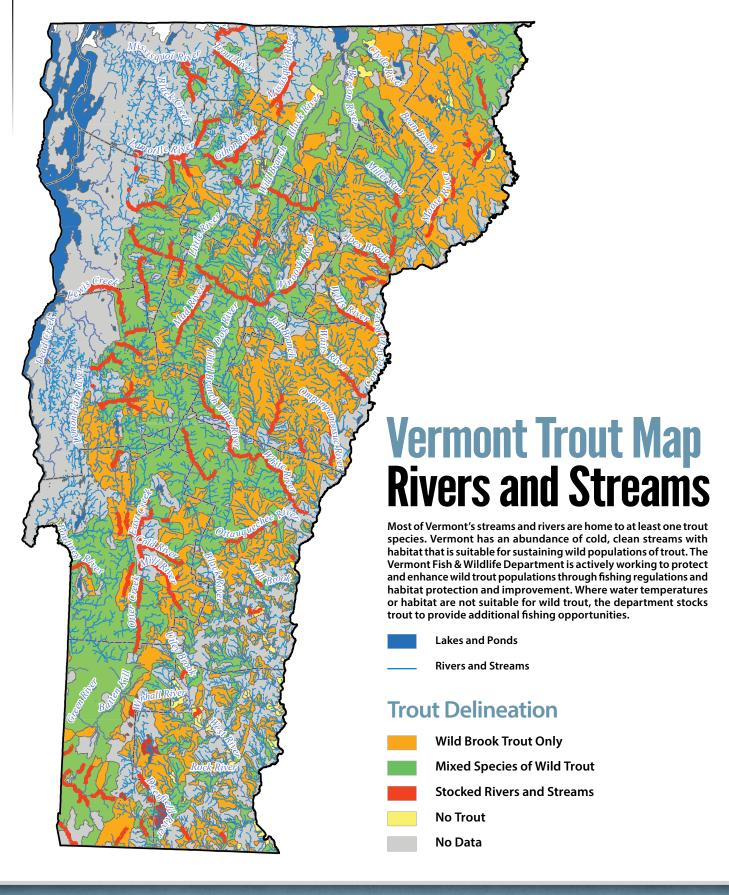
A long, slender fish that has a large mouth and dorsal and anal fins placed far to the rear, northern pike have greenish-gray flanks with several rows of irregular, yellowish-white bean-shaped spots. Pike have scales only on the upper half of their gill covers, and their tail, dorsal, and anal fins have dark spots or blotches.

### Walleye - Sander vitreus



### **Cool-water species**

The largest member of the perch family that includes yellow perch and sauger, walleye have a large, silvery eye, a milky belly, and flanks that range from olive-brown to golden-yellow. Walleye can be differentiated from sauger, which they closely resemble, by their first dorsal fin, which is dusky colored and spotless.



### TOXIC BEHAVIOR

### **How Do Mercury and Lead Get Into Wildlife?**

### Mercury

Mercury is a toxic heavy metal that can become particularly concentrated in large, carnivorous fish. It has been found at levels exceeding health guidelines for some people in some freshwater fish. While the benefits of eating fish generally outweigh the risks of mercury exposure, women who are pregnant and young children should select fish with low levels of mercury. Brook trout, brown trout, rainbow trout, and yellow perch have lower mercury levels, while walleye, smallmouth bass, and chain pickerel show the highest concentrations of mercury.

Please see www.healthvermont.gov or www.mercvt.org for the most current advisory.

### Lead

Loons and some other water birds can die from lead poisoning after swallowing lead fishing sinkers and jigs lost by anglers; up to 50 percent of adult loon deaths are the result of lead poisoning. You can help by switching to nonlead fishing tackle and by helping to spread the word to others to do the same. Lead is the leading cause of observed loon deaths here in the Northeast. It is illegal to use lead sinkers weighing one-half ounce or less.

### What can you do to help?

- · Use nonlead fishing tackle.
- Spread the word. Tell other anglers about the problem and encourage them to switch to nonlead alternatives.
- · Remove lead sinkers and jigs from your tackle box.
- Remove spent fishing line and other materials from Vermont waters and shorelines to reduce entanglement, another major cause of loon deaths.
- Maintain a respectful distance from loons and other wild animals. Use binoculars to get a great view.
- Support continuing loon and other nongame wildlife conservation efforts by: donating to the Vermont Nongame Wildlife Fund on your Vermont income tax form; by purchasing Vermont Conservation license plates for your vehicle; or by purchasing a Vermont Habitat Stamp.

### **Preventing Human Lead Exposure From Fishing Sinkers**

Some fishing sinkers contain lead, which is toxic when eaten, breathed in, or absorbed through the skin. In order to prevent exposure to lead, please handle lead sinkers with care and use the following guidelines:

- Switch to sinkers that do not contain lead. Alternatives to lead sinkers are made of steel, bismuth, tungsten, resin, and glass.
- Wash hands with soap after holding or using lead sinkers
- Never put lead sinkers in your mouth or allow young children to handle lead sinkers or put them in their mouths.
- If you suspect lead poisoning in your child or yourself, call the Vermont Department of Health, Healthy Homes Lead Poisoning Prevention Program at (800) 439-8550 or (802) 863-7220.



# **Index of Rivers and Streams**





Waters listed in this index have special regulations that override the general regulations and must be followed. For rivers, streams, brooks, and creeks **NOT LISTED** in this index, see Table 1 (page 52).

RIVERS AND STREAMS	TOWN	COUNTY	TABLE	ANS <sup>1</sup>
Barton River				
From Lake Memphremagog upstream to the downstream side of the US Route 5 bridge southernmost and closest to the village of Barton in Barton. (B–M)  Rainbow Trout and Brown Trout: length limit, minimum length 10"; daily limit, 2 trout	Barton/ Coventry/ Irasburg	Orleans	1	
Batten Kill River (R-BK)				
From NY state line upstream (20.6 miles) to downstream side of Depot Street bridge (Routes 11/30) in Manchester. (R–BK)  All trout must be released immediately  Closed to fishing from November 1 to the Friday before the second Saturday in April.	Arlington/ Sunderland/ Manchester	Bennington	1	WD
Depot Street bridge (Routes 11/30) in Manchester to downstream side of US Route 7 bridge south of East Dorset. (R–BK)  • Trout: Oct. 1–Oct. 31: Catch and Release (includes tributaries: Green River, Roaring Branch, Warm Brook) fishing only, all trout must be released immediately.	Manchester and Dorset	Bennington	1	WD
Black River (Connecticut River Tributary)				
Connecticut River main channel to I-91 bridge, Springfield. (R-CT)	Springfield	Windsor	3	EW
Black River along Route 131 in Weathersfield and Cavendish, from Downers covered bridge upstream (approximately 4 miles) to the next bridge across the river, the Howard Hill bridge.  Brook, Brown, and Rainbow Trout: length limit, none; daily limit, 2 trout aggregate	Weathersfeld/ Cavendish	Weathersfeld/ Cavendish	1	

**Baitfish Zones:** see page 28 for description, or page 25 for statewide map. Restricted waters: (R-BK)=Batten Kill River; (R-LC)=Lake Champlain; (R-M)=Lake Memphremagog; (R-CT)=Connecticut River

1 - Aquatic Nuisance Species (ANS): EW=Eurasian Watermilfoil; WC=Water Chestnut; WD=Whirling Disease

**Aquatic Nuisance Species** (ANS) may be present in other waterbodies and not yet detected. Please follow the recommendations on page 9 to help stop the spread of ANS.

RIVERS AND STREAMS	TOWN	COUNTY	TABLE	ANS <sup>1</sup>
Black River (Memphremagog Tributary)				
From Lake Memphremagog upstream to 600' below the falls at Old Harman Mill				
in Coventry.	Coventry	Orleans	1	
<ul> <li>Rainbow Trout and Brown Trout: length limit, minimum length 10"; daily limit, 2 trout</li> </ul>	covenary	Officialis	·	
From 600' below the falls at Old Harman Mill in Coventry upstream to the top of the falls at Old Harman Mill in Coventry.				
<ul> <li>Closed to Fishing: March 15 through May 31</li> </ul>	Coventry	Orleans	1	
<ul> <li>Rainbow Trout and Brown Trout: length limit, minimum length 10"; daily limit, 2 trout</li> </ul>				
Old Harman Mill in Coventry upstream to the downstream side of the VT Routes 14/58 bridge in Irasburg.	Newport City,	Orleans	1	
<ul> <li>Rainbow Trout and Brown Trout: length limit, minimum length 10"; daily limit, 2 trout</li> </ul>	Coventry			
Blodgett/Tarbox Brook				
From the confluence with Willoughby River upstream 1,300' to bridge on Tarbox Hill Road.	Barton	Orleans	1	
<ul> <li>Closed to Fishing: March 15 through May 31</li> </ul>				
Brownington Branch of Willoughby River				
From its confluence at the Willoughby River extending upstream to the second road crossing on Brownington Chilafoux Road (TH #15). Crossing is located approximately 2.4 miles from Brownington Center on Chilafoux Road (TH #15).	Brownington	Orleans	1	
<ul> <li>Rainbow Trout and Brown Trout: length limit, minimum length 10"; daily limit, 2 trout</li> </ul>				
Chase Brook				
From its confluence with the Dog River upstream approximately 1/2 mile to the top of the natural falls in Berlin.	Berlin	Washington County	1	
Closed to Fishing: second Saturday in April through May 31		County		
Clyde River				
<ul> <li>Lake Memphremagog to 260' below the top of the abandoned Mill Dam immediately upstream of the Number 1, 2, 3 hydroelectric powerhouse, in Newport City. (R–M)</li> <li>Catch and Release for salmon between Sept. 1 and Oct. 31 using artificial flies and lures only</li> <li>Closed to fishing from November 1 to the Friday before the second Saturday in April.</li> </ul>	Newport City	Orleans	1	
From 260' below the top of the abandoned Mill Dam immediately upstream of the Number 1, 2, 3 hydroelectric powerhouse, in Newport City upstream to the top of the abandoned Mill Dam immediately upstream of the Number 1, 2, 3 hydroelectric powerhouse, in Newport City.  Closed to Fishing	Newport City	Orleans	1	
Top of the abandoned Mill Dam immediately upstream of the Number 1, 2, 3 hydroelectric powerhouse, in Newport City, to Citizens Charleston Dam (Lubber Lake) in West Charleston.  Catch and Release for salmon between Sept. 1 and Oct. 31 using artificial flies and lures only  Closed to fishing from November 1 to the Friday before the second Saturday in April.	Newport City, Derby, and Charleston	Orleans	1	
Connecticut River (R-CT)				
(Including tributaries, bays, and setback to first highway bridge)			3	EW
Dead Creek				
From the confluences with Otter Creek upstream to Panton Road bridge in Panton. (R–LC)  Lake Champlain Boundaries	Panton	Addison	2	EW, W
Deerfield River				
From the downstream edge of the East Branch Trailhead Bridge in Searsburg upstream 4 miles to the downstream edge of the bridge on Somerset Road near junction with Forest Road 71 in Searsburg.  Brook, Brown, and Rainbow Trout: length limit, none; daily limit, 2 trout aggregate	Searsburg	All Applicable Counties	1	

RIVERS AND STREAMS	TOWN	COUNTY	TABLE	ANS <sup>1</sup>
Dog River				
Downstream edge of the Junction Road bridge in Berlin/Montpelier upstream to the top of Northfield Falls Dam in Northfield.  Trout: All trout must be released immediately. Fishing may only be done with artificial flies and lures. Anglers 14 years old and younger may use natural baits.  Closed to fishing from November 1 to the Friday before the second Saturday in April.	All Applicable Towns	Washington	1	
Dorin Brook				
Lake Willoughby upstream 3/4 mile.	Westmore	Orleans	1	
<ul> <li>Closed to Fishing: second Saturday in April through May 31</li> </ul>	Westillore	Officaris	'	
East Creek (Orwell)				
Lake Champlain to the falls in Orwell (downstream of Mount Independence Road). (R–LC)	Orwell	Addison	2	WC
Lake Champlain Boundaries				
East Creek (Rutland City)				
From the confluence with Otter Creek upstream (approximately 2.7 miles) to the top of the Patch Dam in Rutland City.  Brook, Brown, and Rainbow Trout: season, second Saturday in April to Oct. 31; length limit, none; daily limit, total number of brook trout, brown	Rutland City	Rutland	1	
trout, and rainbow trout, no more than 2				
Flower Brook				
From its confluence with the Mettawee River extending upstream (approximately 1,000") to the downstream edge of the Route 30 bridge in Pawlet.  Trout: length limit, 10" to 16" protected slot (all fish 10" to 16" must be released); daily limit, 2 trout, only 1 greater than 16"	Pawlet	Bennington	1	
Green River (R-BK)				
From its mouth on the Batten Kill upstream to its confluence with Moffitt Hollow Brook.	Arlington/	Bennington	1	WD
<ul> <li>Trout: Catch and Release between Oct. 1 and Oct. 31 — all trout must be immediately released</li> <li>Halls Creek</li> </ul>	Sandgate			
Lake Memphremagog to the headwaters. (R–M)	Derby	Orleans	1	
Hatchery Brook	Delby	Offeatis	'	
Lake Champlain to main drive for State Fish Hatchery.  Closed To Fishing	Grand Isle	Grand Isle		
Johns River				
From the downstream edge of the first bridge (culvert) upstream of Lake Memphremagog on North Derby Road (TH #6) to US 5 in Derby (R–M)  Rainbow Trout and Brown Trout: length limit, minimum length 10"; daily limit, 2 trout	Derby	Orleans	1	
Joiner Brook				
<ul> <li>Winooski River upstream approximately 1,900' to first falls.</li> <li>Closed to Fishing: second Saturday in April through May 31</li> <li>Trout: length limit, 10" to 16" protected slot (all fish 10" to 16" must be released); daily limit: 2 trout, only 1 greater than 16"</li> </ul>	Bolton	Chittenden	1	
Lamoille River				
Lake Characters to the deconstruction of the building on Dear Transport in				
Lake Champlain to the downstream edge of the bridge on Bear Trap Road in Milton (referred to as the West Milton Bridge). (R–LC)	Milton	Chittenden	2	EW
Milton (referred to as the West Milton Bridge). (R–LC)  Lake Champlain Boundaries	Milton	Chittenden	2	EW
Milton (referred to as the West Milton Bridge). (R–LC)	Milton	Chittenden	2	EW
Milton (referred to as the West Milton Bridge). (R–LC)  Lake Champlain Boundaries  From the downstream edge of the bridge on Bear Trap Road in Milton (referred to as the West Milton Bridge) upstream to the top of the first dam (Peterson Dam) in Milton. (R–LC)  Closed to Fishing: March 16–May 31  Lamoille River from the downstream edge of the bridge on Route 104 in the village of Fairfax upstream (approximately 1.6 miles) to the top of the Fairfax Falls Dam in Fairfax.  Brook, Brown, and Rainbow Trout: season, second Saturday in April to Oct. 31; length limit, none; daily limit, total number of brook trout, brown				
Milton (referred to as the West Milton Bridge). (R–LC)  Lake Champlain Boundaries  From the downstream edge of the bridge on Bear Trap Road in Milton (referred to as the West Milton Bridge) upstream to the top of the first dam (Peterson Dam) in Milton. (R–LC)  Closed to Fishing: March 16–May 31  Lamoille River from the downstream edge of the bridge on Route 104 in the village of Fairfax upstream (approximately 1.6 miles) to the top of the Fairfax Falls Dam in Fairfax.  Brook, Brown, and Rainbow Trout: season, second Saturday in April to Oct. 31; length limit, none; daily limit, total number of brook trout, brown trout, and rainbow trout, no more than 2	Milton	Chittenden	2	
Milton (referred to as the West Milton Bridge). (R–LC)  Lake Champlain Boundaries  From the downstream edge of the bridge on Bear Trap Road in Milton (referred to as the West Milton Bridge) upstream to the top of the first dam (Peterson Dam) in Milton. (R–LC)  Closed to Fishing: March 16–May 31  Lamoille River from the downstream edge of the bridge on Route 104 in the village of Fairfax upstream (approximately 1.6 miles) to the top of the Fairfax Falls Dam in Fairfax.  Brook, Brown, and Rainbow Trout: season, second Saturday in April to Oct. 31; length limit, none; daily limit, total number of brook trout, brown trout, and rainbow trout, no more than 2  Laplatte River	Milton	Chittenden	2	
Milton (referred to as the West Milton Bridge). (R–LC)  Lake Champlain Boundaries  From the downstream edge of the bridge on Bear Trap Road in Milton (referred to as the West Milton Bridge) upstream to the top of the first dam (Peterson Dam) in Milton. (R–LC)  Closed to Fishing: March 16–May 31  Lamoille River from the downstream edge of the bridge on Route 104 in the village of Fairfax upstream (approximately 1.6 miles) to the top of the Fairfax Falls Dam in Fairfax.  Brook, Brown, and Rainbow Trout: season, second Saturday in April to Oct. 31; length limit, none; daily limit, total number of brook trout, brown trout, and rainbow trout, no more than 2	Milton	Chittenden	2	

RIVERS AND STREAMS	TOWN	COUNTY	TABLE	ANS <sup>1</sup>
Leach Creek				
Connecticut River main channel to VT Route 102 bridge, Canaan. (R-CT)	Canaan	Essex	3	
Lewis Creek				
Lake Champlain to the falls in North Ferrisburgh (just upstream of Old Hollow				
Road). (R–LC)	North Ferrisburgh	Addison	2	EW
Lake Champlain Boundaries				
Lilliesville Brook				
From the confluence with the White River upstream to the second bridge on the Lilliesville Brook Road.	Stockbridge/	\\/:	1	
Closed to Fishing: second Saturday in April through May 31	Bethel	Windsor	1	
Little Otter Creek				
Lake Champlain to the falls in Ferrisburgh Center (downstream of Little Chicago				
Road). (R–LC)	Ferrisburgh Center	Chittenden	2	
Lake Champlain Boundaries	remodargii center	Cintteriacii	-	
Little River				
From the confluence with Winooski River upstream to the top of the Waterbury				
Reservoir Dam in Waterbury.				
<ul> <li>Brook, Brown, and Rainbow Trout: season, second Saturday in April to</li> </ul>	Waterbury	Washington	1	
Oct. 31; <i>length limit</i> , none; <i>daily limit</i> , total number of brook trout, brown				
trout, and rainbow trout, no more than 2				
Locust Creek				
From its confluence with the White River upstream to the second bridge on	0.4.1/01			
Route 12.	Bethel/Barnard	Windsor	1	
Closed to Fishing: second Saturday in April through May 31  Lette Book to				
Lulis Brook	Hartland	\\/:	2	
Connecticut River main channel to I-91 bridge, Hartland. (R–CT)	Hartiand	Windsor	3	
Malletts Creek				
Lake Champlain to the first falls upstream of Roosevelt Highway (US 2 and US 7) in Colchester. (R–LC)	Colchester	Chittenden	2	
Lake Champlain Boundaries	Colchester	Chittenden	2	
Mettawee River				
From the downstream edge of the Route 153 bridge in Pawlet upstream (ap-				
proximately 16 miles) to the downstream edge of the first bridge on Dorset Hol-				
low Road and including tributary: Flower Brook upstream (approximately 1,000')	Davidat	D taller and	1	
to the downstream edge of the Route 30 bridge in Pawlet.	Pawlet	Rutland	1	
■ <b>Trout:</b> <i>length limit</i> , 10" to 16" protected slot (all fish 10" to 16" must be re-				
leased); daily limit, 2 trout, only 1 greater than 16"				
Mill Brook				
Lake Willoughby upstream 1/4 mile.	Westmore	Orleans	1	
<ul> <li>Closed to Fishing: second Saturday in April through May 31</li> </ul>				
			'	
Mill Brook (Windsor)				
Mill Brook (Windsor)  Connecticut River main channel to US Route 5 bridge, Windsor. (R–CT)	Windsor	Windsor	3	
Mill Brook (Windsor)  Connecticut River main channel to US Route 5 bridge, Windsor. (R–CT)  Mill River	Windsor	Windsor		
Mill Brook (Windsor)  Connecticut River main channel to US Route 5 bridge, Windsor. (R–CT)  Mill River  Lake Champlain to the falls in Georgia (just upstream of Georgia Shore Road			3	
Mill Brook (Windsor)  Connecticut River main channel to US Route 5 bridge, Windsor. (R–CT)  Mill River  Lake Champlain to the falls in Georgia (just upstream of Georgia Shore Road bridge). (R–LC)	Windsor	Windsor Franklin		
Mill Brook (Windsor)  Connecticut River main channel to US Route 5 bridge, Windsor. (R–CT)  Mill River  Lake Champlain to the falls in Georgia (just upstream of Georgia Shore Road bridge). (R–LC)  Lake Champlain Boundaries			3	
Mill Brook (Windsor)  Connecticut River main channel to US Route 5 bridge, Windsor. (R–CT)  Mill River  Lake Champlain to the falls in Georgia (just upstream of Georgia Shore Road bridge). (R–LC)  Lake Champlain Boundaries  Missisquoi River	Georgia	Franklin	2	FW WG
Mill Brook (Windsor)  Connecticut River main channel to US Route 5 bridge, Windsor. (R–CT)  Mill River  Lake Champlain to the falls in Georgia (just upstream of Georgia Shore Road bridge). (R–LC)  Lake Champlain Boundaries  Missisquoi River  Lake Champlain to Riverside Cemetery (5,120' below Swanton Dam). (R–LC)			3	EW, WC
Mill Brook (Windsor)  Connecticut River main channel to US Route 5 bridge, Windsor. (R–CT)  Mill River  Lake Champlain to the falls in Georgia (just upstream of Georgia Shore Road bridge). (R–LC)  Lake Champlain Boundaries  Missisquoi River  Lake Champlain to Riverside Cemetery (5,120' below Swanton Dam). (R–LC)  Riverside Cemetery (5,120' below Swanton Dam) to 850' below the Swanton Dam.	Georgia	Franklin	2	EW, WO
Mill Brook (Windsor)  Connecticut River main channel to US Route 5 bridge, Windsor. (R–CT)  Mill River  Lake Champlain to the falls in Georgia (just upstream of Georgia Shore Road bridge). (R–LC)  Lake Champlain Boundaries  Missisquoi River  Lake Champlain to Riverside Cemetery (5,120' below Swanton Dam). (R–LC)  Riverside Cemetery (5,120' below Swanton Dam) to 850' below the Swanton Dam. (R–LC)	Georgia	Franklin	2	EW, WC
Mill Brook (Windsor)  Connecticut River main channel to US Route 5 bridge, Windsor. (R–CT)  Mill River  Lake Champlain to the falls in Georgia (just upstream of Georgia Shore Road bridge). (R–LC)  Lake Champlain Boundaries  Missisquoi River  Lake Champlain to Riverside Cemetery (5,120' below Swanton Dam). (R–LC)  Riverside Cemetery (5,120' below Swanton Dam) to 850' below the Swanton Dam.	Georgia Highgate/ Swanton	Franklin Franklin	2	
Mill Brook (Windsor)  Connecticut River main channel to US Route 5 bridge, Windsor. (R–CT)  Mill River  Lake Champlain to the falls in Georgia (just upstream of Georgia Shore Road bridge). (R–LC)  Lake Champlain Boundaries  Missisquoi River  Lake Champlain to Riverside Cemetery (5,120' below Swanton Dam). (R–LC)  Riverside Cemetery (5,120' below Swanton Dam) to 850' below the Swanton Dam. (R–LC)  Closed to Fishing: March 16 to the Friday before the first Saturday in May,	Georgia Highgate/ Swanton	Franklin Franklin	2	
Mill Brook (Windsor)  Connecticut River main channel to US Route 5 bridge, Windsor. (R–CT)  Mill River  Lake Champlain to the falls in Georgia (just upstream of Georgia Shore Road bridge). (R–LC)  Lake Champlain Boundaries  Missisquoi River  Lake Champlain to Riverside Cemetery (5,120' below Swanton Dam). (R–LC)  Riverside Cemetery (5,120' below Swanton Dam) to 850' below the Swanton Dam. (R–LC)  Closed to Fishing: March 16 to the Friday before the first Saturday in May, both dates inclusive  From the top of the Swanton Dam in the village of Swanton downstream approximately 850' to the water treatment plant on the west side of the river, and	Georgia Highgate/ Swanton	Franklin Franklin	2	EW, WC
Mill Brook (Windsor)  Connecticut River main channel to US Route 5 bridge, Windsor. (R–CT)  Mill River  Lake Champlain to the falls in Georgia (just upstream of Georgia Shore Road bridge). (R–LC)  Lake Champlain Boundaries  Missisquoi River  Lake Champlain to Riverside Cemetery (5,120' below Swanton Dam). (R–LC)  Riverside Cemetery (5,120' below Swanton Dam) to 850' below the Swanton Dam. (R–LC)  Closed to Fishing: March 16 to the Friday before the first Saturday in May, both dates inclusive  From the top of the Swanton Dam in the village of Swanton downstream approximately 850' to the water treatment plant on the west side of the river, and downstream approximately 850' to the upstream end of the cement breakwater	Georgia Highgate/ Swanton	Franklin Franklin	2	
Mill Brook (Windsor)  Connecticut River main channel to US Route 5 bridge, Windsor. (R–CT)  Mill River  Lake Champlain to the falls in Georgia (just upstream of Georgia Shore Road bridge). (R–LC)  Lake Champlain Boundaries  Missisquoi River  Lake Champlain to Riverside Cemetery (5,120' below Swanton Dam). (R–LC)  Riverside Cemetery (5,120' below Swanton Dam) to 850' below the Swanton Dam. (R–LC)  Closed to Fishing: March 16 to the Friday before the first Saturday in May, both dates inclusive  From the top of the Swanton Dam in the village of Swanton downstream approximately 850' to the water treatment plant on the west side of the river, and downstream approximately 850' to the upstream end of the cement breakwater on the east side of the river. (R–LC)	Georgia  Highgate/ Swanton  Highgate/ Swanton	Franklin Franklin Franklin	2 2 2	EW
Mill Brook (Windsor)  Connecticut River main channel to US Route 5 bridge, Windsor. (R–CT)  Mill River  Lake Champlain to the falls in Georgia (just upstream of Georgia Shore Road bridge). (R–LC)  Lake Champlain Boundaries  Missisquoi River  Lake Champlain to Riverside Cemetery (5,120' below Swanton Dam). (R–LC)  Riverside Cemetery (5,120' below Swanton Dam) to 850' below the Swanton Dam. (R–LC)  Closed to Fishing: March 16 to the Friday before the first Saturday in May, both dates inclusive  From the top of the Swanton Dam in the village of Swanton downstream approximately 850' to the water treatment plant on the west side of the river, and downstream approximately 850' to the upstream end of the cement breakwater on the east side of the river. (R–LC)  Closed to Fishing: March 16–May 31	Georgia  Highgate/ Swanton  Highgate/ Swanton	Franklin Franklin Franklin	2 2 2	EW
Mill Brook (Windsor)  Connecticut River main channel to US Route 5 bridge, Windsor. (R–CT)  Mill River  Lake Champlain to the falls in Georgia (just upstream of Georgia Shore Road bridge). (R–LC)  Lake Champlain Boundaries  Missisquoi River  Lake Champlain to Riverside Cemetery (5,120' below Swanton Dam). (R–LC)  Riverside Cemetery (5,120' below Swanton Dam) to 850' below the Swanton Dam. (R–LC)  Closed to Fishing: March 16 to the Friday before the first Saturday in May, both dates inclusive  From the top of the Swanton Dam in the village of Swanton downstream approximately 850' to the water treatment plant on the west side of the river, and downstream approximately 850' to the upstream end of the cement breakwater on the east side of the river. (R–LC)  Closed to Fishing: March 16–May 31  From the downstream edge of Kane Road (TH-3) bridge upstream (approximate-	Georgia  Highgate/ Swanton  Highgate/ Swanton	Franklin Franklin Franklin	2 2 2	EW
Mill Brook (Windsor)  Connecticut River main channel to US Route 5 bridge, Windsor. (R–CT)  Mill River  Lake Champlain to the falls in Georgia (just upstream of Georgia Shore Road bridge). (R–LC)  Lake Champlain Boundaries  Missisquoi River  Lake Champlain to Riverside Cemetery (5,120' below Swanton Dam). (R–LC)  Riverside Cemetery (5,120' below Swanton Dam) to 850' below the Swanton Dam. (R–LC)  Closed to Fishing: March 16 to the Friday before the first Saturday in May, both dates inclusive  From the top of the Swanton Dam in the village of Swanton downstream approximately 850' to the water treatment plant on the west side of the river, and downstream approximately 850' to the upstream end of the cement breakwater on the east side of the river. (R–LC)  Closed to Fishing: March 16–May 31  From the downstream edge of Kane Road (TH-3) bridge upstream (approximately 5.7 miles) to the top of the Enosburg Falls Dam in Enosburg Falls.	Georgia  Highgate/ Swanton  Highgate/ Swanton	Franklin Franklin Franklin Franklin	2 2 2	EW
Mill Brook (Windsor)  Connecticut River main channel to US Route 5 bridge, Windsor. (R–CT)  Mill River  Lake Champlain to the falls in Georgia (just upstream of Georgia Shore Road bridge). (R–LC)  Lake Champlain Boundaries  Missisquoi River  Lake Champlain to Riverside Cemetery (5,120' below Swanton Dam). (R–LC)  Riverside Cemetery (5,120' below Swanton Dam) to 850' below the Swanton Dam. (R–LC)  Closed to Fishing: March 16 to the Friday before the first Saturday in May, both dates inclusive  From the top of the Swanton Dam in the village of Swanton downstream approximately 850' to the water treatment plant on the west side of the river, and downstream approximately 850' to the upstream end of the cement breakwater on the east side of the river. (R–LC)  Closed to Fishing: March 16–May 31  From the downstream edge of Kane Road (TH-3) bridge upstream (approximate-	Georgia  Highgate/ Swanton  Highgate/ Swanton  Highgate/ Swanton	Franklin Franklin Franklin	2 2 2	EW

RIVERS AND STREAMS	TOWN	COUNTY	TABLE	ANS <sup>1</sup>
Moose River				
From confluence with Passumpsic River upstream (approximately 350') to the downstream edge of the Concord Avenue bridge in the village of St. Johnsbury.  Brook, Brown, and Rainbow Trout: season, second Saturday in April to Oct. 31; length limit, none; daily limit, total number of brook trout, brown trout and rainbow trout, no more than 2	Village of St. Johnsbury	Caledonia	1	
Mud Creek				
Lake Champlain to Route 78 bridge. (R–LC)  Lake Champlain Boundary	Alburgh	Grand Isle	2	
Route 78 bridge to dam in Alburgh (just upstream of Route 78 bridge). (R–LC)  Lake Champlain Boundary  No shooting, spearing or bow and arrow for fish	Alburgh	Grand Isle	2	
Myers Brook				
Lake Willoughby upstream 1/2 mile.  Closed to Fishing: second Saturday in April through May 31	Westmore	Orleans County	1	
New Haven River			-	
From Munger Street bridge in New Haven upstream (approximately 4.1 miles) to the South Street bridge in Bristol.  • Trout: length limit, 10" to 16" protected slot (all fish 10" to 16" must be released); daily limit, 2 trout, only 1 greater than 16"	New Haven/ Bristol	Addison	1	
Nulhegan River			_	
Connecticut River main channel to VT Route 102 bridge, Bloomfield. (R–CT)	Bloomfield	Essex	3	
Ompompanoosuc River				
Connecticut River main channel to US Route 5, Norwich. (R–CT)	Norwich	Windsor	3	EW
Ottauquechee River				
Connecticut River main channel to first highway bridge crossing, Hartland. (R–CT)	Hartland	Windsor	3	
Otter Creek				
Lake Champlain to the top of the dam in the city of Vergennes. (R–LC)  Lake Champlain Boundaries	Vergennes	Addison	2	EW, WC
From the Vermont Railway bridge north of the fishing access upstream (approximately 2 miles) to the Danby–Mt. Tabor Forest Road bridge (Forest Road #10).  Brook, Brown, and Rainbow Trout: season, second Saturday in April to Oct. 31; length limit, none; daily limit, total number of brook trout, brown trout, and rainbow trout, no more than 2	Danby	Rutland	1	
Passumpsic River				
Connecticut River main channel to first highway bridge crossing, Barnet. (R–CT)	Barnet	Caledonia	3	
From top of Gage Dam in St. Johnsbury upstream (approximately 2.4 miles) to the top of Arnold Falls Dams. Moose River: from confluence with Passumpsic River upstream (approximately 350') to the downstream edge of the Concord Avenue bridge in the village of St. Johnsbury.  Brook, Brown, and Rainbow Trout: season, second Saturday in April to Oct. 31; length limit, none; daily limit, total number of brook trout, brown trout, and rainbow trout, no more than 2	St. Johnsbury	Caledonia	1	
Paul Stream				
Connecticut River main channel to VT Route 102 bridge, Maidstone. (R–CT)	Maidstone	Essex	3	
Pinneo Brook				
Winooski River upstream approximately 100' to railroad crossing.  Closed to Fishing: second Saturday in April through May 31  Trout: length limit, 10" to 16" protected slot (all fish 10" to 16" must be released); daily limit, 2 trout, only 1 greater than 16"	Bolton	Chittenden	1	
Porter Brook				
From Caspian Lake upstream to its headwaters.  Closed to Fishing: second Saturday in April through May 31	Greensboro	Orleans County	1	
Poultney River				
Lake Champlain to the Central Vermont Power Dam at Carver Falls in West Haven. (R–LC)	West Haven	Rutland	2	EW, WC
<ul> <li>Lake Champlain Boundaries</li> </ul>				, -

RIVERS AND STREAMS	TOWN	COUNTY	TABLE	ANS <sup>1</sup>
Preston Brook				
<ul> <li>Winooski River upstream approximately 2,600' to first falls.</li> <li>Closed to Fishing: second Saturday in April through May 31</li> <li>Trout: length limit, 10" to 16" protected slot (all fish 10" to 16" must be released); daily limit, 2 trout, only 1 greater than 16"</li> </ul>	Bolton	Chittenden	1	
Ridley Brook				
<ul> <li>Winooski River upstream approximately 1,700' to first falls.</li> <li>Closed to Fishing: second Saturday in April through May 31</li> <li>Trout: length limit, 10" to 16" protected slot (all fish 10" to 16" must be released); daily limit, 2 trout, only 1 greater than 16"</li> </ul>	Duxbury	Washington	1	
Roaring Branch (R-BK)				
From its mouth on the Batten Kill upstream to the downstream side of bridge #14 on Sunderland TH 3 in East Kansas.  Trout: Catch and Release between Oct. 1 and Oct. 31 — all trout must be immediately released	Arlington/ Sunderland	Bennington	1	
Rock River (R-LC)				
Lake Champlain to the first Canadian border crossing.  Lake Champlain Boundaries	Highgate	Franklin	2	EW
Saxtons River				
Connecticut River main channel to US Route 5 bridge, Westminster. (R–CT)	Westminster	Windham	3	
Schoolhouse Brook				
Lake Willoughby upstream 1/4 mile.  Closed to Fishing: second Saturday in April through May 31	Westmore	Orleans County	1	
Stevens River				
Connecticut River main channel to first highway bridge crossing Barnet. (R–CT)	Barnet	Caledonia	3	
Valley Brook				
From Seymour Lake to headwaters.  Closed to Fishing: Oct. 1–Oct. 31	Morgan and Holland	Orleans	1	
Waits River				
Connecticut River main channel to US Route 5 bridge, Bradford. (R–CT)	Bradford	Orange	3	
Walloomsac River				
From the VT/NY border in Bennington upstream to the top of the former Vermont Tissues Plant Dam (downstream of Murphy Road) in Bennington.  Brook, Brown, and Rainbow Trout: season, second Sat in April to Oct. 31; length limit, none; daily limit, total number of brook trout, brown trout, and rainbow trout, no more than 2	Bennington and Shaftsbury	Bennington	1	
Warm Brook				
From its mouth on the Roaring Branch upstream to the base of the so-called Hale Company dam in East Arlington.  Trout: Catch and Release between Oct. 1 and Oct. 31 — all trout must be immediately released	Arlington/ Sunderland	Bennington	1	
Wells Brook				
Lake Willoughby to headwater.  Closed to Fishing: second Saturday in April through May 31	Westmore	Orleans	1	
Wells River				
Connecticut River main channel to US Route 302 bridge, Newbury. (R–CT)	Newbury	Orange	3	
West River				
Connecticut River main channel to US Route 5 bridge, Brattleboro. (R–CT)	Brattleboro	Windham	3	EW
White River				
Connecticut River main channel to Bridge Street bridge (US Route 5), Hartford. (R–CT)	Hartford	Windsor	3	
From the confluence with Lilliesville Brook in Stockbridge downstream 3.3 miles to 220' downstream of the confluence with Cleveland Brook in Bethel.  Brook, Brown, and Rainbow Trout: length limit, 18" minimum length; daily limit, 1 trout; gear restriction, artificial lures and flies only	Stockbridge/ Bethel	All Applicable Counties	1	

### INDEX OF RIVERS AND STREAMS

RIVERS AND STREAMS	TOWN	COUNTY	TABLE	ANS <sup>1</sup>
Williams River				
Connecticut River main channel to US Route 5 bridge, Rockingham. (R–CT)	Rockingham	Windham	3	EW
Willoughby River				
Barton River to Orleans/Brownington Road bridge.  Rainbow Trout and Brown Trout: length limit, minimum length 10"; daily limit, 2 trout	Barton	Orleans	1	
Orleans/Brownington Road bridge to natural falls top.  Closed to Fishing: March 15 through May 31 Rainbow Trout and Brown Trout: length limit, minimum length 10"; daily limit, 2 trout	Barton	Orleans	1	
Natural falls top to Willoughby Lake Outlet  Rainbow Trout and Brown Trout: length limit, minimum length 10"; daily limit, 2 trout	Brownington/ Barton/ Westmore	Orleans	1	
Winooski River				
Lake Champlain to the first railroad bridge (approximately 9 miles) in Winooski and Burlington. (R–LC)  Lake Champlain Boundaries	Winooski/ Burlington	Chittenden	2	EW
From the Winooski One Hydro Dam west of Main Street (US 7) in Winooski and Burlington and extending downstream to the downstream side of the first railroad bridge. (R–LC)  Closed to Fishing: March 16–May 31	Winooski/ Burlington	Chittenden	2	
From Preston Brook mouth upstream (approximately 4.4 miles) to the Ridley Brook mouth.  Trout: length limit, 10" to 16" protected slot (all fish 10" to 16" must be released); daily limit, 2 trout, only 1 greater than 16"	Bolton/ Duxbury/ Waterbury	Chittenden/ Washington	1	
Winooski River in Duxbury and Waterbury, from the top of the Bolton Dam in Duxbury and Waterbury upstream to the Route 2 bridge (east side of Waterbury Village).  Brook, Brown, and Rainbow Trout: season, second Saturday in April to Oct. 31; length limit, none; daily limit, total number of brook trout, brown trout, and rainbow trout, no more than 2	Duxbury/ Waterbury	Washington	1	



# Take The Master Angler Program Challenge

The Master Angler Program recognizes exceptional anglers and the trophy-sized fish they catch from Vermont waters. All qualifying catches are featured on the department's website and in the annual Master Angler Program report. Plus, anglers receive a certificate for each trophy fish caught, and a collectible lapel pin for catching at least five different species of their choice from the list of 33 eligible Master Angler species.

Find the latest entries, rules, qualifying species, application form, and annual reports online at: www.vtfishandwildlife.com





VT Fish & Wildlife fish hatcheries raise more than a million fish annually to restore fish populations and enhance angling opportunities.

### Visit a hatchery to see how fish are reared!

### Why should the kids have all the fun?

Vermont Fish & Wildlife offers a Wild Course for Wild Teachers.



Wildlife Management and Outdoor Education for Educators is a 3-credit course for formal, non-formal and preservice educators of all disciplines and grade levels. Come learn about Vermont's wildlife and fisheries from professional biologists, foresters and educators through handson activities at this one-week course held in July at the Buck Lake Green Mountain Conservation Camp in Woodbury.

Learn more about this course and find other educational resources at:

vtfishandwildlife.com/learn-more/conservation-education



# **Index of Lakes and Ponds**





Waters listed in this index have special regulations that override the general regulations and must be followed. For lakes, ponds, reservoirs, and impoundments NOT LISTED in this index, see Table 1 (page 52).

LAKES AND PONDS	TOWN	COUNTY	TABLE	LAKE AREA (ACRES)	ACCESS <sup>1</sup>	AQUATIC NUISANCE SPECIES <sup>2</sup>		
Adams Reservoir	Woodford	Bennington	1	21				
Adams Reservoir	<ul> <li>Use of fish (alive or dead)</li> </ul>	as bait is prohibited						
Austin Pond	Hubbardton	Rutland	1	33		EW		
Austin Pond	Bass Open Season for Harvest: Second Saturday in June through Nov. 30.							
Bald Hill Pond	Westmore	Orleans	1	108	St	EW		
Daid Hill Polid	<ul> <li>Only open to fishing from second Saturday in April to Oct. 31 (see table 1 for regulations on specific species)</li> </ul>							
	Holland	Orleans	1	40	Sf			
Beaver Pond	<ul> <li>Only open to fishing from second Saturday in April to Oct. 31 (see table 1 for regulations on specific species)</li> <li>Use of fish (alive or dead) as bait is prohibited</li> </ul>							
	Newark	Caledonia	1	6	Sud			
Beck Pond	<ul> <li>Only open to fishing from second Saturday in April to Oct. 31 (see table 1 for regulations on specific species)</li> <li>UPDATE Use of fish (alive or dead) as bait is prohibited</li> </ul>							
	Sunderland	Bennington	1	10	Gf	EW		
Beebe Pond	<ul> <li>Only open to fishing from second Saturday in April to Oct. 31 (see table 1 for regulations on specific species)</li> <li>Use of fish (alive or dead) as bait is prohibited</li> </ul>							
	Berlin	Washington	1	256	Мс	EW		
Berlin Pond	<ul><li>Yellow Perch: daily limit</li><li>UPDATE Largemouth an</li></ul>	t, 10 perch d Smallmouth Bass: general fi:	shing regul	ations (table 1)				

 $<sup>1-</sup>S=State; M+Municipal; G=Federal; U=Utility; P=Private; f=foot\ or\ carry\ in; ud=underdeveloped; t=boats\ on\ trailer; c=cartop; r=regulated.$ 

**Aquatic Nuisance Species** (ANS) spread prevention practices should always be employed when visiting ANY waterbody, regardless of whether a known infestation is present. Invasive species and/or fish diseases could be present but not yet detected. Please follow the recommendations on page 9 to help stop the spread of ANS.

<sup>2 –</sup> EW=Eurasian Watermilfoil; Z=Zebra Mussel; WC=Water Chestnut; VL=Variable-leaf Watermilfoil; LBV=Largemouth Bass Virus; A=Alewife.

LAKES AND PONDS	TOWN	COUNTY	TABLE	LAKE AREA (ACRES)	ACCESS <sup>1</sup>	AQUATIC NUISANCE SPECIES <sup>2</sup>
Dia Assaull Laks	Norton/Averill	Essex	1	828	St	
Big Averill Lake (Great Averill Lake)		, and Lake Trout, and Land and landlocked salmon must				ok trout, brown trout
	Mt. Tabor	Rutland	1	15		
Big Mud Pond	<ul><li>Only open to fishing from</li><li>Use of fish (alive or dead)</li></ul>	n second Saturday in April to o as bait is prohibited	Oct. 31 (see	table 1 for regu	lations on sp	ecific species)
Big Salem Lake	Derby	Orleans	1	764	St	
Salem Lake)	<ul> <li>Catch and Release for sale</li> </ul>	mon between Sept. 1 and Oc	t. 31			
Black Pond	Hubbardton	Rutland	1	24	Sc	EW
nack i oliu	<ul> <li>Bass Open Season for H</li> </ul>	arvest: Second Saturday in J	une throug	h Nov. 30.		
Blake Pond	Sutton	Caledonia	1	8	Sf	
, and i on a	<ul><li>Use of fish (alive or dead)</li></ul>	as bait is prohibited				
Blueberry Lake	Warren	Washington	1	48		
Warren Lake)	<ul> <li>Bass Open Season for H</li> </ul>	arvest: Second Saturday in J	une throug	h Nov. 30.		
	Sunderland	Bennington	1	48		
Bourn Pond	<ul><li>Only open to fishing from</li><li>Use of fish (alive or dead)</li></ul>	n second Saturday in April to o as bait is prohibited	Oct. 31 (see	table 1 for regu	lations on sp	ecific species)
	Sunderland	Bennington	1	44		
Branch Pond	<ul><li>Only open to fishing from</li><li>Use of fish (alive or dead)</li></ul>	n second Saturday in April to as bait is prohibited	Oct. 31 (see	table 1 for regu	lations on sp	ecific species)
Breese Pond	Hubbardton	Rutland	1	22		EW
	<ul> <li>Bass Open Season for H</li> </ul>	arvest: Second Saturday in J	une throug	h Nov. 30.		
Bullhead Pond	Manchester	Bennington	1	8	Sc	
	<ul> <li>Bass Open Season for H</li> </ul>	arvest: Second Saturday in J	une throug	h Nov. 30.		
Carmi, Lake	Franklin	Franklin	1	1,402	St	EW
Franklin Pond)		rst Saturday in May to March and 19" must be released); <b>da</b>				
	Walden	Caledonia	1	4		
Cary Pond		n second Saturday in April to o or dead) as bait is prohibited		table 1 for regu	lations on sp	ecific species)
	Greensboro	Orleans	1	789	Mt	
Caspian Lake		, and Lake Trout, and Land and landlocked salmon must				k trout, brown trou
Champlain, Lake			2		Xt	EW, WC, Z, LBV, A, V
Chittenden Reservoir	Chittenden	Rutland	1	702	St	
Including all tributaries o fist barrier)		nne 1–March 15; <b>UPDATE - ler</b> eleased. <i>Daily Limit:</i> 1 walleye		8 to 20 inches. A	ll walleye un	der 18 inches and
Clude Dand	Derby	Orleans	1	186	Uc	EW
Clyde Pond	<ul> <li>Catch and Release for sale</li> </ul>	mon between Sept. 1 and Oc	t. 31			
Comerford Reservoir CT River)	Waterford/Concord	Caledonia/ Essex	3	777	Ut	
	Granby	Essex	1	10	Mf	
Cow Mountain Pond	<ul><li>Only open to fishing from</li><li>Use of fish (alive or dead)</li></ul>	n second Saturday in April to o as bait is prohibited	Oct. 31 (see	table 1 for regu	lations on sp	ecific species)
	Barton	Orleans	1	763	St	EW
Crystal Lake		, and Lake Trout, and Landi and landlocked salmon must				k trout, brown trout

LAKES AND PONDS	TOWN	COUNTY	TABLE	LAKE AREA (ACRES)	ACCESS <sup>1</sup>	AQUATIC NUISANCE SPECIES <sup>2</sup>
Decel- Decel	Sutton	Caledonia	1	8	Sc	
Duck Pond	<ul> <li>Only open to fishing from</li> </ul>	second Saturday in April to	Oct. 31 (see	table 1 for regul	lations on spe	cific species)
	Salisbury/Leicester	Addison	1	985	St	EW
Dunmore, Lake		, and Lake Trout, and Land and landlocked salmon mus				trout, brown trout,
	Woodbury	Washington	1	188	Pf	
East Long Pond		, and Lake Trout, and Land and landlocked salmon mus				trout, brown trout,
	Charleston	Orleans	1	550	St	EW
Echo Lake		, and Lake Trout, and Land and landlocked salmon mus				trout, brown trout,
	Craftsbury/ Greensboro	Orleans	1	174	St	EW
Elligo, Lake		, and Lake Trout, and Land and landlocked salmon mus				trout, brown trout,
Forest Lake	Averill	Essex	1	62		
	<ul> <li>Only open to fishing from</li> </ul>	second Saturday in April to	Oct. 31 (see	table 1 for regul	lations on spe	cific species)
Forest Lake	Calais/Woodbury	Washington	1	133	St	
(Nelson Pond)		, and Lake Trout, and Land and landlocked salmon mus				trout, brown trout,
Gale Meadows Pond	Londonderry	Windham	1	195	St	EW
- Care meadows i ond	<ul> <li>Bass Open Season for H</li> </ul>	arvest: Second Saturday in J	une throug	h Nov. 30.		
Great Averill Lake	Norton/Averill	Essex	1	828	St	
(Big Averill Lake)	<ul> <li>Brook, Brown, Rainbow rainbow trout, lake trout,</li> </ul>	, and Lake Trout, and Land and landlocked salmon mus	locked Salr t not be mo	<b>non: <i>daily limit</i>,</b> re than 2 in aggr	total of brook regate	trout, brown trout,
	Mt. Tabor	Rutland	1	15		
Griffith Lake	<ul><li>Only open to fishing from</li><li>Use of fish (alive or dead)</li></ul>	second Saturday in April to a as bait is prohibited	Oct. 31 (see	table 1 for regul	lations on spe	cific species)
Half Moon Pond	Hubbardton	Rutland	1	26	St	EW
	<ul> <li>Bass Open Season for H</li> </ul>	arvest: Second Saturday in J	une throug	h Nov. 30.		
	Barnet	Caledonia	1	351	St	
Harveys Lake	rainbow trout, lake trout,	, and Lake Trout, and Land and landlocked salmon mus				trout, brown trout,
Holland Pond	Holland	Orleans	1	325	St	
	<ul> <li>Only open to fishing from</li> </ul>	second Saturday in April to			•	cific species)
	Westmore	Orleans	1		St	
Jobs Pond	<ul><li>Use of fish (alive or dead)</li><li>Brook, Brown, Rainbow</li></ul>	second Saturday in April to Oo as bait is prohibited , <b>and Lake Trout, and Land</b> and landlocked salmon mus	locked Salr	non: daily limit,	total of brook	
Levi Pond	Groton	Caledonia	1	22	Sf	
ZCCC VIII	<ul> <li>Only open to fishing from</li> </ul>	second Saturday in April to	Oct. 31 (see	table 1 for regul	ations on spe	cific species)
	Lewis	Essex	1	68	Gc	
Lewis Pond	<ul><li>Only open to fishing from</li><li>Use of fish (alive or dead)</li></ul>	second Saturday in April to a second Saturday in April to a	Oct. 31 (see	table 1 for regul	lations on spe	cific species)
Lily Pond	Vernon	Windham	1	41		EW
Lily Folia	<ul> <li>Bass Open Season for H</li> </ul>	arvest: Second Saturday in J	une throug	h Nov. 30.		
	Averill	Essex	1	467	Pt	
Little Averill Lake		, and Lake Trout, and Land and landlocked salmon mus				trout, brown trout,
	Wallingford	Rutland	1	18		
Little Rock Pond	<ul> <li>Only open to fishing from</li> </ul>	second Saturday in April to a	Oct. 31 (see	table 1 for regul	lations on spe	cific species)

LAKES AND PONDS	TOWN	COUNTY	TABLE	LAKE AREA (ACRES)	ACCESS <sup>1</sup>	AQUATIC NUISANCE SPECIES <sup>2</sup>
6 1 1 1	Derby	Orleans	1		Sc	
ittle Salem Lake	<ul> <li>Catch and Release for sal</li> </ul>	mon between Sept. 1 and O	ct. 31			
	Westmore	Orleans	1	90	St	EW
ong Pond	<ul> <li>Only open to fishing from</li> </ul>	n second Saturday in April to	Oct. 31 (see	table 1 for regu	lations on spe	cific species)
	Londonderry	Windham	1	109	Sc	
owell Lake	Bass Open Season for H	arvest: Second Saturday in	June throug	h Nov. 30.		
	Maidstone	Essex	1	745	St	
laidstone Lake		r, and Lake Trout, and Land and landlocked salmon mu:				trout, brown tro
Laud Daniel	Sutton	Caledonia	1	10	Sc	
larl Pond	<ul> <li>Only open to fishing fron</li> </ul>	n second Saturday in April to	Oct. 31 (see	table 1 for regu	lations on spe	cific species)
	Peacham	Caledonia	1	82	St	
lartins Pond	<ul> <li>Use of fish (alive or dead)</li> </ul>	•			-	
		r, and Lake Trout, and Land and landlocked salmon mus				trout, brown tro
Memphremagog, Lake	Newport/Derby/ Coventry	Orleans	1	5,966	St	EW
ncluding South Bay)	<ul> <li>Brook, Brown, Rainbow rainbow trout, lake trout,</li> </ul>	, and Lake Trout, and Land and landlocked salmon mu				trout, brown tro
lill Pond	Windsor	Windsor	1	80		EW
iiii Foliu	<ul> <li>Bass Open Season for H</li> </ul>	arvest: Second Saturday in	June throug	h Nov. 30.		
loore Dam Reservoir Et River)	Waterford	Caledonia	3	1,235	Ut	
lorey, Lake	Fairlee	Orange	1	547	St	EW
orey, Lake	<ul> <li>Bass: length limit, minimum</li> </ul>	um length 14"; <b>daily limit</b> , ba	g limit 5 bas	s		
Nud Pond	Hyde Park	Lamoille	1	14		
iuu i oilu	<ul> <li>UPDATE Use of fish (alive</li> </ul>	or dead) as bait is prohibite	d			
elson Pond	Calais/Woodbury	Washington	1	133	St	
Forest Lake)	<ul> <li>Brook, Brown, Rainbow rainbow trout, lake trout,</li> </ul>	r, and Lake Trout, and Land and landlocked salmon mu				trout, brown tro
	Woodbury	Washington	1	171	Pc	
lichols Pond		, and Lake Trout, and Land and landlocked salmon mu				trout, brown tro
	Chittenden	Rutland	1	5		
orth Pond	<ul><li>Only open to fishing fron</li><li>Use of fish (alive or dead)</li></ul>	n second Saturday in April to as bait is prohibited	Oct. 31 (see	table 1 for regu	lations on spe	cific species)
	Ferdinand	Essex	1	22	Pf	
lotch Pond	<ul><li>Only open to fishing from</li><li>Use of fish (alive or dead)</li></ul>		Oct. 31 (see	table 1 for regu	lations on spe	cific species)
	Groton	Caledonia	1	39	Sr	
oyes Pond Seyon Pond)	sunset. Access to waters or ing, by fly casting or trolli	a, second Saturday in April to controlled by Department of ng with a fly rod and reel, us ed off, only from boats rente prohibited).	Forests, Par ing artificial	ks & Recreation; flies with a sing	legal method le hook withou	, open-water fish ut a barb or with
erch Pond	Hyde Park/Wolcott	Lamoille	1	30	Sc	
Zack Woods Pond)	<ul> <li>Only open to fishing from</li> </ul>	n second Saturday in April to	Oct. 31 (see	table 1 for regu	lations on spe	cific species)
	Groton	Caledonia	1	69		
igeon Pond		n second Saturday in April to			lations on spe	cific species)
	Hancock	Addison	1	6	on spc	
leiad Lake		n second Saturday in April to	· · · · · · · · · · · · · · · · · · ·		lations on spe	cific species)

Wilmington   Windham   1   121   St								
Red Mill Pond    Pass Open Season for Harvest: Second Saturday in June through Nov. 30.								
Only open to fishing from second Saturday in April to Oct. 31 (see table 1 for regulations on specific species)   Use of fish (alive or dead) as bait is prohibited   Brattleboro								
Separate								
Bass Open Season for Harvest: Second Saturday in June through Nov. 30.								
Bass Open Season for Harvest: Second Saturday in June through Nov. 30.								
Bass Open Season for Harvest: Second Saturday in June through Nov. 30.   Windsor								
Bass Open Season for Harvest: Second Saturday in June through Nov. 30.  Windsor Windsor 1 60  Bass Open Season for Harvest: Second Saturday in June through Nov. 30.  Whitingham Windham 1 194 St EW  Bass Open Season for Harvest: Second Saturday in June through Nov. 30.  Salem Lake  Derby Orleans 1 764 St EW  Catch and Release for salmon between Sept. 1 and Oct. 31  Morgan/ Charleston Orleans 1 1,769 St  Brook, Brown, Rainbow, and Lake Trout, and Landlocked Salmon: daily limit, total of brook trout, brown rainbow trout, lake trout, and landlocked salmon must not be more than 2 in aggregate  Groton Caledonia 1 39  All Species: open season, second Saturday in April to last Sunday in Oct., between 6:00 a.m. and one hour af sunset. Access to waters controlled by Department of Forests, Parks & Recreation; legal method, open-water ing, by fly casting or trolling with a fly rod and reel, using artificial flies with a single hook without a barb or w barb crimped down or fled off, only from boats rented from the Department of Forests, Parks & Recreation (s and tributary fishing are prohibited).  Shadow Lake  Brook, Brown, Rainbow, and Lake Trout, and Landlocked Salmon: daily limit, total of brook trout, brown rainbow trout, lake trout, and landlocked salmon must not be more than 2 in aggregate  Whitingham Windham 1 112 Ut  Brook, Brown, Rainbow Trout: Open Season, second Saturday in April to Oct. 31, daily limit 6 trout  Leicester Addison 1 101 Sc EW  Only open to fishing from second Saturday in April to Oct. 31 (see table 1 for regulations on specific species)								
Bass Open Season for Harvest: Second Saturday in June through Nov. 30.   Whitingham   Windham   1   194   St   EW     Bass Open Season for Harvest: Second Saturday in June through Nov. 30.   Salem Lake   Derby   Orleans   1   764   St   EW     Gatch and Release for salmon between Sept. 1 and Oct. 31								
Sadawga Pond    Mittingham   Windham   1   194   St   EW    - Bass Open Season for Harvest: Second Saturday in June through Nov. 30.								
Bass Open Season for Harvest: Second Saturday in June through Nov. 30.    Derby Orleans 1 764 St EW								
Bass Open Season for Harvest: Second Saturday in June through Nov. 30.								
Catch and Release for salmon between Sept. 1 and Oct. 31   Morgan/ Charleston   Orleans   1   1,769   St								
Morgan/ Charleston   Orleans   1   1,769   St								
Brook, Brown, Rainbow, and Lake Trout, and Landlocked Salmon: daily limit, total of brook trout, brown rainbow trout, lake trout, and landlocked salmon must not be more than 2 in aggregate    Groton   Caledonia   1   39    - All Species: open season, second Saturday in April to last Sunday in Oct., between 6:00 a.m. and one hour af sunset. Access to waters controlled by Department of Forests, Parks & Recreation; legal method, open-water ing, by fly casting or trolling with a fly rod and reel, using artificial flies with a single hook without a barb or we barb crimped down or fled off, only from boats rented from the Department of Forests, Parks & Recreation (so and tributary fishing are prohibited).    Glover   Orleans   1   210   St    - Brook, Brown, Rainbow, and Lake Trout, and Landlocked Salmon: daily limit, total of brook trout, brown rainbow trout, lake trout, and landlocked salmon must not be more than 2 in aggregate    Whitingham   Windham   1   112   Ut    - Brook, Brown, Rainbow Trout: Open Season, second Saturday in April to Oct. 31, daily limit 6 trout    Leicester   Addison   1   101   Sc   EW    - Only open to fishing from second Saturday in April to Oct. 31 (see table 1 for regulations on specific species)								
Brook, Brown, Rainbow, and Lake Trout, and Landlocked Salmon: daily limit, total of brook trout, brown rainbow trout, lake trout, and landlocked salmon must not be more than 2 in aggregate    Groton   Caledonia   1   39								
Seyon Pond (Noyes Pond)   - All Species: open season, second Saturday in April to last Sunday in Oct., between 6:00 a.m. and one hour af sunset. Access to waters controlled by Department of Forests, Parks & Recreation; legal method, open-water ing, by fly casting or trolling with a fly rod and reel, using artificial flies with a single hook without a barb or we barb crimped down or fled off, only from boats rented from the Department of Forests, Parks & Recreation (seand tributary fishing are prohibited).	n trout,							
Seyon Pond (Noyes Pond)  - All Species: open season, second Saturday in April to last Sunday in Oct., between 6:00 a.m. and one hour af sunset. Access to waters controlled by Department of Forests, Parks & Recreation; legal method, open-water ing, by fly casting or trolling with a fly rod and reel, using artificial flies with a single hook without a barb or w barb crimped down or fled off, only from boats rented from the Department of Forests, Parks & Recreation (s and tributary fishing are prohibited).								
sunset. Access to waters controlled by Department of Forests, Parks & Recreation; legal method, open-water ing, by fly casting or trolling with a fly rod and reel, using artificial flies with a single hook without a barb or w barb crimped down or fled off, only from boats rented from the Department of Forests, Parks & Recreation (s and tributary fishing are prohibited).    Glover								
Shadow Lake  Brook, Brown, Rainbow, and Lake Trout, and Landlocked Salmon: daily limit, total of brook trout, brown rainbow trout, lake trout, and landlocked salmon must not be more than 2 in aggregate  Whitingham Windham 1 112 Ut  Brook, Brown, Rainbow Trout: Open Season, second Saturday in April to Oct. 31, daily limit 6 trout  Leicester Addison 1 101 Sc EW  Only open to fishing from second Saturday in April to Oct. 31 (see table 1 for regulations on specific species)	fish- vith the							
Sherman Reservoir    Sherman Reservoir   Shown, Rainbow, and Lake trout, and landlocked salmon must not be more than 2 in aggregate								
Sherman Reservoir  Brook, Brown, Rainbow Trout: Open Season, second Saturday in April to Oct. 31, daily limit 6 trout  Leicester Addison 1 101 Sc EW  Only open to fishing from second Saturday in April to Oct. 31 (see table 1 for regulations on specific species)	i trout,							
Brook, Brown, Rainbow Trout: Open Season, second Saturday in April to Oct. 31, daily limit 6 trout      Leicester Addison 1 101 Sc EW      Only open to fishing from second Saturday in April to Oct. 31 (see table 1 for regulations on specific species)								
Only open to fishing from second Saturday in April to Oct. 31 (see table 1 for regulations on specific species)								
<ul> <li>Only open to fishing from second Saturday in April to Oct. 31 (see table 1 for regulations on specific species)</li> </ul>								
Ferdinand Essex 1 29 Pf								
<ul> <li>South America Pond</li> <li>Only open to fishing from second Saturday in April to Oct. 31 (see table 1 for regulations on specific species)</li> <li>Use of fish (alive or dead) as bait is prohibited</li> </ul>								
Marlboro Windham 1 68 Str								
■ Only open to fishing from second Saturday in April to Oct. 31 (see table 1 for regulations on specific species)								
Shrewsbury Rutland 1 66								
<ul> <li>Only open to fishing from second Saturday in April to Oct. 31 (see below and table 1 for regulations on specific spe</li></ul>								
Stannard Pond Stannard Caledonia 1 25 Sf								
<ul> <li>Only open to fishing from second Saturday in April to Oct. 31 (see table 1 for regulations on specific species)</li> </ul>								
Cambridge Lamoille 1 8								
<ul> <li>Only open to fishing from second Saturday in April to Oct. 31 (see table 1 for regulations on specific species)</li> <li>Use of fish (alive or dead) as bait is prohibited</li> </ul>								
Waterford Caledonia 1 154 Sud								
Stiles Pond  ■ Yellow Perch: daily limit, 10 perch								
Weathersfield Windsor 1 56 Gt EW								
Stoughton Pond ■ Only open to fishing from second Saturday in April to Oct. 31 (see table 1 for regulations on specific species)								

LAKES AND PONDS	TOWN	COUNTY	TABLE	LAKE AREA (ACRES)	ACCESS <sup>1</sup>	AQUATIC NUISANCE SPECIES <sup>2</sup>	
	Stratton	Windham	1	46			
Stratton Pond	<ul><li>Only open to fishing from</li><li>Use of fish (alive or dead)</li></ul>	n second Saturday in April to C as bait is prohibited	Oct. 31 (see	table 1 for regu	lations on spe	ecific species)	
	Benson/Orwell	Rutland	1	202		EW	
Sunset Lake		<b>, and Lake Trout, and Landl</b> , and landlocked salmon must				k trout, brown trout,	
	Averys Gore	Essex	1	19	Pf		
Unknown Pond	<ul><li>Only open to fishing from</li><li>Use of fish (alive or dead)</li></ul>	n second Saturday in April to ( as bait is prohibited	Oct. 31 (see	table 1 for regu	lations on spe	ecific species)	
	Ferdinand	Essex	1	12	Sf		
Unknown Pond	<ul> <li>Only open to fishing from second Saturday in April to Oct. 31 (see table 1 for regulations on specific species)</li> <li>Use of fish (alive or dead) as bait is prohibited</li> </ul>						
Vail Pond	Sutton	Caledonia	1	16	Sud		
(Big Fish Pond)	<ul> <li>Only open to fishing from</li> </ul>	n second Saturday in April to 0	Oct. 31 (see	table 1 for regu	lations on spe	ecific species)	
Vernon Hatchery Pond	Vernon	Windham	1	10	Sc		
	Only open to fishing from second Saturday in April to Oct. 31 (see table 1 for regulations on specific species)						
Weatherhead Hollow	Guilford	Windham	1	33	St		
	■ Bass Open Season for Harvest: Second Saturday in June through Nov. 30.						
	Maidstone	Essex	1	60	Sc		
West Mtn. Pond	, ,	n second Saturday in April to C e or dead) as bait is prohibited	•	table 1 for regu	lations on spe	ecific species)	
Wheeler Pond	Barton/Caledonia	Orleans	1	15	Sc		
Wileelei i Olid	<ul> <li>Only open to fishing from second Saturday in April to Oct. 31 (see table 1 for regulations on specific species)</li> </ul>						
	Westmore	Orleans	1	1,653	St	EW	
Willoughby, Lake	<ul> <li>Brook, Brown, Rainbow, and Lake Trout, and Landlocked Salmon: daily limit, total of brook trout, brown trout, rainbow trout, lake trout, and landlocked salmon must not be more than 2 in aggregate</li> </ul>						
Zack Woods Pond	Hyde Park/Wolcott	Lamoille	1	30	Sc		
(Perch Pond)	<ul> <li>Only open to fishing from</li> </ul>	n second Saturday in April to C	Oct. 31 (see	table 1 for regu	lations on spe	ecific species)	

# HELPFUL TIPS Before You Back Down the Ramp: 1. "Load before you launch" — put all gear into your boat while in the parking lot, not on the ramp; 2. Loosen any tie-downs, insert plug; 3. Help STOP aquatic hitchhikers: CHECK, DRAIN, DRY. Make it a habit BEFORE launching and BEFORE leaving to carefully inspect and clean your vessel; 4. Back down ramp, launch and secure your boat to dock or on shore; 5. Immediately move and park your vehicle in the appropriate location. Remember: SWIMMING OR SUNBATHING at access areas is prohibited. VIF&W photo by Dylan Smith

# **General Fishing Regulations for Vermont**

### **Table 1: General Fishing Regulations for Vermont.**

Note different regulation for River/Stream and Lake/Pond.

Regulations for all waterbodies NOT listed in the Index of Rivers and Streams (p.38) or the Index of Lakes and Ponds (p.46) fall under this table. Waterbody-specific regulations listed in Index of Rivers and Streams or the Index of Lakes and Ponds override the General Regulations

SPECIES	OPEN SEASONS FOR HARVEST	TYPE OF WATER BODY	MINIMUM LENGTH	DAILY LIMIT	LEGAL METHODS
American Shad	All Year	All	NA	0	Catch and release open-water fishing
Anadromous Atlantic Salmon	No open season	All	NA	0	None
		River/Stream	None	No more than 5 of any one species	Open-water fishing
Bowfin, Mullet (Redhorse), Gar	All Year	Lake/Pond	None	No more than 5 of any one species	Open-water fishing, Ice fishing, Spear gun, Bow and crossbow all with line attached
Brook Trout and	2nd Sat. in April to Oct. 31	River/Stream	None	Total of brook + brown + rainbow = no more than 8	Open-water fishing
Brown Trout and Rainbow Trout	2nd Sat. in April to Oct. 31 and Jan 1 to March 15	Lake/Pond	None	Total of brook + brown + rainbow = no more than 6	Open-water fishing, Ice fishing
		River/Stream	None	No limit	Open-water fishing
Carp, Suckers (Longnose and White), Cull Fish	All year	Lake/Pond	None	No limit	Open-water fishing, Ice fishing, Spear gun, Bow and crossbow all with line attached
Crappie	All Year	All	8″	25	Open-water fishing, Ice Fishing
Lake Sturgeon	No open season	All	NA	0	No fishing
Lake Trout	2nd Sat. in April to		18"	Total of lake trout + landlocked	Open-water fishing
Landlocked Atlantic Salmon	Oct. 31	River/Stream	17"	salmon = no more than 2	
Lake Trout	2nd Sat. in April to		18"	Total of lake trout + landlocked	
Landlocked Atlantic Salmon					
Atlantic Jannon	Oct. 31 and Jan 1 to March 15	Lake/Pond	17"	salmon = no more than 2	Open-water fishing, Ice fishing
Largemouth and Smallmouth Bass		Lake/Pond All	17" 10"		Open-water fishing, Ice fishing  Open-water fishing, Ice fishing
Largemouth and	March 15 2nd Sat. in June to			salmon = no more than 2  Total of largemouth + smallmouth	, 3. 3
Largemouth and Smallmouth Bass	March 15 2nd Sat. in June to March 15	All	10"	salmon = no more than 2  Total of largemouth + smallmouth = no more than 5	Open-water fishing, Ice fishing Catch and release with artificial
Largemouth and Smallmouth Bass Muskellunge	March 15 2nd Sat. in June to March 15 All Year	All	10" NA	salmon = no more than 2  Total of largemouth + smallmouth = no more than 5	Open-water fishing, Ice fishing  Catch and release with artificial lures and flies only
Largemouth and Smallmouth Bass Muskellunge Northern Pike	March 15 2nd Sat. in June to March 15 All Year All Year	All All	10" NA 20"	salmon = no more than 2  Total of largemouth + smallmouth = no more than 5  0  5	Open-water fishing, Ice fishing  Catch and release with artificial lures and flies only  Open-water fishing, Ice fishing
Largemouth and Smallmouth Bass Muskellunge Northern Pike Rainbow Smelt	March 15  2nd Sat. in June to March 15  All Year  All Year	All All All	10" NA 20" None	salmon = no more than 2  Total of largemouth + smallmouth = no more than 5  0  5  No limit	Open-water fishing, Ice fishing Catch and release with artificial lures and flies only Open-water fishing, Ice fishing Open-water fishing, Ice fishing
Largemouth and Smallmouth Bass Muskellunge Northern Pike Rainbow Smelt Sauger	March 15  2nd Sat. in June to March 15  All Year  All Year  All Year  No open season  1st Sat. in May to	All All All All	NA 20" None NA	salmon = no more than 2  Total of largemouth + smallmouth = no more than 5  0  5  No limit  0	Open-water fishing, Ice fishing Catch and release with artificial lures and flies only Open-water fishing, Ice fishing Open-water fishing, Ice fishing None



**Catch and Release:** For species with defined harvest seasons, targeted catch and release angling can occur outside of harvest season, using artificial lures and flies except on those waters/areas that are closed to fishing.

Note: Daily Limits cannot be combined between rivers/streams and lakes/ponds.

# Vermont's Fishing Is Fantastic All Year Long Find fishing opportunities including free fishing clinics at vtfishandwildlife.com **VERMONT WINTER ICE FISHING: VERMONT'S OTHER GREAT WINTER SPORT Annual Free Ice Fishing Day: January 27, 2024** SPRING & SUMMER FROM BOAT OR SHORE, PLENTY TO EXPLORE **Annual Free Spring Fishing Day:** June 8, 2024 FALL FISHING **COOL TEMPS & HOT FISHING ACTION Uncrowded waters & hungry fish**

willing to play!

# **Lake Champlain Regulations**



### Lake Champlain Reciprocal Fishing

A person holding a New York fishing license may take fish from the Vermont portion of Lake Champlain only as far east as a line starting on the north shore of the Poultney River where it empties into East Bay, proceeding generally northerly along the shore to the old Rutland Railroad fill on Colchester Point, then following the western side of the old Rutland Railroad fill to Allen Point on Grand Isle, continuing northerly following the western shore of Grand Isle to Tromp Point, then across The Gut to Bow and Arrow Point, then continuing generally northerly along the western shore of North Hero to Pelots Point, then across the Alburgh passage to the Point of the Tongue, and then along the western shore of the Alburgh peninsula to the United States border with Canada.

When this line crosses a tributary to Lake Champlain, the line shall proceed from the downstream most point of land on one side of the tributary to the downstream most point of land on the other side of the tributary.

Holders of Vermont fishing licenses may fish Lake Champlain west of the Vermont/New York border to the New York shore. They may not fish in South Bay or New York tributaries to Lake Champlain. See map, to right.

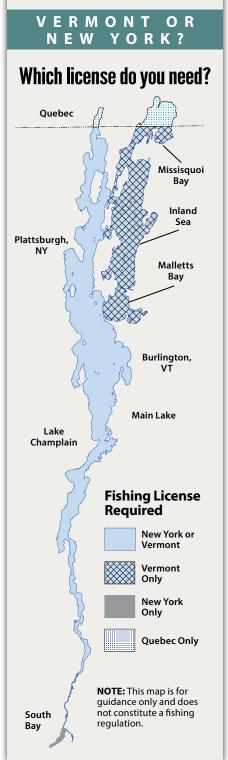
**NOTE:** Some fishing season dates, length limits, daily creel limits, and other regulations are different in New York and Vermont. When fishing in Vermont, anglers must observe Vermont regulations. When fishing in New York, anglers must follow the regulations that apply in New York. Be sure to obtain copies of each state's fishing regulations.

For Lake Champlain baitfish regulations, see pages 25–29.

## Lake Champlain Waters

Lake Champlain includes setbacks at the same level and major tributaries to the lake to the following boundaries:

- Dead Creek to Panton Road bridge in Panton
- East Creek to the falls in Orwell (downstream of Mount Independence Road)
- Lamoille River to the top of first dam (Peterson Dam) in Milton
- LaPlatte River to the falls in Shelburne (under Falls Road bridge)
- Lewis Creek to the falls in North Ferrisburgh (just upstream of Old Hollow Road)
- Little Otter Creek to the falls in Ferrisburgh Center (downstream of Little Chicago Road)
- Malletts Creek to the first falls upstream of Roosevelt Highway (U.S. Route 2 and U.S. Route 7) in Colchester
- Mill River in Georgia to the falls in Georgia (just upstream of Georgia Shore Road bridge)
- Missisquoi River to the top of Swanton Dam in the village of Swanton
- Mud Creek to the dam in Alburgh (just upstream of Route 78 bridge)
- Otter Creek to the top of the dam in the city of Vergennes
- Poultney River to Central Vermont Power (Green Mountain Power Dam) at Carver Falls in West Haven
- Rock River to first Canadian border crossing
- Winooski River to the Winooski One hydropower dam west of Main Street (U.S. Route 7) in Winooski and Burlington.



### **Table 2: General Fishing Regulations for Lake Champlain**

General Fishing Regulations for Lake Champlain include the setbacks at the same water level and the lower portion of its tributaries as defined on page 54. Spawning waters are not included.

### Lake Champlain Open-Water Fishing—Number of Lines/Rods:

A person may take fish only by using not more than **two lines** of which he or she has immediate control over all lines. Each line may not have more than two baited hooks or three artificial flies or two lures with or without bait.

SPECIES	OPEN SEASON FOR HARVEST	MINIMUM LENGTH	DAILY LIMIT	LEGAL METHODS
Bowfin, Mullet (Redhorse), Gar	All year	None	No more than 5 of any one species	Open-water and Ice fishing, Spear gun, Bow and crossbow all with line attached
	March 25 to May 25			Shooting, hand-held spearing
Brook Trout and Brown Trout and Rainbow Trout	All year	12″	Total of brook + brown + rainbows = no more than 3	Open-water and Ice fishing
Bullhead	All year	None	No limit	Open-water and Ice fishing
Bulinead	March 25 to May 25	None	No limit	Shooting, hand-held spearing
Carp, Suckers (Longnose and White), Cull Fish	All year	None	No limit	Open-water and Ice fishing, Spear gun, Bow and crossbow all with line attached
	March 25 to May 25			Shooting, hand-held spearing
Chain Pickerel	All year	N	10	Open-water and Ice fishing
Chain Pickerei	March 25 to May 25	None		Shooting, hand-held spearing
Crappie	All year	8"	25	Open-water and Ice fishing
Lake Sturgeon	No open season	NA	0	No fishing
Lake Trout	All year	15"	3	Open-water and Ice fishing
Landlocked Atlantic Salmon	All year	15″	2	Open-water and Ice fishing
Largemouth and Smallmouth Bass	2nd Sat. in June to Nov. 30	12"	Total of largemouth + smallmouth = no more than 5	Open-water fishing
Muskellunge	All year	NA	0	Catch and release with artificial lures and flies only
Northern Pike	All year	20"	5	Open-water and Ice fishing
Northern Pike	March 25 to May 25	- 20"		Shooting, hand-held spearing
Rainbow Smelt	All year	None	No limit	Open-water and Ice fishing
Sauger	No open season	NA	0	None
Walleye	1st Sat. in May to March 15	18"	3	Open-water and Ice fishing
Yellow Perch	All year	None	No limit	Open-water and Ice fishing
All Other Species	All year	None	No limit	Open-water and Ice fishing



**Catch and Release:** For species with defined harvest seasons, targeted catch and release angling can occur outside of harvest season, using artificial lures and flies except on those waters/areas that are closed to fishing.



# **Connecticut River Regulations**

### **Table 3: General Fishing Regulations for the Connecticut River**

General Fishing Regulations for the Connecticut River for that portion of the river between New Hampshire and Vermont. "Connecticut River" means all waters of the river, including the bays, setbacks, and tributaries, only to the first highway bridge crossing said tributaries on the Vermont and New Hampshire sides.

Licenses: All New Hampshire- and Vermont-resident fishing licenses are valid for the taking of fish from the Connecticut River as defined above. All other nonresidents with a New Hampshire nonresident fishing license shall only take fish east of the Vermont low- water mark while on the Connecticut River.

**Season:** Open to fishing all year, except no fishing Oct. 16–Dec. 31 from the confluence of the Upper Ammonoosuc River and the Connecticut River in Northumberland, New Hampshire, to the northern boundary of the town of Canaan, Vermont.

**Devices:** No more than six ice fishing devices shall be used to take fish while ice fishing. When fishing in open water, no more than two lines may be used. Lead sinkers and lead jigs one ounce or less, regardless of length, are prohibited.

**Species Rules:** The rules below apply during the open season.

	SPECIES RULES: The rules below apply during the open season for fishing.
American Shad	Catch and release only.
Atlantic Salmon	• No open season for Atlantic salmon until declared by the Connecticut River Atlantic Salmon Commission.
Brook, Brown and Rainbow Trout	<ul> <li>The season for taking brook, brown, or rainbow trout by all legal methods shall open on Jan. 1 and close Oct. 15.</li> <li>Through open water, the daily limit is 5 fish or 5 pounds (whichever limit is first reached), except the daily limit is 1 fish from the Samuel Moore Dam downstream to the Route 18 bridge.</li> <li>Through the ice, the daily limit is 2 fish, except the daily limit is 1 fish from the Samuel Moore Dam downstream to the Route 18 bridge.</li> <li>Fishing for trout is closed from 2 hours after sunset to 1 hour before sunrise daily. See NH Fishing Digest.</li> </ul>
Black Bass (Largemouth and Smallmouth Bass)	<ul> <li>The daily bag limit for black bass from Jan. 1 to March 31 is 2 fish, of which only 1 bass may be greater than 16". The daily limit for black bass from April 1 to May 14 and June 16 to June 30 is 2 fish.</li> <li>Between May 15 and June 15, all black bass shall be immediately released unharmed, at the site of catch, to the waters from which taken.</li> <li>The daily limit for black bass from July 1 through Dec. 31 is 5 fish.</li> <li>During the period beginning May 15 and ending June 15, black bass shall be taken only by artificial lures and flies.</li> </ul>
Carp	• May be taken by any legal method, and by bow and arrow with cord attached, in that part of the river beginning at the point on the northern boundary of Grafton County in New Hampshire, which is directly opposite the town of Concord, Vermont, south to the Massachusetts border.
Horned Pout	■ The daily limit is 25 fish.
Northern Pike	■ The daily limit is 1 fish; minimum total length 28".
Pickerel	■ The daily limit is 10 fish.
River Herring	Closed to the taking of alewives and blueback herring.
Walleye	■ No person shall take walleye 16″–18″; the daily limit is 4 fish, of which only 1 can be larger than 18″.
All Other Species	<ul> <li>The daily limit for black crappie, white perch, yellow perch, and sunfish is 25 fish for each species.</li> <li>The daily aggregate possession limit is 50 fish for all listed species, including horned pout.</li> </ul>

### **Special Exceptions**

- From the Murphy Dam in Pittsburg, New Hampshire, downstream to the highway bridge that crosses the river from West Stewartstown, New Hampshire, to Canaan, Vermont: from Jan. 1 to March 31, catch and release only with barbless lures and flies.
- From a point 1,600' upstream from the bridge in North Stratford, New Hampshire, upstream to a point 250' below the Lyman Falls Dam in North Stratford, New Hampshire, and marked by a sign, the following restrictions shall apply:
  - Fishing shall be permitted by artificial lures and flies only. All lures and flies shall have barbless hooks or shall have all barbs pinched so they will
    not interfere with removal of the hook from the fish. All fish are to be immediately released unharmed.

### Fishways Closed

- Vernon Dam in Vernon, Vermont, and Hinsdale, New Hampshire, shall be closed to all fishing to a point 150' below the dam.
- Wilder Dam in Wilder, Vermont, and Lebanon, New Hampshire, shall be closed to all fishing to a point 150' below the dam.



# Experience: Control of the control

More than 200 lakes, rivers, and streams from the St. Lawrence River to the Adirondack Mountains,



воок your room: VisitSTLC.com



SCAN TO REQUEST A FREE ANGLER'S GUIDE.

For more information: 1.877.228.7810







### **Vermont Fish & Wildlife Department**

Agency of Natural Resources 1 National Life Drive, Davis 2 Montpelier, VT 05620-3702 (802) 828-1000

Office Hours: 7:45 am–4:30 pm, Monday–Friday Website: www.vtfishandwildlife.com

General Information
Commissioner's Office(802) 828-1454
License Center(802) 828-1190 Dewey Building National Life Drive Montpelier, VT 05620
Business Office(802) 828-1000
Law Enforcement (802) 828-1483
Fish (802) 828-1000
Public Outreach (802) 828-1000
<b>Hunter Education</b> (802) 828-1193
Hunter Education       (802) 828-1193         Wildlife       (802) 828-1000

### **Vermont Fish & Wildlife District Offices**

### Barre District Natural Resources Office

5 Perry Street, Suite 40 Barre, VT 05641 (802) 476-0199

### Fish & Wildlife Laboratory

Roxbury, VT 05669 (802) 485-7566

### Essex District Natural Resources Office

111 West Street Essex Jct, VT 05452 (802) 878-1564

### Rutland District Natural Resources Office

271 North Main Street, Suite 215 Rutland, VT 05701 (802) 786-0040

### St. Johnsbury District Natural Resources Office

374 Emerson Falls Rd, Suite 4 St. Johnsbury, VT 05819-2099 (802) 751-0100

### Springfield District Natural Resources Office

100 Mineral Street, Suite 302 Springfield, VT 05156 (802) 289-0603

### Dead Creek Wildlife Management Area

966 Route 17 West Addison, VT 05491 (802) 759-2398

### Education Ctr. Kehoe Conservation Camp

636 Point of Pines Road Castleton, VT 05735 (802) 265-3301

Warden Service Headquarters	802 828-1483 or
•	802 828-1529
Chief Warden:	Col. Justin Stedman
Deputy Chief:	Maj. Sean Fowler
Administrative Assistant:	Lucy Herring
Enforcement & Recruitment Assistant:	Hope Cary
Boating Enforcement & Education:Sgt. Jen	na Reed – (802) 279-9058

### **Northwestern District**

WARDEN	STATE POLICE OFFICE TEL.	DIRECT (802)	PATROL DISTRICT
Lt. Currier, Robert	Essex Office 879-5669		Northwest
Sgt. Joyal, Dana	878-7111	498-5469	Charlotte
Spc. Snyder, Dustin	524-5993	279-9275	St. Albans
Barrett, Chad	229-9191	224-6324	Waterbury
Coffey, Ethan	878-7111	793-3114	Hyde Park
Hungerford, Josh	524-5993	498-5468	Enosburg
Sargent, Asa	878-7111	793-6705	Burlington
Schmid, Jeremy	878-7111	595-4815	Underhill
Theil, Matt	524-5993	224-6157	Alburg

### Northeastern District

WARDEN	STATE POLICE OFFICE TEL.	DIRECT (802)	PATROL DISTRICT
Vacant	St. Johnsbury Office 751-0103		Northeast
Sgt. Hazard, Randy	334-8881	793-3321	Canaan
Circe, Dustin	229-9191	793-6629	Montpelier
Jackman, Cody	748-3111	279-3560	Lyndonville
Johnson, Jacob	334-8881	917-6264	Derby
Palmer, Katie	748-3111	353-9535	Hardwick
Scott, Mike	229-9191	279-7817	Bradford
Seegers, Will	748-3111	498-5351	St. Johnsbury
Goodwin, Justin	334-8881	595-2509	Newport
Vacant	748-3111		Barton
Vacant	748-3111		Lunenburg

### **Central District**

WARDEN	STATE POLICE OFFICE TEL.	DIRECT (802)	PATROL DISTRICT
Vacant	Rutland Office 786-3865		Central
Sgt. Whipple, Jeffrey	234-9933	535-5220	Fairlee
Spc. Whitlock, Dale	388-4919	777-6269	New Haven
Butler, Wesley	773-9101	793-2757	Salisbury
Serra, Abigail	773-9101	793-1270	Rutland
Daversa, Louis	773-9101	595-9034	Fair Haven
Lockerby, David	234-9933	917-6263	Hartford
Troung, John	229-9191	595-3302	Northfield
Kline, Bella	234-9933	595-3533	Randolph

### **Southern District**

WARDEN	STATE POLICE OFFICE TEL.	DIRECT (802)	PATROL DISTRICT
Lt. Gravelle, Jason	Springfield Office 289-0603		Southern
Sgt. Carey, Timothy	773-9101	793-2776	Mt. Holly
Spc. Buttle, Travis	442-5421	777-6281	Bennington
Isherwood, Kyle	722-4600	279-8935	Londonderry
Lumsden, Nate	722-4600	595-3526	Springfield
Price, Kelly	257-7101	380-3723	Brattleboro
Vacant	722-4600		Athens
Turner, Justin	442-5421	595-8754	Poultney
Watkin, Richard	722-4600	793-9416	Wilmington
Vacant	773-9101		Manchester

### **U.S. Fish & Wildlife Service**

### Lake Champlain Fish & Wildlife Conservation Office

Winston Prouty Federal Building 11 Lincoln St. Essex Jct., VT 05452 (802) 662-5300

### Silvio Conte National Fish & Wildlife Refuge

Nulhegan Basin Division 5396 Route 105 Brunswick, VT 05905 (802) 962-5240 x112

### **Eisenhower Fish Hatchery**

4 Holden Road North Chittenden, VT 05763 (802) 483-6618

### **Agency of Natural Resources**

Forests, Parks, & Recreation ......(802) 828-1534 Park Reservations.....(888) 409-7579 Department of Environmental Conservation......(802) 828-1556

**Rabies Hotline** ....... 1-800-472-2437 (800-4-RABIES)

### **USDA Wildlife Services** ......(802) 223-8690

### **Green Mountain National Forest**

### Green Mountain National **Forest Headquarters**

PO Box 220 Rutland, VT 05702 (802) 747-6700

### Manchester Ranger District

2538 Depot Street Manchester Center, VT 05255 (802) 362-2307 (voice/TDD)

### **Rochester Ranger District**

99 Ranger Road Rochester, VT 05767-9431 (802) 767-4261 (voice/TDD)

### Vermont Chamber of Commerce

www.visitvt.com......(802) 223-3443

### **Vermont Department of Tourism & Marketing**

www.VermontVacation.com ......1-800-VERMONT www.thinkvermont.com

### VT FISH & WILDLIFE BOARD

The Vermont Fish & Wildlife Department Board of Directors has fourteen members—one from each county. They are appointed by the governor for six year terms. The board enacts hunting, fishing and trapping regulations.

### **Caledonia County**

Brad Ferland, Chair Hardwick, VT Brad.Ferland@partner.vermont.gov November 1, 2020 to February 28, 2026

### **Addison County**

Robert Patterson

Lincoln, VT Robert.Patterson@partner. vermont.gov May 1, 2022 to February 29, 2028

### **Bennington County**

**Neal Hogan** 

Bennington, VT Neal.Hogan@partner.vermont.gov May 1, 2022 to February 29, 2028

### **Chittenden County**

**Allison Frazier** Richmond, VT

Allison.Frazier@partner.vermont.gov September 2, 2022 to February 28, 2026

### **Essex County**

Missisquoi National

29 Tabor Point Road

Swanton, VT 05488

**White River Hatchery** 

Wildlife Refuge

(802) 868-4781

Bethel, VT 05032

(802) 234-5937

Route 107

Michael Kolsun

Brighton, VT

Michael.Kolsun@partner.vermont.gov April 25, 2018 to February 29, 2024

### **Franklin County**

Jay Sweeny

St. Albans, VT

Jay.Sweeny@partner.vermont.gov March 1, 2019 to February 28, 2025

### **Grand Isle County**

Bryan McCarthy

North Hero, VT Bryan.McCarthy@partner. vermont.gov

July 1, 2018 to February 29, 2024

### **Lamoille County**

Jamie Dragon

Stowe, VT Jamie.Dragon@partner.vermont.gov September 20, 2021 to February 28, 2027

### **Orange County**

Michael Bancroft

West Topsham, VT Michael.Bancroft@partner. vermont.gov

March 1, 2019 to February 28, 2025

### **Orleans County**

**Paul Noel** 

Irasburg, VT Paul.Noel@partner.vermont.gov March 1, 2023 to February 28, 2029

### **Rutland County**

Martin Van Buren

Poultney, VT Martin.VanBuren@partner. vermont.gov

March 1, 2023 to February 28, 2029

### **Washington County**

**Brian Bailey** 

Barre, VT

Brian.Bailey@partner.vermont.gov March 1, 2019 to February 28, 2025

### **Windham County**

**David Deen** 

Westminster, VT David.Deen@partner.vermont.gov September 20, 2021 to

February 28, 2027

### **Windsor County**

Nicholas Burnham

Hartland, VT

Nicholas.Burnham@partner.

vermont.gov

May 1, 2022 to February 29, 2028

**Buy Your License Online** www.vtfishandwildlife.com

The Vermont Agency of Natural Resources operates its programs, services, and activities without discriminating on the basis of race, religion, creed, color, national origin, ancestry, place of birth, disability, age, marital status, sex, sexual orientation, gender identity, or breastfeeding. For Questions, Complaints or Free Language Services write to anr.civilrights@vermont.gov, or address complaints to the Office of Diversity, Inclusion and Civil Rights of the U.S. Department of the Interior at: 1849 C Street, NW Washington, D.C. 20240.

### VERMONT FISH & WILDLIFE BENEFITS ALL VERMONTERS



When you purchase a hunting or fishing license, pay an excise tax on hunting, fishing or boating equipment, buy a Habitat Stamp or Conservation Plate, or give to the Nongame Fund, you're helping the department fulfill our mission of conserving all species of fish, wildlife, and plants and their habitats for the people of Vermont.

### WHAT WE DO

### Conservation

Restoring native species such as beaver, moose, wild turkey, and peregrine falcon, and conserving

endangered species including lake sturgeon, bald eagles, turtles,

and bats.

Working with private landowners and towns to create habitat management plans and conservation planning initiatives.

Reviewing Act 250 and Act 248 land use permits to address impacts to important wildlife habitat.

Sustaining wildlife for the next generation and ensuring that our grandchildren will still be able to see brook trout, butterflies, birds, and bears.

### Safety

Improving wildlife crossings to keep large animals such as moose and deer off highways.

> Dealing with nuisance wildlife, including rabid animal response, beaver damage mitigation, and black bear conflicts.

Assisting in searches for people who are lost or injured in remote areas by our highly skilled and experienced wardens.

### Education

Educating almost 900 campers a year on ecology and natural history at our Green Mountain Conservation Camps at Kehoe and Buck Lake.

Certifying nearly 4,000 Vermonters a year through hunter safety courses, and teaching 7,000 students to fish through the Let's Go Fishing Program.

Keeping the public informed about wildlife through news articles, public meetings, Facebook, wildlife festivals, and other events.

### Public Access

Managing more than 130,000 acres of important wildlife habitat and natural communities on over 100 Wildlife Management Areas for all to enjoy.

Partnering with land trusts to put conservation easements on private property that improve habitat and provide public access.

Maintaining over 200 fishing access sites, parking areas and wildlife viewing platforms.







Firearms: Buy, Sell, Trade, Appraisals • Archery: Bows, Crossbows, 20-yard indoor lanes
Fishing • Reloading • Prospecting • Trapping • Muzzleloaders • Gun Safes • Kayaks • AND MORE!
Fishing and Hunting licenses for Vermont, Maine, New Hampshire, New York