dnr.maryland.gov



MARYLAND GUIDE TO

FISHIRG 2024 AND CRABBING

OLD NAVY Solution Street

Also inside...

- License Information
- Seasons, Sizes and Limits

 Fish Identification
 Public Lakes and Ponds Tidal/Nontidal Dividing Lines
Oysters and Clams

ATLANTIC OCEAN | CHESAPEAKE BAY | COASTAL BAYS | NONTIDAL

why get | **to save** towing? | **the day**

With 600+ boats in 300+ locations across the country, we're ready to rush to your aid when you need help on the water. One call and we're on the way to save your day.



rowBoatU.S

Details of services provided can be found online at BoatUS.com/Agree. TowBoatU.S. is not a rescue service. In an emergency situation, you must contact the Coast Guard or a government agency immediately.

dnr.maryland.gov





What's New6				
Department of Natural Resources Addresses and Phone Numbers8				
Natural Resources Police Information8				
Maryland Wildlife Crimestoppers8				
License Information10–13				
Recreational Crab License and Crab Pot Registration13				
License Free Fishing Areas 13				
Bowfishing14				
General Definitions14				
Sport Fishing Regulations				
Nontidal 16				
Chesapeake Bay, coastal bays, Atlantic Ocean17				

Seasons, Sizes and Limits					
Nontidal 18					
Chesapeake Bay and Tidal tributaries20					
Atlantic Ocean, coastal bays and tributaries21					
Put-and-Take Trout Fishing Areas22–23					
Special Management Areas					
Trout 24–25					
All Species26					
Bass Fishing					
Potomac River Boating and Safety Information					
•					
Fish Identification					
Public Lakes and Ponds 32–33					

Tidal/Nontidal Dividing Lines			
Invasive Species			
Striped Bass			
Blue Crabs			
Oysters and Clams43			
Highly Migratory Species and Sharks44-45			
FishMaryland 46			
Award Species and Minimum Sizes46			
Sport Fish State Records Rules			
and Procedures 47			
State Records 47			
Marine Mammals and Sea Turtles48			

On the Cover

Pictured are: Badesh Latchman, Bryson Latchman, Andy Latchman, Theresa Latchman, Candice Butrim, Christine Peter, Joseph Peter and Zachariah Peter Photo courtesy of Badesh Latchman

LICENSE FREE FISHING DAYS!

In Maryland, anyone may fish without a recreational fishing license on June 1, June 8 and July 4, 2024.

All other fishing regulations apply.



Wes Moore, Governor Josh Kurtz, Secretary

Maryland Department of Natural Resources Fishing and Boating Services Tawes State Office Building 580 Taylor Avenue, B-2 Annapolis, MD 21401-2352 410-260-8300 800-688-3467 dnr.maryland.gov/fisheries customerservice.dnr@maryland.gov

SUBSCRIBE TO THE DEPARTMENT'S EMAIL LIST

dnr.maryland.gov/fisheries/ pages/email.aspx



This publication is intended as a guide only. Rules are subject to change. It is the angler's responsibility to know and abide by all rules. For statutes see the Natural Resources Article of the Annotated Code of Maryland. For regulations see the Code of Maryland Regulations, Title 08. Maryland statutes and regulations can be found at the following web sites:

- Statutes: mgaleg.maryland.gov/2024RS/Statute_ Web/gnr/gnr.pdf
- Regulations: dsd.maryland.gov/regulations/Pages/ default.aspx
- Public Notices: dnr.state.md.us/fisheries/pages/pub_ notices.aspx

STAY CONNECTED!

- Follow Fishing and Boating Services:
 - **Twitter**-*twitter.com/mddnrfish*
 - Facebook_facebook.com/
 - marylanddnrfisheries/
- Share your fishing story on the Angler's Log-dnr.maryland.gov/fisheries/pages/recreational/anglers_log.aspx

Sport Fisheries Advisory Commission

This commission is comprised of individuals from across the state who represent the interests of various recreational fishing constituencies. Information related to the commission is found on the department website under *dnr.maryland.gov/fisheries*.

Commissioners

Jason Andrick Trout Unlimited, Coldwater Fisheries

Beverly Fleming Marine and Ocean Surf Fisheries, Assateague Mobile Sportsfishermen's Association

Sewell Frey Aquaculture Industry

Edward Green Tidal Fisheries, Charter Boat Captain

Sonny Gwin Tidal Fisheries Advisory Commission Liaison

Roger Krone Tidal Fisheries

Phil Langley Tidal Fisheries, Charter Boat Captain

Scott Lenox – *Vice-Chairperson* Marine Fisheries

Raymond P.Morgan II Nontidal Fisheries Western Maryland Irvin Mull Nontidal, Tidal Fisheries

Eric Packard Nontidal, Tidal Fisheries Glenn Schultz

Fishing at Large,

Conservation **David Sikorski** – *Chairperson* Coastal Conservation Association

David M. Sutherland Marine Conservation and Economics

Roger Trageser Nontidal, Tidal Largemouth & Smallmouth Bass Fisheries, Maryland Bass Nation

Dan Walsh Tidal Fisheries, Heroes on the Water

James Wommack Tidal, Marine Fisheries

The Maryland Guide to Fishing and Crabbing is a publication of the Maryland Department of Natural Resources, Fishing and Boating Services. Political advocacy ads, ads promoting alcohol or tobacco and ads of a sexual nature will not be accepted. The department is not responsible for advertising claims contained herein. The department disclaims any liability regarding product pricing, claims, descriptions, availability, or condition. No warranty is expressed or implied concerning product errors, omissions or misprints.

This program receives Federal financial assistance from the U.S. Fish and Wildlife Service. Under Title VI of the 1964 Civil Rights Act, Section 504 of the Rehabilitation Act of 1973, Title II of the Americans with Disabilities Act of 1990, the Age Discrimination Act of 1975, and Title IX of the Education Amendments of 1972, the U.S. Department of the Interior prohibits discrimination on the basis of race, color, national origin, age, sex, or disability.

If you believe that you have been discriminated against in any program, activity, or facility, or if you need more information, please write to:

Office of Fair Practice Department of Natural Resources 580 Taylor Ave., C-3 - Annapolis MD 21401 Telephone: (410)260-8058 Email: ndc.dnr@maryland.gov

Office of Civil Rights Dept. of Interior 1849 C Street, NW Washington, D.C., 20240



Williamstown, MA | Birmingham, AL

About this Guide

This high-quality regulation guide is offered to you by the Maryland Department of Natural Resources through its unique partnership with J.F. Griffin Publishing.

The revenue generated through ad sales significantly lowers production costs and generates savings. These savings translate into additional funds for other important agency programs.

If you have any feedback or are interested in advertising, please contact us at 413.884.1001 or at www.JFGriffin.com

Graphic Design: Jon Gulley, Dane Fay, Evelyn Haddad, Chris Sobolowski





This guide is also available online at

eRegulations.com

Kent County Maryland You're welcome here.

A fisherman's paradise. Explore rustic tributaries or harvest the bounty of the Chesapeake Bay.



PLAN YOUR NEXT CATCH
KENTCOUNTY.COM/VISITORS







Secretary Josh Kurtz

Welcome to another season of fishing and crabbing in Maryland!

From the coldwater streams of the Appalachian Mountains to the pounding surf of the Atlantic Ocean, opportunities for world-class sportfishing abound in Maryland.

In Maryland, we know that fishing is more than just a pastime-it's an integral part of our cultural identity.

At the Department of Natural Resources, we use sound science to guide conservation of our aquatic resources as a way to offer the best experience, whether you are fly-fishing a quiet stream or trolling out on the Chesapeake Bay.

Thousands of miles of waterfront of varied terrain provide the backdrop in our fishing and wildlife management areas, state parks, and state forests. To increase these opportunities to enjoy Maryland nature, we continue to acquire, conserve, and protect lands so that all Marylanders and visitors can enjoy them.

Outdoor activities like fishing and crabbing also provide significant economic benefits to our state. Recreational anglers who bring home blue catfish or a bushel of crabs for a special meal support local businesses such as tackle shops, marinas, and bait providers.

We work with countless partners throughout the state to protect our waterways and the species that inhabit them by promoting wise use and careful stewardship. The state's anglers are key to this effort as well. Maryland's sportsmen and sportswomen play an essential role in conserving and promoting the long-term sustainability of these species. The information in this guide is based on regulations and laws developed with your input.

Above all, we must pass down our knowledge and experience to the next generation who will take to Maryland's waters. When you go out fishing this year, be sure to introduce this beloved pastime to someone new.

Josh Kurtz Secretary Maryland Department of Natural Resources





Photo by John Mullican

CARLISLE'S MARINE



Customer Satisfaction since 1949



CRABBING SUPPLIES • TACKLE BOATING ACCESSORIES

As always we take pride in our work and the products we sell!

www.CarlislesMarine.com

CARLISLE'S MARINE, INC. 49 ARTISAN DRIVE • SMYRNA, DE MON-FRI 7:30A-5P • SAT 7:30A-NOON 302-389-0100















WHAT'S NEW

2023 STATE RECORDS				
NONTIDAL				
Fallfish	3.01 lbs.	Bryson Meyers	6/16/2023	
rainisii	North Branch Potomac River. Westernport			
CHESAPEAKE				
Florida Pompano	6.44 lbs.	Bobby Graves	9/17/2023	
	Bloodsworth Island			
Chaonahaad	16.6 lbs.	Brian Summerlin	9/17/2023	
Sheepshead	Tangier Sound off Crisfield			
ATLANTIC				
Great Barracuda	13.0 lbs.	Stephen Humphrey	10/06/2023	
	Washington Canyon			
Pompano Dolphinfish	2.0 lbs.	Chris Stafford	9/20/2023	
Poinpano poipnintish	Poor Man's Canyon			
INVASIVE				
Northern Snakehead	21.0 lbs.	Damien Cook	7/5/2023	
	A Dorchester County river			



WHAT'S NEW

STATEWIDE:

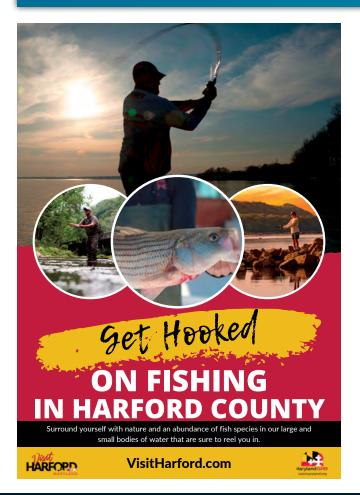
- Now illegal to use largemouth bass, smallmouth bass, striped bass (and hybrids), walleye, muskellunge, tiger muskellunge, Northern pike, pickerel, brown trout, or brook trout as bait
- Maryland now has a Black Bass Conservation Fund for anyone to donate any amount to black bass conservation in Maryland (see p. 28)

IN TIDAL WATERS:

• There is a catch limit for longnose gar (see p. 20)

IN NONTIDAL WATERS:

- There is a new Youth-Only Trout Day (see p. 26 for more information)
- · You can now use cut bait (limit of 1 quart)
- There is a protected 18"-21" slot size for walleye in Deep Creek Lake (see p. 18)
- On Opening Day of trout season (March 30, 2024), the new start time in all Closure 1 and Closure 2 trout fishing areas is 6:30 a.m.







LEGENDARYFISHINGFISHINGAWALTSIAWALTSI

t only takes one light tackle hook-up for you to understand why they are called Steelhead.

Anglers from around the world will tell you that these underwater lightning bolts do more than steal your bait. By the time they have had their way with you, they'll have stolen your heart and soul.

and soul. Whether heading upstream for a fall feeding

frenzy or dropping back to Lake Ontario in the spring, these 5-10 lb. "chromers" will give you the freshwater fight that brings you back for more.

Let this be your year to experience the legendary waters of the Salmon River -- long regarded as one of North America's premier fishing destinations!

visitoswegocounty.com



call US AT: 315.349.8322

ADDRESSES AND PHONE NUMBERS

Licensing and Registration Service Centers

- Licensing and Registration Service Centers are open by appointment only. For more information, please visit *dnr.maryland.gov/Pages/licensing.aspx* or call 866-344-8889.
- Annapolis Service Center 160 Harry S. Truman Pkwy. Mailing address: P O Box 1869 Annapolis, MD 21404 410-260-3220 / 410-260-3281 (fax) Annapolisrsc.dnr@maryland.gov
- Bel Air Service Center 501 West MacPhail Rd. #2 Bel Air, MD 21014 410-836-4550 / 410-836-4562 (fax) Belairrsc.dnr@maryland.gov
- Centreville Service Center 120 Broadway Ave. Ste. 5 Centreville, MD 21617 410-819-4100 / 410-819-4110 (fax) Centrevillersc.dnr@maryland.gov
- Cumberland Service Center 13300 Winchester Rd. SW Cumberland, MD 21502 301-777-2134 / 301-777-5865 (fax) Tuesday & Thursday no mail-in applications *Cumberlandrsc.dnr@maryland.gov*
- Essex Service Center 1338 Eastern Blvd. A Essex, MD 21221 667-401-0760 / 667-401-0765 (fax) Monday, Wednesday & Friday no mail-in applications Essexrsc.dnr@maryland.gov
- Frederick Service Center 1601-A Bowmans Farm Rd. Frederick, MD 21701 240-236-9950 / 240-236-9953 (fax) Frederickrsc.dnr@maryland.gov
- Salisbury Service Center 251 Tilghman Rd., Room #2 Salisbury, MD 21804 410-713-3840 / 410-713-3849 (fax) Salisburyrsc.dnr@maryland.gov
- Solomons Service Center 14175 Solomons Island Rd. S Mailing address: P O Box 1309 Solomons, MD 20688 410-535-3382 / 410-535-4737 (fax) Solomonsrsc.dnr@maryland.gov



Natural Resources Police Offices

24 Hour Assistance: 800-628-9944 or 410-260-8888

Use these phone numbers for emergencies, to report natural resources violations or ask questions on fisheries regulations.

All offices are open Monday through Friday, 8 a.m. to 4 p.m.

- Somerset, Wicomico and Worcester counties 32144 Mt. Olive Road Salisbury, MD 21804
- Caroline, Dorchester, Kent, Talbot and Queen Anne's counties 3001 Starr Road Queen Anne, MD 21657
- Anne Arundel and Prince George's counties 1070 East College Parkway Annapolis, MD 21409
- Calvert, Charles and St. Mary's counties 2160 Old Washington Road Waldorf, MD 20601
- Baltimore, Carroll, Cecil, Harford, Howard and Montgomery counties 3738 Gwynnbrook Avenue Owings Mills, MD 21117
- Frederick and Washington counties 2011 Monument Road Myersville, MD 21773
- Allegany and Garrett counties 11701 Mountain Road N.E. Flintstone, MD 21530

Law Enforcement Division of the U.S. Fish and Wildlife Service 410-573-4514

Chesapeake Bay and Coastal Safety and Environmental 24-Hour Hotline 877-224-7229 (toll free in Maryland)

Emergencies on Boats VHF-CH 16

Marine Mammal and Sea Turtle Stranding Hotline

800-628-9944

Good fishing and good habitat go hand-in-hand. Report situations that you think may threaten the environment, such as aquatic pollution, to **mde.webmaster@maryland.gov**. For emergency situations when a toxin has been released or there is a threat to human safety, please call **1-866-633-4686**. Maryland

Fisheries

Fisheries Information 410-260-8300 or 800-688-3467

Trout Stocking Information

800-688-3467, press 1 (updated weekly during stocking season), or daily during stocking season at *dnr.maryland.gov/pages/trout/stocking.aspx*

- Albert Powell State Trout Hatchery Hagerstown, 301-791-4736
- Bear Creek State Trout Hatchery Accident, 301-746-8148

Fisheries Work Centers

- Cooperative Oxford Lab Oxford, 410-226-0078
- Matapeake Work Center Stevensville, 410-643-6776
- Ocean City Work Center Ocean City, 410-213-1531

Freshwater Fisheries Regional Offices

- Caroline, Cecil, Dorchester, Kent, Queen Anne's, Somerset, Talbot, Wicomico and Worcester counties Millington, 410-928-3604
- Anne Arundel, Calvert, Charles, Prince George's and St. Mary's counties Brandywine, 301-888-2423
- Baltimore, Carroll, Harford, Howard and Montgomery counties Woodbine, 410-442-2080
- Frederick and Washington counties Thurmont, 301-898-5443 or 9724
- Allegany and Garrett counties Oakland, 301-334-8218

MARYLAND WILDLIFE CRIME STOPPERS

The Maryland Natural Resources Police has partnered with Maryland Wildlife Crime Stoppers to prevent poaching of our fish and wildlife resources. You can report poaching and wildlife crime while remaining anonymous and be eligible for a cash reward. You can call or text Maryland Wildlife Crime Stoppers at 1-443-433-4112 or email *mwc.dnr@maryland.gov.* You can also report violations from your phone using the Maryland DNR App!

TO REPORT A FISH KILL

800-285-8195 or 877-224-7229

FREEDOM BOAT CLUB®







- Oldest and largest boat club with over 30 years of experience 11+ Locations in Maryland and DC $\,$
- Unlimited Bonus Boating in 26+ locations
- Reciprocal access to 400+ locations worldwide
- 95,000 active members
- Over 5000 boats in the national fleet







FISHNET CHARTERS CAPE COD - BUZZARDS BAY Targeting all species of gamefish • Sea Bass - Stripers - Tautog

















508-951-9991 • capt.meltrue@gmail.com • www.captainmeltrue.com



Fishing Licenses and Fees

Fishing licenses, stamps and registrations are valid for 365 days from the date of purchase, unless otherwise specified.

Resident Nontidal Sport Fishing License\$20.50
Resident 7-Day Nontidal Sport Fishing License
Resident Trout Stamp
Resident Chesapeake Bay and Coastal Sport Fishing License
$\label{eq:resident} \textbf{Resident 7-Day Chesapeake Bay and Coastal Sport Fishing License} \ \ \ \ \ \ \ \ \ \ \ \ \ \ \ \ \ \ \$
Resident Senior Consolidated Sport Fishing License
Non-Resident Nontidal Sport Fishing License
Non-Resident 7-Day Nontidal Sport Fishing License
Non-Resident 3-Day Nontidal Sport Fishing License
*Or the same fee charged to visiting Maryland anglers by a non-resident's home state, whichever is higher— <i>dnr.maryland.gov/pages/service_fishing_license.aspx</i>
Non-Resident Trout Stamp\$10
Non-Resident Chesapeake Bay and Coastal Sport Fishing License $\$22.50$
Non-Resident 7-Day Chesapeake Bay and Coastal Sport Fishing License . $\$12$
 Chesapeake Bay and Coastal Sport Boat License
 Maryland Saltwater Angler Registration

- 3. Waterfront property owners and family fishing on private property.
- 4. Anglers in possession of a Virginia saltwater recreational fishing license or on a Virginia-licensed boat.

Penalties

The department may suspend an individual's fishing license or privilege if that individual is convicted of, or pays a fine for, violating certain fishing rules. A full copy of suspendable fishing violations can be found in the Code of Maryland Regulations 08.02.13.05. To view this regulation, visit *dsd.maryland.gov/regulations/Pages/default. aspx.* Individuals who are suspended for violating fishing rules in Maryland may also be suspended in other states under the Interstate Wildlife Violator Compact.

BECOME A CHARTER BOAT GUIDE

Have you ever been interested in becoming a charter boat captain or fishing guide but not sure where to begin?

If you would like to become a guide or want to find out what to expect from your hired fishing guide go to *dnr.maryland.gov/fisheries/pages/bass/guides.aspx*

Who Needs a Trout Stamp?

A trout stamp is required for anyone 16 years of age or older to catch, attempt to catch or possess trout in nontidal waters.

How Do I Know Whether I Need a Tidal or Nontidal Maryland Fishing License?

To see whether the area you are fishing requires a tidal or nontidal fishing license, please see Tidal/Nontidal Dividing Lines section on page 34.

Maryland Saltwater Angler Registration Exemptions

Anglers fishing in the Atlantic Ocean, coastal bays, Chesapeake Bay or tidal tributaries must be registered with the state unless one of the following applies:

- You are under 16 years of age.
- You are fishing with a licensed fishing guide or from a licensed commercial fishing pier.
- You are fishing on a free fishing day—the first two Saturdays in June and July 4.
- You possess a valid commercial tidal fish license.
- You possess a Potomac River Fisheries Commission recreational fishing license.
- You possess a Chesapeake Bay and Coastal Sport Fishing License.

To Obtain a License or Saltwater Angler Registration:

Go to *compass.dnr.maryland.gov/dnrcompass-portal*, visit a Licensing and Registration Service Center or visit a license agent (select tackle shop or outdoor outfitter).

Purple Heart Recipient Discount

Any Maryland veteran who has received a Purple Heart for injuries sustained defending our nation qualifies for a 50 percent discount on Maryland hunting and fishing licenses.

Complimentary Licenses

A complimentary license is available to Maryland residents who are 100 percent serviceconnected disabled veterans or former prisoners of war. The license incorporates the nontidal angler's license, trout stamp and Bay and Coastal sport fishing license. Applicants must furnish a letter of disability or a letter of certification from the Veterans Administration with their initial application.

These licenses must be obtained at a Department of Natural Resources Service Center and cannot be obtained at independent retail locations. Locate your nearest Service Center by visiting *dnr.maryland.gov/pages/service_centers.aspx*.

A complimentary license is also available to residents and nonresidents who are blind.

FISHING LICENSES, STAMPS AND SALTWATER ANGLER REGISTRATION

License Exemptions

Statewide Sport Fishing License Exemptions

You may fish for finfish without a license if:

- You are under 16 years of age.
- You are a resident of Maryland, on active duty with Armed Forces, on leave with official orders.
- You fish on a free fishing day—the first two Saturdays in June and July 4.
- You fish in an area designated by Department of Natural Resources as a license free fishing area, and you have obtained a Maryland Saltwater Angler Registration (if required in that area). A list of license free fishing areas is available on page 13 and at *dnr.maryland.gov/fisheries/pages/licensefree.aspx*.

Nontidal Sport Fishing License Exemptions

You may fish for finfish without a license in Maryland's nontidal waters if you are an owner or tenant, their spouse, child or the spouse of their child residing on the property and fishing from the property's riparian shoreline. Anglers should confirm riparian ownership before fishing, as some impoundments and waterways are surrounded by buffers. In these areas, there are no riparian shoreline owners and fishing licenses are required. Anglers with riparian shorelines must comply with all fishing rules.

Trout Stamp Exemptions

A trout stamp is not required for possession of trout taken from privately owned lakes and ponds or licensed fee fishing lakes and ponds.

Tidal Sport Fishing License Exemptions

You may fish for finfish without a license in Maryland's tidal waters if:

• You possess a valid commercial fishing license.

- You are fishing from a licensed charter boat or licensed commercial fishing pier.
- You are fishing from a boat displaying a Chesapeake Bay and Coastal Sport Fishing Boat License and you have a Maryland Saltwater Angler Registration, unless otherwise exempt.
- You are an owner or tenant, their spouse, child or the spouse of their child residing on the property and fishing from the property's shoreline.
- Anglers should confirm riparian ownership before fishing. Anglers with riparian shorelines must comply with all fishing rules.

Contact Fishing and Boating Services at customerservice.dnr@maryland.gov or 1-877-620-8DNR (8367) (Weekdays 8:30 a.m.–5 p.m.) for license exemption information concerning:

- An individual who attends, resides, or is under treatment by a state approved mental health facility
- · A nonprofit organization that works with individuals with physical or mental disabilities
- A governmental entity or nonprofit organization that works with individuals with physical or mental disabilities who are serving or have served in the armed forces
- The primary caregiver or the representative for any of the above categories







RECIPROCAL LICENSES

Virginia

- A resident of Virginia possessing a valid Virginia nontidal fishing license issued in that resident's name may fish in nontidal waters of the mainstem of the Potomac River opposite the shore of Virginia.
- A resident of Maryland possessing a valid Maryland Nontidal Sport Fishing License issued in that person's name can fish from the Virginia banks of the Potomac River opposite the shore of Maryland without a Virginia fishing license.
- Any holder of a valid Virginia saltwater fishing license may fish in Maryland tidal waters, regardless of residency, so long as they have obtained a Maryland Saltwater Angler Registration.
- Any holder of a valid Maryland Chesapeake Bay and Coastal Sport Fishing License may fish in Virginia tidal saltwater, regardless of residency, so long as they have obtained a Virginia Saltwater Angler Registration.

West Virginia

• A resident of West Virginia possessing a valid West Virginia fishing license

issued in that resident's name may fish in nontidal waters of the Potomac River (mainstem only) opposite the shore of West Virginia, either from a boat or either shore, including the North Branch of the Potomac River and the Jennings Randolph Reservoir (opposite the shore of West Virginia).

• A resident of Maryland possessing a valid Maryland Nontidal Sport Fishing License issued in that resident's name may fish the West Virginia banks of the Potomac River, including the North Branch of the Potomac River and the Jennings Randolph Reservoir, without a West Virginia fishing license.

Pennsylvania


- A resident of Pennsylvania possessing a valid Pennsylvania fishing license issued in that resident's name may fish in the portions of the Conowingo and Youghiogheny reservoirs lying within the boundaries of Maryland without a Maryland fishing license.
- A resident of Maryland possessing a valid Maryland Nontidal Sport Fishing License

issued in that resident's name may fish on the portions of the Conowingo and Youghiogheny reservoirs lying within the boundaries of Pennsylvania without a Pennsylvania fishing license.

- Reciprocal fishing privileges extend from waters' edge to waters' edge. It does not include tributaries or fishing from shore.
- The Conowingo Reservoir extends from the Conowingo Dam in Maryland to Holtwood Dam in Pennsylvania. The Youghiogheny Reservoir extends from the red posts on the Youghiogheny River in Maryland downstream to Youghiogheny Dam in Pennsylvania.

Potomac River

- A Potomac River Fisheries Commission recreational fishing license holder may fish any portion of the tidal waters of Maryland.
- A valid Maryland Chesapeake Bay and Coastal Sport Fishing License holder may fish any portion of the Potomac River mainstem downstream of the I-95 /I-495 Woodrow Wilson Bridge.



Licenses and Fees

Crabbing licenses and registrations are valid for 365 days from the date of purchase/registration.

Maryland Resident\$5			
Non-Resident \$10			
Maryland Resident who possesses a Chesapeake Bay and Coastal Sport Fishing License or a Resident Senior Con-			
solidated Sport Fishing License			
Recreational Crabbing Boat License*\$15			
Waterfront Property Crab Pot RegistrationFree			

Who Needs A Maryland Recreational Crabbing License?

Anyone who uses the following gear:

- · Eel pots for bait
- Seines
- Trotline

Anyone age 16 and older who uses the following gear:

- · Collapsible crab traps
- Net rings

Additionally, anyone who uses legal gear to catch more than the following quantity of crabs:

- More than 24 with a limit of one bushel of male hard crabs
- More than 12 with a limit of 24 soft crabs or male peelers

Crabbing License Exemptions

You do not need a license if you are using the following gear:

- Handlines
- Dip nets
- Collapsible crab traps (if under the age of 16)
- Net rings (if under the age of 16)

If you are crabbing without a license using license-exempt gear, you are still limited to the unlicensed crabber limits of no more than 24 male hard crabs and no more than 12 soft crabs or male peeler crabs.

You also do not need a license if you are:

- Assisting another individual who has a recreational crabbing license
- Crabbing from a boat that is displaying a recreational crabbing boat decal

*Recreational Crabbing Boat License

A person that purchases a recreational crabbing boat license receives a decal that must be attached to their boat. When the decal is attached to the boat the individuals on the boat do not need to be licensed to catch crabs. The decal allows the use of gear (trotlines and collapsible traps or net rings) that would otherwise require a separate recreational crabbing license. The decal is equivalent to one recreational crabbing license. See the licensed boat limits on page 40.

The person who purchases the boat license is issued an individual crabbing license that can be used when the individual is not on their boat.

Waterfront Property Crab Pot Registration Registration - Annual

An owner, lessee, or tenant of a private shoreline property may use a maximum of two crab pots, regardless of the number of owners or lessees of the property, and must annually register with the department. The registration is free and it does NOT count as a recreational crabbing license.

A license is not needed to use properly registered crab pots; however, you are limited to the unlicensed crabber limits. See pages 40 and 42 for details.

Private property crab pots set in the Atlantic Ocean, coastal bays and their tributaries do NOT need to be registered, but must be marked with the owner's name and address.

A recreational crabbing license is not required to catch crabs in the Atlantic Ocean, coastal bays, and their tributaries.

LICENSE FREE FISHING AREAS

Maryland features many areas where recreational anglers can fish year-round without a fishing license. When fishing in these areas you are exempt from all license and stamp fees and requirements. You are required to observe all other fishing rules. A free MD/PRFC angler registration is also required for anglers fishing without a license in designated license free fishing areas located in tidal water, you may register online through the Maryland licensing system.

through the maryland heeroning eyeten.					
• Annapolis—MD Route 450 old bridge at the Severn River.					
• Cox's Point on Back River and Deep Creek. Directions: Eastern Blvd.					
(Rt. 150) to Riverside Drive south.					
Canton Recreational Pier at Boston Street					
Middle Branch Park from fishing pier south of the Hanover-Pottee					
Street Bridges, to Hanover Street Bridge over Middle Branch.					
Directions: Route 2 to Middle Branch Park					
Canton Waterfront Park					
Denton—Pier associated with G. Daniel Crouse Memorial Park on the					
east side of Choptank River north of MD Route 404 Bridge.					
Federalsburg Municipal Park					
Greensboro Waterfront Park — Upstream of the Sunset Avenue					
bridge within park boundaries on the Choptank River.					
Charlestown—Town-owned stone wharf on the Northeast River near					
the corner of Conestoga and Water Streets and the historic site of					
Charlestown Wharf.					
 North East—North East Community Park at mouth of North East Creek. 					
 Perryville Ice House Park—Within the park boundaries of Ice House 					
Park downstream of the Route 40 bridge on the Susquehanna River.					
 Friendship Landing—County-owned pier and property adjacent to 					
the pier off Friendship Landing Road southeast of Ironsides Riverside					
Road (Rt. 425) on Nanjemoy Creek.					

See page 40 and 42 for crab catch limits.

	LICENSE FREE FISHING AREAS
DORCHESTER County	 Cambridge—Long Wharf from south end of city-owned bulkhead associated with the Municipal Yacht Basin within Cambridge Creek to the end of east breakwater at mouth of the Municipal Yacht Basin.
FREDERICK COUNTY	 Gambrill State Park—Banks of the one acre pond located within Gambrill State Park boundaries, near the Park's campground. (Angler registration not required at this location.)
HARFORD County	 Havre de Grace—Tydings Memorial Park within designated area, and pier at the end of Congress Street.
KENT County	• Chestertown—MD Route 213 Bridge over Chester River.
SOMERSET COUNTY	 Crisfield City Dock—City dock/depot area at the end of West Main Street. Janes Island State Park—Bulkhead area on Daugherty Creek within the boundaries of Janes Island State Park.
WICOMICO County	 Sharptown—Pier and town dock off Ferry Street on the Nanticoke River. Salisbury—Designated city-owned bulkhead on the Wicomico River between Mill Street and Division Street. Tyaskin Park—County-owned park on Wetipquin Creek west of Rt. 349 at Tyaskin.
WORCESTER COUNTY	 Pocomoke City—City docks from Laurel Street boat ramp to US Route 13 overpass and Winter Quarter dock on Pocomoke River. Snow Hill—All city-owned riverfront property which includes Byrd Park, Sturgis Park, and city bulkheading adjacent to the municipal parking lot near the Route 12 bridge over the Pocomoke River. Ocean City—Northside Park—Town-owned pier and park at 125th Street. Ocean City—Chicago Avenue—Bulkhead between 2nd and 4th Streets.



GENERAL DEFINITIONS AND ABBREVIATIONS

ARTIFICIAL FLY

A lure constructed by winding natural or synthetic material such as feathers, fur, hair, tinsel, thread, fiber, wire, plastic, cork, or rubber on or around the hook, and designed to be cast by means of a fly rod.

ARTIFICIAL LURE

The following are considered artificial lures: spinners, spoons, plugs and molded facsimiles of worms, insects and fish. For the purposes of these regulations, artificial flies and streamers are considered to be artificial lures.

BAIT

Any item that emits an odor or scent such as worms, minnows, crayfish, insects, and food items. The addition of any scent to an artificial lure or fly to make it smell like bait, makes it bait.

BLACK BASS

Refers to both largemouth and smallmouth bass.

CATCH

Catch means to take, kill, trap, gather, harvest or in any manner reduce any fish to personal possession.

CHUMMING (INCLUDES CHUNKING)

Placing fish, parts of fish, or other natural or manmade attractants upon which fish might feed, in the water, not attached to a hook, for the purpose of attracting fish to a particular area so that they might be caught.

CIRCLE HOOK

A non-offset hook with the point turned perpendicularly back to the shank. Circle hooks used in bait fisheries should be non-offset. That is, if the hook is laid on a flat surface, all parts of the hook lie flat on the surface.

CULL

After being in possession of a fish, to discard or exchange that fish to possess another fish of the same species.

DAILY CREEL

Daily creel is the number of fish that an angler can keep after a single day of fishing.

EEZ

The U.S. Exclusive Economic Zone is where the U.S. federal government has jurisdiction over natural resources. It begins at 3 nautical miles and extends to 200 nautical miles from the Maryland coast.

IN AGGREGATE

A catch of related fish species counted together.

LIVE-LINING

Using a live finfish on a hook for the purpose of catching other fish with hook and line, rod and reel, or handlines.

POSSESSION

Any condition where a fish is controlled with the angler's intent of ownership. Possession limit is the maximum number of fish that an angler may have in their possession after two or more days of fishing.

STINGER HOOK

A hook which trails another hook or hook unit, either by direct physical attachment to the lead hook or hook unit, or by a connective device such as a line, swivel or chain, and is part of the same bait or lure.

TROLLING

The method of angling during which fish are attracted to a lure or bait being trailed from a boat which is moving forward or backward by mechanical, manual or wind power.

LEGALLY HUNTED

Northern Snakehead

Chesapeake Blue Catfish

FISH INCLUDE

• Blue Catfish

Channel Catfish

Flathead Catfish

Common Carp

BASIC CATCH AND RELEASE FISH HANDLING TIPS

HANDLING

- Don't hold the fish out of the water for more than 30 seconds.
- Wet hands and hold fish by lip with one hand and support its body with the other hand.
- · Hold fish over water in case it is dropped.
- For videos about safe handling, care and proper catch-and-release techniques visit dnr.maryland.gov/fisheries/pages/bass/videos.aspx

DE-HOOKING

- When removing the hook, use a soft rubber or small-mesh nylon landing net to hold fish, or firmly hold the fish with a wet rag or glove.
- Use a non-offset circle hook when live-lining or chumming to reduce the potential for deep-hooking the fish.

- · Use barbless hooks with artificial bait. Barbs can be pinched down with pliers or filed off.
- Always have pliers, a dehooker or hemostats handy for deeply hooked fish.
- If the hook cannot be removed from a deep or gut hooked fish without causing bleeding to the fish, then leave the hook in and cut the line as close to the mouth as possible.

RESUSCITATION

- Try reviving a fish that is not lively by opening its mouth and pulling it forward to force water over the gills.
- Additional information is available at *dnr.maryland.gov/* fisheries/pages/catch-andrelease.aspx

See page 44 for shark release recommendations.

BOWFISHING

BOWFISHING AT NIGHT? Please remember...

- Do not shine lights into homes at night.
- Ask permission to shoot when within 100 yards of another person or vessel.
- Obey noise ordinances.
- - · Longnose Gar
 - Sunfish

• Goldfish

Gizzard Shad

WITHOUT PERMISSION **IT'S ILLEGAL TO SHOOT** WITHIN 100 YARDS OF

- a human being
- an international diving flag
- an occupied duck blind
- another vessel
- a private or public swimming area

MAKE SURE YOUR GEAR HAS A RETRIEVAL LINE (except a gig propelled by hand)

LEGAL EQUIPMENT

Compound Bow

Recurve Bow

Crossbow

DON'T SHOOT

- Largemouth Bass
- Smallmouth Bass ٠
- Striped Bass
- Trout
- Walleye ٠
- ٠ Northern Pike
- ٠ Muskellunge
- **Snapping Turtles** ٠
- Sturgeon
- Hickory or American Shad ۲ **River Herring**
- Sharks







BUILD YOUR OWN GAME OR MEAT COOLER

- Save \$1,000s by building your own walk-in cooler
- Cool a well insulated room down to 34 degrees with a CoolBot and window air conditioner
- Perfect for meat curing and aging
- Over 100,000 units sold in 70 different countries

Go to eregulations.com/coolbot to save \$20 on your order!

RECREATIONAL GEAR-NONTIDAL

These are the **ONLY** types of gear you may use in nontidal waters

GEAR	RULES AND EXCEPTIONS			
BAIT TRAPS	 Must be marked with the individual's name and address or DNRid number Must be checked daily Unless attached to a boat that is not docked, must be set within 100 feet of the shore and either be attached to the property/private pier/dock or marked by a buoy or pole with a sign If set on public property, must be set within 100 feet of the owner If set on private property, must have permission of the landowner May not be used in any trout management area Only one may be used by each individual 			
HOOK AND LINE, Rod and reel And handlines	 Individual must be actively in control of the gear Snagging is not legal May use up to 3 active lines at a time May not use more than 2 hook units per line When ice fishing, 5 tip ups or rods may be used 			
NETS (general rules that apply to seines, dip nets and landing nets)	 May not bait nets Except for landing nets, nets may not be used in any Trout Management Area A non-resident may only use landing nets 			
SEINES	 Must have mesh no greater than ¼ inch Must not exceed 6 feet in width and 4 feet in height Must only be used to catch minnows and bait fish May not be used within 50 feet of a dam or the mouth of any river or tributary Must be emptied on shore 			
DIP NETS	 May only be used in areas of the Potomac River, Monocacy River and Conococheague Creek that lie within Allegany, Carroll, Frederick and Washington counties May only be used to catch carp, catfish, Northern snakehead, or suckers May not be used in any other area or to catch any other species 			
LANDING NETS	May only be used to land a fish caught by other means			
BOW, GIG, SPEAR AND SPEAR GUN	 Must have a retrieval line attached May not use projectile gear in any trout management area, or state-controlled community ponds or lakes May not be used within 100 yards of any human being, private or public swimming area, international diving flag, occupied duck blind, or vessel other than the vessel occupied by the individual using the projectile gear The distance restrictions will not apply if the individual receives permission from the affected parties prior to using the projectile gear May not be used to fish for any trout species, walleye, striped bass, striped bass hybrids, northern pike, muskellunge, or muskellunge hybrids including tiger musky, largemouth and smallmouth bass, snapping turtles and any threatened or endangered species May not be used in any Fishery Management Area 			
HAND AND NOODLING	No special rules			

Nontidal Sport Fishing

It is illegal

- 1. To cut a hole through the ice measuring more than 10 inches in any direction for the purpose of ice fishing.
- 2. To take bait fish from Put-and-Take Fishing Areas or Special Trout Fisheries Management Areas.
- 3. In Deer and Swan creeks in Harford County:
 - For a person to catch or attempt to catch fish other than by hook and line, with line held in hand, attached to a pole or rod held in hand, or attended in a manner that the fish voluntarily takes bait or lure in its mouth.
 - For a person to possess or use minnows for bait while fishing.
 - For anyone to use a dip net baited by attaching an attractant to the net material or frame.
- 4. To remove the head and tail of trout or any fish that has a size limit while at the fishing location.
- 5. For a person to catch snapping turtles from nontidal waters of the state by hook and line, trotline, bow and arrow, net, seine, trap, fish pot, or other fishing rig, spear, gig or iron or any device capable of piercing any part of the turtle.
- 6. To operate any vehicle on any lands owned or controlled by the Maryland Department of Natural Resources without written permission from the department except on those roads, lanes or areas which are open to automobile traffic or which are specifically marked by the department.
- 7. To camp on lands owned and controlled by the department except on designated sites or with written permission.
- 8. To swim in any State-controlled lake except in designated areas.
- 9. In the Battie Mixon Fishing Hole:
 - To fish between one hour after sunset and one hour before sunrise.
 - To use boats propelled by gasoline or diesel power.
- 10. To fish any streams or nontidal waters that contain trout between the hours of 10 p.m. and 5:30 a.m. (This does not apply to nontidal impoundments of five acres or more.)
- **11.** To cull trout.
- 12. Regarding crayfish in the Susquehanna River, Middle Potomac River, Monocacy River and Upper Potomac River basins, it is illegal to:
 - Catch or process any species of crayfish unless the head is immediately removed behind the eyes upon capture.
 - Use any species of crayfish as bait unless the head is removed behind the eyes.
 - Catch and possess a female crayfish with eggs attached to the underside of the abdomen.
- **13.** To introduce/stock any aquatic species into any Maryland waterbody, except baitfish on a hook for the purpose of fishing, without first obtaining a pond stocking permit through the department.
- 14. To have in possession while fishing more than 1 quart of cut bait.

RULES ARE SUBJECT TO CHANGE

Please check the Maryland Department of Natural Resources Fishing and Boating Services regulations page for possible changes at *dnr.maryland.gov/fisheries/pages/regulations/changes.aspx*

RECREATIONAL GEAR-TIDAL

These are the **ONLY** types of gear you may use in tidal waters

These are the	ONLY types of gear you may use in tidal waters			
GEAR	RULES AND EXCEPTIONS			
BAIT TRAPS	 Must be marked with the individual's name and address or DNRid number Must be checked daily Unless attached to a boat that is not docked, must be set within 100 feet of the shore and either be attached to the property/private pier/dock or marked by a buoy or pole with a sign If set on public property, must be set within 100 feet of the owner If set on private property, must have permission of the landowner Only one may be used by each individual 			
HOOK AND LINE, ROD AND REEL AND HANDLINES	 Individual must be actively in control of the gear Snagging is not legal May not use more than two hook units per line When chumming or live-lining, anglers in the Chesapeake Bay or its tidal tributaries must use a non-offset circle hook. May 1-December 31: Anglers in the Chesapeake Bay or its tidal tributaries must use non-offset circle hooks or J hooks when using fish, crabs or worms as bait or when using processed baits When fishing for striped bass in any tidal waters and using fish, crabs, or worms as bait, or processed bait, anglers use a non-offset circle hook. 			
JUGS	 May only be used in tidal tributaries of the Chesapeake Bay May only be used from July 1–February 29 Must be attended between sunset and sunrise May use up to 10 jugs with no more than 2 hooks per line and no more than one line per jug Must be marked with the individual's DNRid number May not be used to take largemouth bass, smallmouth bass, striped bass, all shark species, snapping turtles and any threatened or endangered species 			
NETS (general rules for allowable nets, including dip nets)	May not bait nets Nets are prohibited in certain county waters at certain times of year. Call 410-260-8300 or 800-688-3467 for more information.			
CAST NETS	Radius may not exceed 10 feet			
SEINES	 Must have mesh no greater than ¼ inch Must not exceed 50 feet in width and 5 feet in height Must only be used to catch minnows and bait fish May not be used within 50 feet of a dam or the mouth of any river or tributary May not be emptied from a boat or on the shore or in water less than 12 inches deep 			
LANDING NETS	May only be used to land fish caught by other means			
 Must have a retrieval line attached, except for gigs A gig must be propelled by hand May not be used within 100 yards of any human being, p or public swimming area, international diving flag, occup duck blind, or vessel other than the vessel occupied by th individual using the projectile gear The distance restrictions will not apply if the individual receives permission from the affected parties prior to usi the projectile gear May not be used to fish for any trout species, walleye, str bass, striped bass hybrids, northern pike, muskellunge, o muskellunge hybrids including tiger musky, largemouth a smallmouth bass, snapping turtles, all shark species, lob and any threatened or endangered species 				
HAND AND Noodling	No special rules			

Tidal Sport Fishing

Chesapeake Bay and tributaries and Atlantic Ocean, coastal bays and tributaries

It is Legal

- 1. To keep any size white perch if caught by hook and line.
- 2. To use an umbrella rig that has no more than two hooks or two sets of hooks.
- **3.** To catch and release alewife herring, American shad, blueback herring, hickory shad, and sharks.

It is Illegal

- To have in one's possession aboard any boat on the tidal waters of Maryland any striped bass cut up or filleted at any time. Striped bass must be landed whole.
- 2. To have in one's possession aboard any boat on the tidal waters of Maryland more than 15 pounds of any fish for which a size or weight limit is prescribed by law or regulation in a condition that the size or weight of the fish cannot be determined.
- **3.** To use Sabiki rigs or mackerel trees in Maryland. (Multiple hook rigs including Sabiki rigs and mackerel trees are allowed in the Exclusive Economic Zone of the Atlantic Ocean.)
- **4.** To operate a boat within the area 400 yards below or 400 yards above the Conowingo Dam.

Towns such as Ocean City may have special fishing ordinances. Be sure to check local jurisdictions' websites for restrictions.

INFORMACIÓN IMPORTANTE EN ESPAÑOL

dnr.maryland.gov/fisheries/espanol

STATEWIDE RESTRICTIONS

IT IS ILLEGAL

- To buy, sell, or offer to buy any fish or crab harvested under a recreational license.
- To use waders or boots soled with felt or any natural or synthetic porous material capable of absorbing liquid.
- To disturb, take, destroy or possess the nest or eggs of a terrapin or snapping turtle.
- To use largemouth bass, smallmouth bass, striped bass (or hybrids), muskellunge, tiger muskellunge, walleye, northern pike, pickerel, brown trout, or brook trout as bait

RULES ARE SUBJECT TO CHANGE

Please check the Maryland Department of Natural Resources Fishing and Boating Services regulations page for possible changes and for opportunities to provide comments at *dnr.maryland.gov/fisheries/ pages/regulations/changes.aspx*





The following tables summarize rules governing the harvest and possession of fish species that anglers commonly catch in Maryland. This summary does not include all regulated species. Full information and updates are available at *dsd.state.md.us/comar/comarhome.html*

NONTIDAL				
SPECIES	MINIMUM SIZE LIMITS	SEASON	CREEL LIMIT	REMARKS
SFECIES	WINIMOW SIZE LIWITS	SEASON	Daily—25	пемалко
AMERICAN EEL	9 inches	Open Year Round	Possession—25	
BAITFISH	News	On an Many David	Daily—35 in aggregate	
(Including Madtoms)	None	Open Year Round	Possession—35 in aggregate	
BASS (Largemouth and Smallmouth)	12 inches or as provided for by	CLOSED	Daily—5 in aggregate	Catch and Release is permitted at all times.
Smallmouth)	special regulations.	March 1–June 15	Possession—10 in aggregate	Cannot be used as bait.
CARP	None	Open Year Round	Daily—15	
			Possession—30 Dailv—5	
CHAIN PICKEREL	14 inches	Open Year Round	Possession—10	Cannot be used as bait.
			Daily—5	
CHANNEL CATFISH	None	Open Year Round	Possession—10	
CRAPPIE	None	Open Year Round	Daily—15	
		•	Possession—30	
HERRING (Alewife and Blueback)		CLOSED	Della d	Catch and Release is permitted at all times.
MUSKELLUNGE AND TIGER MUSKIE	36 inches	Open Year Round	Daily—1 Possession—2	Cannot be used as bait.
			Daily-2	
NORTHERN PIKE	30 inches	Open Year Round	Possession—4	Cannot be used as bait.
		0 X D I	Daily—5	
SAUGEYE	None	Open Year Round	Possession—10	
SHAD (American/White and Hickory)		CLOSED		Catch and Release is permitted at all times.
			2 striped bass/hybrid striped	
STRIPED BASS and HYBRID STRIPED BASS	18 inches	Open Year Round	bass per day, only one of which may be over 30 inches.	It is illegal to keep striped bass and hybrid striped bass caught in nontidal streams
(lakes and ponds)			Possession—4, only one of	and rivers. Cannot be used as bait.
			which may be over 30 inches	
SUCKERS	None	Open Year Round	Daily—30	
SUNFISH, including Bluegills and			Possession—60	
Rock Bass (commonly known as	None	Open Year Round	Daily—15 in aggregate Possession—30 in aggregate	
Red Eye or Goggle-Eye)			russessiun—su in aygregate	Different rules apply for Put-and-Take Areas
TROUT—statewide	None	Open Year Round	Daily—2 in aggregate	and Special Trout Management Areas. See
(all species of trout)	None		Possession—4 in aggregate	pages 22–26. Brown and Brook Trout can be used as bait.
	 15 inches year round, except in 			DE USEU AS DAIL.
	Potomac River and Deep Creek Lake	Open year round—		
	 Potomac River minimum size is 15 inches year round, with a 20 inch maximum 	Except on Deep		
	size from January 1–April 15 in the	Creek Lake and		
WALLEYE	mainstem approximately 0.5 miles	the Youghiogheny River downstream	Daily—5	Cannot be used as bait.
	upriver from Chain Bridge to the spillway in Cumberland	of Route 42 bridge	Possession—10	
	• Deep Creek Lake has a minimum size of	where it is closed from March 1		
	15 inches year round, with a protected slot between 18 inches and 21 inches.	through April 15.		
	All fish in the slot must be released.			
WHITE PERCH	None	Open Year Round	None	
YELLOW PERCH	Nontidal rivers and streams 9 inches	Open Year Round	Daily—10	The possession of yellow perch eggs require prior authorization from the department.
ATLANTIC STURGEON,	Nontidal lakes and ponds None		Possession—20	
SHORTNOSE STURGEON, AND BIVALVES/SHELLFISH	CLOSED			
Special Closures:				

Special Closures:

1. Magothy River from the base of Lake Waterford Dam downstream for 3,300 feet is closed to all fishing during February, March and April.

2. Severn River and Severn Run from the Route 3 Bridge downstream for 2,400 feet during February, March and April.

Contact Information for Restricted Areas: **Baltimore City Reservoirs**—for Prettyboy and Liberty (boat permits required) information, rules, and regulations, call 410-795-6150. For Loch Raven call 410-887-7692. **Washington Suburban Sanitary Commission Lakes**—Triadelphia and Rocky Gorge fishing by permit only. For permits, rules and regulations call the information center at Brighton Dam 301-774-9124.

YOUGHIOGHENY RIVER LAKE (RESERVOIR)				
SPECIES	MINIMUM SIZE LIMITS	SEASON	CREEL LIMIT	REMARKS
AMERICAN EEL	9 inches	Open Year Round	Daily—25	
AMERICAN SHAD	None	Open Year Round	Daily—3	
BAITFISH, FISH BAIT	None	Open Year Round	Daily—50 in aggregate	
BASS –	15 inches	Jan. 1–April 16 and Nov. 1–Dec. 31	Daily—4 in aggregate	No Harvest (Catch and Release) all
Largemouth, Smallmouth and Spotted	12 inches	June 17–Oct. 31	Daily—6 in aggregate	other dates; No tournaments during closure. Cannot be used as bait.
CRAYFISH	None	Open Year Round	Daily—50	Head must be immediately removed behind the eyes upon capture unless used as bait in the water from which taken.
GIZZARD SHAD	None	Open Year Round	Daily—50	
MUD BUGS (dragonfly nymphs)	None	Open Year Round	None	
MUSKELLUNGE AND TIGER MUSKIE	40 inches	Open Year Round	Daily—1 in aggregate	Cannot be used as bait.
NORTHERN PIKE	24 inches	Open Year Round	Daily—2	Cannot be used as bait.
PICKEREL	18 inches	Open Year Round	Daily—4	Cannot be used as bait.
RIVER HERRING	None	Open Year Round	Daily—50 in aggregate	
SAUGER	12 inches	Jan. 1–March 14 and May 4–Dec. 31	Daily—6	
STRIPED BASS AND Hybrid Striped Bass	20 inches	Open Year Round	Daily—2 in aggregate	Cannot be used as bait.
SUNFISH, YELLOW PERCH, WHITE PERCH, CRAPPIES, CATFISH, ROCK BASS, SUCKERS, CARP AND WHITE BASS	None	Open Year Round	Daily—50 in aggregate	
TROUT AND SALMON (all species)		8 a.m. April 13–Sept. 2	Daily—5 in aggregate	No Harvest (Catch and Release) all other
	7 inches	Jan. 1–Feb. 29 and Sept. 3–Dec. 31	Daily—3 in aggregate	dates. Brown and Brook Trout cannot be used as bait.
WALLEYE AND HYBRIDS	15 inches	Jan. 1–March 14 and May 4–Dec. 31	Daily—6 in aggregate	Cannot be used as bait.
PADDLEFISH, MUSSELS, CLAMS, AND THREATENED AND ENDANGERED SPECIES	CLOSED			

<

FROM SHIP TO SHORE AND EVERYWHERE IN BETWEEN.

THE NEW HAVALON[®] TALON™ QUIK-CHANGE II™ Multi-Blade Cutlery System brings together Nearly 40 years of expertise in the surgical Field and decades of quality time spent out IN OPEN WATERS.

THIS INNOVATIVE PLATFORM FEATURES A VARIETY OF RELIABLE ADD-ON BLADES DESIGNED TO MAKE CLEAN WORK OF THE DIRTY WORK ALL THE WAY FROM SHIP TO SHORE.



HAVALON

dnr.maryland.gov

10 DIFFERENT STYLES OF BLADES AV

		СНЕ	SAPEAKE BAY AND ITS	TIDAL TRIBUTARIES	
	SPECIES	MINIMUM SIZE LIMITS	SEASON	CREEL LIMIT	REMARKS
	AMERICAN EEL	9 inches	Jan.1–Aug.31, except open year round for spears and baited traps or pots	Daily—25	
	BASS (Largemouth and Smallmouth)	15 inches March 1–June 15 12 inches June 16 through last day in February	Open Year Round	Daily—5 in aggregate	Cannot be used as bait.
	BLACK DRUM	16 inches	Open Year Round	Daily—1 Boat Limit—6	
	BLACK SEA BASS	Please refer to the currer	nt public notices for this species, (dnr.m		s.aspx)
į.	BLUEFISH	8 inches	Open Year Round	Shore or Private Boat: Daily—3 For-Hire Boat: Daily—5	
Ľ.	CATFISH	None	Open Year Round	None	
	CHAIN PICKEREL (Pike)	14 inches	CLOSED March 15–April 30	Daily—10	Cannot be used as bait.
	COBIA	40 inches	June 15–September 15	1 cobia per person per day; or up to 2 cobia per vessel per day if there are 2 or more individuals on the vessel	
)	CROAKER (Hardhead)	9 inches	Open Year Round	Daily—25	
	LONGNOSE GAR	None	Open Year Round	April 15–June 30: Daily—1 July 1–April 14: Daily—5	
	NORTHERN SNAKEHEAD	None	Open Year Round	None	Illegal to possess live snakehead fish.
	RED DRUM (Channel Bass or Puppy Drum)	18–27 inches	Open Year Round	Daily—1	
	SHARKS		pecies Section, page 44		
Ę.	SHEEPSHEAD	None	Open Year Round	Daily—4	
-	SHRIMP (brown, white)	None	Open Year Round	None	Must use authorized gear.
Ċ.	SNAPPER SPECIES (includes many species, please see list)	None	Open Year Round	Daily—20	Snapper species—https://dsd.maryland.gov/ regulations/Pages/08.02.05.29.aspx
	SPANISH MACKEREL	14 inches	Open Year Round	Daily—15	Must be landed with head and fins intact.
	SPOT	None	Open Year Round	Daily—50	
L.	SPOTTED SEATROUT	14 inches	Open Year Round	Daily—4	Cannot be used as bait.
	STRIPED BASS	See Chesapeake Bay St	riped Bass Section, page 38		
ζ	SUMMER FLOUNDER (Fluke)	Please refer to the curren <i>notices.aspx</i>)	nt public notices for this species, (<i>dnr.m</i>	aryland.gov/fisheries/Pages/pub_	To maximize summer flounder survivability, use a 3/0 or larger hook and be prepared to release undersized fish (pliers, wet rag, and a ruler).
	TAUTOG	16 inches	CLOSED May 16–June 30	January 1–May 15: Daily—4 July 1–October 31: Daily—2 November 1–December 31: Daily—4	
	WALLEYE	15 inches	Open Year Round	Daily—5	Cannot be used as bait.
	WEAKFISH	13 inches	Open Year Round	Daily—1	
	WHITE PERCH	None if caught with hook and line; 8 inch minimum if caught with other gear	Open Year Round	None	
	YELLOW PERCH	9 inches	Open Year Round	Daily—10	
	ALEWIFE HERRING, AMERICAN SHAD, ATLANTIC STURGEON, BLUEBACK HERRING, HICKORY SHAD AND SHORTNOSE STURGEON	CLOSED			
	Areas Closed to Fishing—Fe	h March and Anrily			

Areas Closed to Fishing—Feb, March and April:

1. Magothy River from Lake Waterford dam downstream for 3,300 feet.


2. Severn River and Severn Run from the Route 3 Bridge downstream for 2,400 feet.

HOW TO MEASURE A FISH

Size limits are generally based on the total length of a fish. The total length of a fish is the maximum length with the mouth closed and the tail pinched together measured from the snout to the tip of the tail. The best way to obtain this straight line measurement is to push the fish's snout against a vertical surface with the mouth closed and with the fish lying along a tape measure and then pinch the tail fin closed to determine the total length.

Fork length refers to the length from the snout of a fish to the end of the middle caudal fin rays. This is the measurement for determining the legal size of a shark.

The girth of a fish is best measured with a fabric ruler. Measuring the girth is helpful in trying to determine if you have a possible record fish, which is determined by total weight. By using the total length and girth of a fish in inches you can get a rough estimate of the weight in pounds with this formula: ((Girth in inches x Girth in inches) x Length in inches) / 800 = Approximate weight in pounds



ATLANTIC OCEAN, COASTAL BAYS AND TRIBUTARIES				
SPECIES	MINIMUM SIZE LIMITS	SEASON	CREEL LIMIT	REMARKS
AMERICAN EEL	9 inches	January 1–August 31, except open year round for spears and baited traps or pots	Daily—25	
BLACK DRUM	16 inches	Open Year Round	Daily—1 Boat limit—6	
BLACK SEA BASS	Please refer to the curr	ent public notices for this specie	s, (dnr.maryland.gov/fisheries/Pages/pub_	notices.aspx)
BLUEFISH	8 inches	Open Year Round	Shore or Private Boat: Daily—3 For-Hire Boat: Daily—5	
COBIA	40 inches	June 15–September 15	1 cobia per person per day; or up to 2 cobia per vessel per day if there are 2 or more individuals on the vessel	
CROAKER (Hardhead)	9 inches	Open Year Round	Daily—25	
DOLPHINFISH (Mahi-Mahi)*	None	Open Year Round	Daily—10 Boat limit—54	Only applies to federal waters.
GROUPER SPECIES	None	Open Year Round	Daily—1	Grouper species—www.dsd.state.md.us/comat/ getfile.aspx?file=08.02.05.29.htm
LOBSTER	3%-5¼ inches carapace length	CLOSED Feb. 1–March 31	100/person/24 hour period or 500 for a 5-day or longer trip when using gear other than lobster traps	Must be landed whole. Spearing is prohibited. No egg-bearing females.
RED DRUM (Channel Bass or Puppy Drum)	18-27 inches	Open Year Round	Daily—1	
SCUP (Porgy)	Please refer to the curr	ent public notices for this specie	s, (dnr.maryland.gov/fisheries/Pages/pub_	notices.aspx)
SHARKS	See Highly Migratory	Species Section, page 44		
SHEEPSHEAD	None	Open Year Round	Daily—4	
SHRIMP (brown, white)	None	Open Year Round	None	Must use authorized gear.
SNAPPER SPECIES (includes many species, please see list)	None	Open Year Round	Daily—20	Snapper species—https://dsd.maryland.gov/ regulations/Pages/08.02.05.29.aspx
SPANISH MACKEREL*	14 inches	Open Year Round	Daily—15	
SPOT	None	Open Year Round	Daily—50	
SPOTTED SEATROUT	14 inches	Open Year Round	Daily—4	
STRIPED BASS	See Atlantic Striped B	ass Section—Page 39		Cannot be used as bait.
SUMMER FLOUNDER (Fluke)	Please refer to the current public notices for this species, (<i>dnr.maryland.gov/fisheries/Pages/ pub_notices.aspx</i>)		To maximize summer flounder survivability, use a 3/0 or larger hook and be prepared to release undersized fish (pliers, wet rag, and a ruler).	
			January 1–May 15: Daily—4	
TAUTOG	16 inches	CLOSED May 16–June 30	July 1–October 31: Daily—2	
			November 1–December 31: Daily—4	
TILEFISH (Blueline, Golden, Sand)	Must follow federal limits and season, permit and reporting requirements- https://www.ecfr.gov/current/title-50/chapter-VI/part-648/subpart-N/ section-648.296			
WAH00*	None	Open Year Round	Daily—2	Only applies to federal waters.
WEAKFISH	13 inches	Open Year Round	Daily—1	
ALEWIFE HERRING, AMERICAN Shad, Atlantic Sturgeon, Blueback Herring, Hickory Shad and Shortnose Sturgeon	CLOSED			

* Atlantic Coastal Migratory Pelagic and Charter/Headboat Permits for Spanish and king mackerel as well as the Atlantic Charter/Headboat Dolphin/Wahoo For Hire Fishing Permit are available through the National Marine Fisheries Service, Southeast Regional Office, Permits Office.

BETTER DATA, BETTER FISHING

When you share information about your saltwater fishing trip with a Maryland Department of Natural Resources field interviewer, you're playing a key role in supporting healthy and productive fisheries. Stationed at publicly accessible fishing sites, these specially trained DNR staff collect information used by NOAA Fisheries to estimate total recreational catch. As part of the survey, field interviewers measure and weigh harvested fish and ask about releases. A typical interview takes only about 5 minutes. Field interviewers play no role in enforcement, and have nothing to do with catch limits, rules, or regulations. Participating in the survey is one of the most important things anglers can do to help ensure sustainable fisheries today—and for generations to come.

LEARN MORE. GO FISH.

https://dnr.maryland.gov/fisheries/pages/apais/apais.aspx E-mail: apais.dnr@maryland.gov



Photo courtesy of Jo Knigh



dnr.maryland.gov

ATLANTIC OCEAN AND COASTAL BAYS

PUT-AND-TAKE TROUT FISHING AREAS

The following restrictions apply to the areas listed:

- a) Creel limit (brook) 0 Daily/0 Possession all brook trout must be immediately released.
- b) Creel Limit (all other species of trout) combined 5 Daily/10 Possession.
- c) Minimum Size—no minimum size.
- d) Season—areas are closed to all fishing from 10 p.m. of the first date, to 6:30 a.m. of the second date, except as provided

Areas Subject to Provisions of this Section:

Allegany County

Battie Mixon Ponds0
Cotton Cove Pond in Glendening Recreational Complex at Frostburg
Dans Mountain Pond0
Evitts Creek—mainstem upstream of Inter- state Route 68 1
Evitts Creek Ponds 0
Fifteen Mile Creek Watershed 1
Flintstone Creek Watershed0
Georges Creek—mainstem from the upper boundary of Town Park in Westernport upstream to Neff Run0
Jennings Run—mainstem downstream of the confluence of North Jennings Run
Lake Habeeb (Rocky Gap Lake) 0
Lions Park Pond, Frostburg (area subject to user restrictions by the City of Frostburg) 0
North Branch Potomac River mainstem— from Allegany County line downstream to the upper Potomac River Commission Wastewater Treatment Plant discharge in Westernport0
North Jennings Run Watershed 2
Orchard Pond0
Sideling Hill Creek Watershed 0
White Sulfur Pond 0
Wills Creek—mainstem upstream of the US Army Corps of Engineers Flood Control Proj- ect at The Narrows above Cumberland 1

Anne Arundel County

Severn Run-mainstem u	pstream of MD
Route 3	1

Baltimore County and Baltimore City

~
Gunpowder Falls-mainstem from the red
post located 1.6 miles downstream of Corbett
Road downstream to the hiker/biker bridge
located approximately one mile downstream
of Phoenix Road; and from Cromwell Bridge
downstream to the Interstate Rt. 95 bridge1
Gwynn Oak Park Pond0
Gwynns Falls-mainstem below MD Route
1400

for by special regulation or where more restrictive fishing hours are posted.

e) On March 30, 2024, the start time in all Closure 1 and Closure 2 areas is 6:30 a.m.

2024 Closure Schedule

Calvert County

Caroline County

Carroll County

Cecil County

Charles County

- Closure 0 No Closure.
- Closure 1 March 10–March 30, 2024
- Closure 2 March 24–March 30, 2024

Jones Falls-mainstem below Lake Roland.. 0

Tuckahoe Creek & Lake 0

Howards Pond......0 Principio Creek—mainstem upstream of MD Route 7......1

Hughesville Pond0 Myrtle Grove Wildlife Management area all ponds......0 Wheatley Lake0





Your purchase of fishing equipment and motorboat fuel supports boating access and Sport Fish Restoration.

Frederick County

Garrett County

Accident Pond 0
Bear Creek—mainstem from the corner of Fish Hatchery Road and Rabbit Hollow Road downstream to the confluence with the Youghiogheny River at Friendsville1
Broadford Lake 0
Deep Creek Lake 0
Herrington Creek—mainstem0
Herrington Lake 0
Jennings Randolph Lake 0
Little Youghiogheny River—mainstem from MD Route 219 downstream to the Yough- iogheny River0
Mill Run—mainstem downstream of upper- most bridge on Mill Run Road 1
Muddy Creek—mainstem0
New Germany Lake0
North Branch Potomac River mainstem— from Jennings Randolph Lake upstream approximately 6 miles to the lower bound- ary of Potomac State Forest; from the upper- most boundary of Potomac State Forest at

TROUT STOCKING LOCATIONS AND MAPS:

During the stocking season, updates are posted daily on the web at *dnr.maryland.gov/ fisheries/pages/trout/stocking.aspx*, Facebook, Twitter, and through the department's email subscription service, *dnr.maryland.gov/fisheries/pages/email.aspx*. Anglers may also call 800-688-3467 and press option #1 to get a recorded weekly update (usually updated on Fridays).

Wallman upstream approximately 8.5 miles to the bridge at Old Wilson Road; from the red post located approximately 100 yards above the upstream concrete abutments at Barnum, West Virginia, downstream to the red post located below a pool known as Blue Hole, approximately 1/3 mile upstream of Bench Mark 1110 on the Westernport United States Geological Survey Quadrangle, and from Piney Swamp Run downstream to the Allegany County line 0 Piney Reservoir 0 Savage Reservoir......0 Savage River-mainstem from Savage Reservoir upstream to Poplar Lick......2 Snowy Creek mainstem 0 Youghiogheny River-mainstem upstream of the junction of Muddy Creek and from the upstream side of the MD Route 42 bridge

Harford County

Deer Creek-mainstem from 1 mile south of
Rocks State Park upstream to the bridge at
MD Route 23 1
Bynum Pond0
Little Gunpowder Falls-mainstem from Jeri-
cho Road upstream to MD Route 1651

Howard County

Centennial Lake0
Lake Elkhorn0
Patuxent River-mainstem from base of
Rocky Gorge Reservoir Dam in Laurel
downstream to the Railroad crossing 1
South Branch Patapsco River-mainstem

Montgomery County

Great Seneca Creek-from MD Route 28
upstream to MD Route 355 1
Izaak Walton Pond 2
Lake Needwood 0

Martin Luther King, Jr. Park Pond	2
Northwest Branch Watershed-upstream of	of
MD Route 410 to Norwood Road	2
Pine Lake	2

Prince George's County


Allen's Pond	0
Cosca Lake	0
Greenbelt Lake	0
Lake Artemesia	0
Laurel Lakes	0
Melwood Pond	0
Schoolhouse Pond	0
Tucker Pond	0

Washington County

Wicomico County

Beaverdam Creek—in Salisbury from Schumaker Dam downstream to the bridge crossing at Memorial Plaza Road......0

Worcester County



SPECIAL MANAGEMENT AREAS—TROUT

Catch-and-Return Trout Fishing Areas-Limited to Artificial Fly Fishing

Areas:

- Big Hunting Creek, Frederick County all waters of Big Hunting Creek and its tributaries within Cunningham Falls State Park and Catoctin Mountain Park except Owens Creek, Little Hunting Creek, Cunningham Falls Lake and Frank Bentz Pond.
- Beaver Creek, Washington County—from the confluence with Black Rock Creek downstream approximately 1 mile to the red post located 0.1 mile above Beaver Creek Road.
- Patuxent River, Montgomery and Howard Counties—from red bank posts located on both sides of the river, approximately 400 yards below Brighton Dam downstream to Mink Hollow Road.

Restrictions:

- You may not possess trout while fishing in these areas.
- All trout must be immediately released.
- You may only fish with artificial flies and streamers constructed in a normal fashion using natural and/or synthetic materials, which may include feathers, fur, hair, tinsel, thread, fiber, plastic, cork, wire and rubber on a single hook with the components wound on or around the hook. Specifically prohibited are the use of molded replicas of insects, earthworms, fish eggs, fish or any invertebrate or vertebrate either singly or in combination with other materials, or other lures commonly described as spinners, spoons, or plugs made of metal, plastic, wood, rubber or similar substance or a combination of these.
- You may only fish with conventional fly fishing tackle, fly rods, fly reels, and fly line. Any method of angling when the fly is cast directly from the reel is prohibited. The use of spinning, spincast, and casting reels is prohibited.
- You may not possess or use any natural bait, or live bait, or any device enhanced with a scent capable of catching fish.
- You may not fish with a barbed hook in these areas.

Catch-and-Return Trout Fishing Areas-Limited to the Use of Artificial Lures

Areas:

- Patuxent River, Howard and Montgomery counties—the mainstem of the Patuxent River from the crossing of MD Route 97 upstream to the crossing of MD Route 27 and Cabin Branch from its confluence with the Patuxent River upstream to Hipsley Mill Road.
- Morgan Run, Carroll County—from bridge on London Bridges Road upstream to bridge on MD Route 97.
- Paint Branch and tributaries, Montgomery County—upstream of Fairland Road.
- Gunpowder Falls, Baltimore County mainstem from Prettyboy Reservoir Dam downstream to Bluemount Road.
- North Branch Potomac River—from an overhead cable and red bank post located approximately 345 yards below the Jennings Randolph Reservoir spillway downstream approximately one mile to a red post, located approximately 100 yards above the upstream concrete abutments at Barnum, West Virginia, and from a red post located below a pool known as Blue Hole, approximately 1/3 mile upstream of Bench Mark 1110 on the Westernport United States Geological Survey Quadrangle, downstream approximately 4 miles to the confluence of Piney Swamp Run.
- Youghiogheny River, Garrett County mainstem beginning at the red post approximately 100 yards upstream of the Deep Creek Lake tailrace and extending downstream 4 miles to the Sang Run Bridge.
- Little Hunting Creek, Frederick County mainstem from the red post located approximately 0.25 mile downstream of Route 806, upstream to include all waters of Little Hunting Creek within the boundaries of Cunningham Falls State Park.

Restrictions:

- You may not possess trout while fishing in these areas.
- All trout must be immediately released.
- You may only fish with artificial lures, including artificial flies.

PRIVATE PROPERTY RIGHTS

We urge anglers to respect property rights and seek permission before attempting to park, fish or enter private property. The privilege of fishing and right of entry to private property is at the owner's discretion. Respect for landowners and their property helps to ensure continued fishing access. Poor behavior encourages landowners to post their property to prevent access. Remember that every angler pays for the improper actions of a few. Always be courteous and respectful.

- You may not possess or use any natural bait, live bait or any device enhanced with scent capable of catching fish.
- You may not fish with a barbed hook in these areas.

Catch-and-Return Trout Fishing Area— North Branch Potomac River

Area:

• North Branch of the Potomac River from the Upper Potomac River Commission Wastewater Treatment Plant discharge at Westernport downstream to the Route 956 bridge at Pinto.

Restrictions:

- You must immediately release any trout.
- You may not fish with a barbed hook in these areas.

Catch-and-Return Trout Fishing Area— Savage River

Area:

• Savage River mainstem and tributaries upstream of the Savage River Reservoir dam, excluding the put-and-take-areas

Restrictions:

- You may not possess brook trout in this area.
- You must immediately release any brook trout.
- Creel Limit: All other trout species combined—2 Daily / 4 Possession.
- You may only fish with artificial flies and artificial lures.
- You may not possess or use natural or live bait, or any device enhanced with a scent capable of catching fish.
- You may not fish with a barbed hook in these areas.

Catch-and-Return Trout Fishing Area— Waters East of Interstate 81

Area:

• All nontidal waters east of Interstate 81.

Restrictions:

- You may not possess brook trout in this area.
- You must immediately release any brook trout.

Trophy Trout Fishing Areas—Limited to the Use of Artificial Lures and Flies

Area:

• Savage River mainstem from the downstream side of the Rt. 135 Bridge upstream for a distance of approximately 2.7 miles to the lower suspension bridge (Allegany Bridge).

SPECIAL MANAGEMENT AREAS—TROUT

Restrictions:

- Creel Limit: All trout species combined— 2 Daily / 4 Possession.
- Minimum Sizes:
 - Brook trout—12 inches
 - Brown trout—18 inches
 - All other trout species—no minimum size
- You may not possess any trout smaller than the minimum size limit.
- You may only fish with artificial lures, including artificial flies.
- Treble hooks are prohibited.
- Artificial lures are restricted to single hooks with single hook points.
- You may not possess or use any natural bait, live bait or any device enhanced with a scent capable of catching fish.

Trophy Trout Fishing Areas— Limited to Use of Artificial Flies

Area:

• Savage River mainstem from the Savage River Reservoir Dam downstream to the lower suspension bridge (Allegany Bridge).

Restrictions:

- Creel Limit: All trout species combined— 2 Daily / 4 Possession.
- Minimum Sizes:
 - Brook trout—12 inches
 - Brown trout—18 inches
 - All other trout species—no minimum size
- You may not possess any trout smaller than the minimum size limit.
- You may only fish with artificial flies and streamers.
- You may only fish with conventional fly fishing tackle (fly rods, fly reels, and fly line. Any method of angling when the fly is cast directly from the reel is prohibited.
- The use of spinning, spincast, and casting reels is prohibited.
- You may not possess or use any natural bait, live bait, or any device enhanced with a scent capable of catching fish.

Delayed Harvest Trout Fishing Areas

Group I Areas:

- Catoctin and Little Catoctin Creek, Frederick County—from US Route 40 near its intersection with MD Route 17 within Doubs Meadow Park downstream to the lower park boundary near Myersville.
- Catoctin Creek, Frederick County—from the southernmost boundary of Catoctin Creek Park upstream to 200 feet north of the Sumantown Road Bridge.

- Middle Patuxent River, Howard County from US Route 29 downstream to Murray Hill Road.
- Town Creek mainstem, Allegany County within Green Ridge State Forest, from a red post located approximately ³/₄ mile downstream of the upper ford on Lower Town Creek Road, just south of the Wagner Road intersection, downstream to the red post located just upstream of the lower ford on Lower Town Creek Road (Mallory Place), and from a red post located approximately ¹/₂ mile downstream of Maniford Road to a red post located approximately l³/₄ miles downstream (Bull Ring Ranch).
- South Branch Patapsco River from West Friendship Rd (Howard County) and Main Street (Carroll County) upstream approximately 1.1 mile to the upper boundary of the Hugg Thomas Wildlife Management Area.

Restrictions:

- From June 1–Sept. 30, Creel Limit (all species) combined—5 Daily / 10 Possession, with no tackle restrictions.
- From Oct. 1–May 31, you:
 - May not possess trout in these areas.
 - Must immediately release any trout from which the trout was taken.
 - May not possess or use any natural bait, live bait, or any device enhanced with a scent capable of catching fish.
 - May not fish with a barbed hook in these areas.

Group II Areas:

- Casselman River mainstem, Garrett County — from a boundary marked by two red posts on both stream banks located on the south side of the Interstate 68 eastbound bridge downstream to the Pennsylvania state line.
- North Branch Potomac River mainstem, Garrett County—from the lowermost boundary of the Potomac State Forest near Lostland Run to the uppermost boundary of the Potomac State Forest at Wallman.
- Youghiogheny River mainstem, Garrett County—below Friendsville from a site located 50 yards downstream of Maple Street (at the confluence of Minnow Run) downstream 1.8 miles to the powerline crossing upstream of the Youghiogheny Reservoir.

Restrictions:

• From June 16–Sept. 30, Creel Limit (all species) combined—5 Daily / 10 Possession. with no tackle restrictions.

- From Oct. 1–June 15, you:
 - May not possess trout in these areas.
 - Must immediately release any trout.
 - May not possess or use any natural bait, live bait, or any device enhanced with a scent capable of catching fish.
 - May not fish with a barbed hook in these areas.

Put-and-Take/Catch-and-Return Trout Fishing Area

Area:

• Owens Creek, Frederick County—mainstem from Buck Lantz Road downstream to Roddy Road.

Restrictions:

- From March 1–May 31:
 - No bait, lure or tackle restrictions are in effect.
 - Put-and-Take Trout Area regulations apply.
- From June 1-the last day of February, you:
 - May not possess trout in these areas.
 - Must immediately release any trout.
 - May not possess or use any natural bait, live bait, or any device enhanced with a scent capable of catching fish.
 - May not fish with a barbed hook in these areas.

Beaver Creek

Area:

• Beaver Creek from Albert Powell State Fish Hatchery downstream to confluence with Antietam Creek.

Restriction:

- You may not possess brown trout in this area.
- You must immediately release any brown trout.



SPECIAL MANAGEMENT AREAS—ALL SPECIES

Youth, Senior and Blind Angler Fishing Areas

Areas:

- Laurel Run (Moscow), Allegany County.
- Pangborn Pond, Washington County.
- Rising Sun Pond, Cecil County—restrictions in effect from March 1 through May 15. On May 16, the area has no age restriction.
- Boonsboro Pond, Washington County behind Boonsboro Free Library.

Restrictions:

- Fishing is limited to anglers who are under 16 years old, 65 years and older, or blind.
- Put-and-Take Trout Fishing Area regulations apply in these areas.



YOUR MARYLAND FISHING LICENSE Helps protect Our natural resources.





HERE





A Maryland Fishing License is required for anyone age 16 or over.

Youth and Blind Fishing Areas

Areas:

- Carroll Creek, Frederick County—from the red post located 300 yards upstream of Baughmans Lane, downstream to the dam at College Avenue.
- George's Creek, Allegany County—within Town Park in Westernport.
- Glades Park Pond, Garrett County—on Liberty Street in Oakland.
- Little Tonoloway Creek, Washington County—within Weidmeyer Park in Hancock.
- Little Antietam Creek, Washington County—at Keedysville, from Coffman Farms Road downstream to MD Route 34.
- Parkview Pond, Garrett County—off Hershberger Lane in Grantsville.

Restrictions:

- Limited to anglers who are under 16 years old or blind.
- Put-and-Take Trout Fishing Area regulations apply in these areas.

Impoundments Limited to Catch-and-Return Fishing

You may not possess any fish in these areas:

- Lake Hashawa, Carroll County.
- Upper John Owings Pond, Carroll County.

• Waterworks Park, Anne Arundel County— City of Annapolis.

REPORT A POLLUTION INCIDENT

EMERGENCY

You may report any environmental emergency by calling toll free (866) 633-4686. Anonymous calls are accepted.

NON-EMERGENCY

To report non-emergency environmental concerns go to https://mde.maryland.gov/ pages/reportpollution.aspx



NEW! YOUTH-ONLY TROUT FISHING DAY

March 23, 2024 in all Closure 1 and Closure 2 Areas

Times: 6:30 a.m.-10 p.m.

Creel limit: 2 trout per child younger than 16 years of age (no brook trout allowed)

Individuals 16 years of age or older may not fish in these areas on this day.

TAKE A CHILD FISHING!



- My First Fish Certificate: Recognize a child with a certificate for their first fish.
- Youth Fishing Rodeos: Events which enable and encourage kids to catch a fish.
- Youth Angler's Log: Share Your Catch!
- Youth Fishing Club: Membership is free and open to ages from 5 to 15. All members receive a newsletter and gifts for joining.

Learn more about these and other youth fishing programs at: *dnr.maryland.gov/ fisheries/pages/youth/index.aspx*.

FISH CONSUMPTION GUIDELINES

Fish are recommended as part of a healthy and balanced diet. Most fish are safe to eat, but some have levels of contaminants which may be harmful.



The Maryland Department of the Environment monitors fish and provides consumption advisories with recommended limits about how often certain fish should be eaten to minimize health risks. These advisories are intended for people who eat Maryland fish on a regular basis.

The Maryland Department of the Environment analyzes fish for two contaminants which can pose health risks and are known to accumulate in fish: PCBs and methylmercury. The information included in Maryland Department of the Environment consumption advisories is of particular importance for women and children because of the potential harmful effect of these contaminants on developing brains.

To see fish consumption advisories and other information which will help you make the best choices about what fish you eat and how often to eat them, visit *mde.state.md.us/programs/marylander/ fishandshellfish/pages/fishconsumptionadvisory.aspx* or call 410-537-3906.

THE SIMPLE ACT OF FISHING, PRESERVES FISHING.

Every time you purchase a fishing license or register your boat, a portion of the proceeds go toward preserving our nation's coastlines, lakes, rivers and streams. Protecting our memories on the water for generations to come.



Learn more at TakeMeFishing.org/Conservation



Largemouth Bass and Smallmouth Bass Slot Length Limit Areas

Areas:

- Johnson Pond, Wicomico County.
- Leonard Mill Pond, Wicomico County.
- Little Seneca Lake, Montgomery County.
- St. Mary's Lake, St. Mary's County– located on MD Route 5.

Restrictions:

- You may not possess more than five bass (largemouth and smallmouth bass combined) per day while fishing in these areas.
- No bass in possession can measure between 11 and 15 inches long.
- Only one bass in possession may be 15 inches or longer.

Catch-and-Release Bass Fishing Areas

Areas:

- Monocacy River—from the Potomac River upstream to Buckeystown Dam.
- North Branch Potomac River—from the spillway in Cumberland upstream approximately 25 miles to US Route 220 Bridge at Keyser, West Virginia.
- Patapsco River—from Interstate 70 downstream to MD Route 144 (Frederick Road).
- Potomac River—from Dam No. 2 (Seneca Breaks) upstream to the mouth of the Monocacy River.

Restrictions:

- You may not possess largemouth or smallmouth bass in these areas.
- You must immediately release any largemouth or smallmouth bass into the water where it was caught.

Black Bass Conservation Fund

Maryland now allows anyone to donate any

amount to support black bass conservation through COMPASS. All money will be used to support black bass conservation in Maryland.



Good fishing and good habitat go hand-in-hand. Report situations that you think may threaten the environment, such as aquatic pollution, to **mde.webmaster@maryland.gov**. For emergency situations when a toxin has been released or there is a threat to human safety, please call **1-866-633-4686**. Maryland

LARGEMOUTH AND SMALLMOUTH BASS TOURNAMENT PERMITS

- A black bass tournament permit is required if all of the following conditions apply:
- The tournament has 10 or more boats participating.
- The tournament has a specific location where fish are weighed, measured, counted or otherwise entered.
- The tournament provides anglers an offer, reward or incentive for catching black bass.

For a list of permitted tournaments and additional permit information, go to *dnr. maryland.gov/fisheries/pages/bass/ta.aspx*

The application deadline is either 15 days prior to the tournament if the contest will have 10–50 boats, or 30 days prior for tournaments with 50 or more boats.

Directors are issued permits electronically within two weeks of their application.

TIPS FOR LIVE RELEASE TOURNAMENTS

- Use a big enough live well; one pound fish per gallon of water.
- Use a minimum 750 gal/hour pump.
- Use ice and water exchanges, and keep the live well water temperatures 5–7 degrees F below the river water temperature.
- Take extra care when fishing summer tournaments. Extreme heat can be a killer.
- Use continuous circulation and frequent water exchanges, and periodically lift the lids of live wells to expel carbon dioxide. This may require more of your attention during periods of rough water when bass experience increased stress.
- Act quickly if the live well stops working! Bucket in fresh water every 10 minutes, use a spare pump, move your fish to a working live well, or release them.

- Use an effective culling strategy that prevents tearing the lips or tissue of bass.
- Remove dead bass from live wells; do not discard harvested species at boat ramps or near parking lots. In many cases, harvested fish can be consumed or donated for consumption.
- Clean and remove algae or plant material from live well and intake systems.





Scan the QR Code for more about bass conservation



RIVER BOATING AND SAFETY INFORMATION

Regulations

A person aboard a vessel, raft or tube must wear a U.S. Coast Guard Approved Type I, II, III or V life jacket at all times while on the upper Potomac River and its tributaries, between November 15 and the following May 15. This regulation is in addition to class III, IV, V, and VI White Water Stream segment regulations, which require life jackets to be worn at all times.

Class III rapids (hazardous)

Dam #3 to Knoxville Falls.

Class IV rapids (significant hazard to life)

Great Falls (foot of falls) to Chain Bridge.

Class VI rapids (extreme risk to life)

Great Falls area from the base of the aqueduct dam to a line from the foot of the main falls on the Virginia shoreline to the Maryland shoreline below Olmstead Island.

Safety Tips

ALWAYS wear an approved life jacket while on the Potomac. Leave a float plan with someone at home describing where you are going, who you're with and when you expect to return. Know the weather predictions for the area. REMEMBER the river currents are strong and unpredictable, especially after heavy rains. Wading should NOT be attempted when the river levels exceed the normal level.

River Flow Information

- Conowingo Dam spill hotline— 877-457-2525.
- Jennings Randolph Lake (North Branch Potomac) and Savage River Dam projected releases—410-962-7687 or *nab-wc.usace. army.mil/mapserver/index.html.*
- Potomac River flow at Hagerstown—301-223-6377.
- Susquehanna riverflow at Conowingo— 888-457-4076.
- U.S. Geological Survey flow information for all Maryland waters—*md.water.usgs.gov.*
- Youghiogheny River white water release schedule—315-413-2823 or *deepcreekhydro.com*.
- C&O Canal nps.gov/choh/planyourvisit/conditions.htm



DOG HEALTH ALERT

Dog owners are asked to keep pets away from Dark False Mussels and also to take these preventative measures to ensure the safety of your pet. Consumption of Dark False Mussels has been associated with canine illness events and fatalities.

- Keep pets away from boats after being pulled out of water
- · Clean boats away from animals
- Dispose of all boat scrapings properly keep dogs on leash to avoid exposure

If you suspect your dog is sick from having eaten dark false mussels, take them to a veterinarian immediately.



WOOLFORD STORE





Beer & Wine • Groceries Fishing Tackle • Rods • Reels Knives • Crabbing Supplies Full-Service Deli

WOOLFORD GENERAL STORE

1614 Taylor's Island Rd. Woolford, MD 410-228-3020 Mon-Sat: 6am-9pm Sun: 7am-6pm



Best Cheesesteak Three Years Running!







FISH IDENTIFICATION

For the most up-to-date Maryland Fishing Information—dnr.maryland.gov/fisheries

📄 Atlantic Coast 🔵 Nontidal 🕚

Chesapeake Bay

For information on more species of fish go to: dnr.maryland.gov/fisheries/pages/fishfacts-index.aspx To learn more about some of Maryland's species of sharks go to page 45 of this guide. For Invasive Species identification go to page 36.





Atlantic Spadefish
See Snapper Species in table on page 20–21
FishMaryland Award Size 24"



Black Crappie
No minimum size, nontidal creel limit 15
FishMaryland Award Size 15"



Black Drum
16" minimum, creel limit 1
FishMaryland Award Size 48"



Brook Trout No minimum size*, creel limit 2* (combined) FishMaryland Award Size 12"



Brown Trout No minimum size*, creel limit 2* (combined) FishMaryland Award Size 21"



Chain Pickerel
14" minimum, creel limit 5 (nontidal); 10 (tidal) FishMaryland Award Size 24"



Channel Catfish
No size limits, nontidal creel limit—5; no tidal creel limit FishMaryland Award Size 30"



No minimum size or creel limit



Largemouth Bass See tables pages 18–20 FishMaryland Award Size 21"



Muskellunge 36" minimum, creel limit 1 FishMaryland Award Size 40"



Northern Pike 30" minimum, creel limit 2 FishMaryland Award Size 38"



Black Sea Bass
Please refer to the current public notices for this species, (dnr.maryland.gov/fisheries/Pages/pub_notices.aspx) FishMaryland Award Size 20"



Bluefish 8" minimum, creel limit 3 FishMaryland Award Size 34"

Cobia Cobia Cobia 40" minimum, see pp. 20 and 21 for creel limits FishMaryland Award Size 44"



Croaker (hardhead) 9" minimum, creel limit 25 FishMaryland Award Size 18"



Rainbow Trout No minimum size*, creel limit 2* (combined) FishMaryland Award Size 20"



Red Drum
(channel bass, puppy drum)
("minimum & 27" max slot limit, creel limit 1
FishMaryland Award Size 36", Catch & Release Only

FISH IDENTIFICATION

The "Species Award" is part of FishMaryland. To find out more go to page 46 or go to dnr.maryland.gov/fisheries/pages/challenge/index.aspx



Sheepshead
No minimum size, creel limit 4
FishMaryland Award Size 24" in Chesapeake, 20" in Atlantic



Smallmouth Bass
See tables pages 18–20
FishMaryland Tidal & Nontidal Award Size 20"



Spanish Mackerel 14" minimum, creel limit 15 FishMaryland Award Size 22"



No minimum size limit, creel limit 50 FishMaryland Award Size 12"



Spotted Seatrout



* except where otherwise indicated in nontidal limits



Summer Flounder (fluke) 🔵 🧲

Please refer to the current public notices for this species, (*dnr.maryland.gov/fisheries/Pages/pub_notices.aspx*) FishMaryland Award Size 24"



Tautog See tables pages 20–21 FishMaryland Award Size 24"

Walleye See pages 18 and 20 for season and limits FishMaryland Award Size 26"



Weakfish 13" minimum, creel limit 1 FishMaryland Award Size 24"

White Perch
No minimum size or creel limit if caught hook & line;
minimum if caught with any other gear
FishMaryland Award Size 13"



9" minimum in tidal waters and nontidal rivers and streams; no minimum size in lakes and ponds; creel limit 10 FishMaryland Award Size 14"

Fish illustrations by Duane Raver and Diane Rome Peebles

Manyland Watermen's Association





Serving Maryland's commercial fishermen and seafood industry since 1973. To learn more about the MWA or to view our upcoming eveants visit: www.MarylandWatermen.com info@marylandwatermen.com Office 410-216-6610 Cell 202-580-9377



Missed the printed edition?



dnr.maryland.gov

PUBLIC LAKES & PONDS

The use of boats or motors on ponds and lakes is subject to local restrictions. Consult with local authorities before making your trip. * Designates locations with boat ramp facilities.

ALLEGANY COUNTY		
PROPERTY	LOCATION	ACREAGE
BATTIE MIXON FISHING HOLE	MD Route 51 at Oldtown	33
COTTON COVE POND	Lion's Park Glendening Recreational Complex in Frostburg	1
DAN'S MOUNTAIN POND	MD Route 36 two miles east of Lonaconing	1
EVITTS CREEK COMMUNITY PONDS	I-68, Exit 46 four miles east of Cumberland	4
LIONS PARK POND	Frostburg (subject to user restrictions by the city of Frostburg)	1
ORCHARD POND	MD Route 51 Green Ridge State Forest	2
* ROCKY GAP LAKE (LAKE HABEEB)	I-68, Exit 50 five miles northwest of Flintstone	243
WHITE SULPHUR COMMUNITY POND	I-68, Exit 62 Green Ridge State Forest, 12 miles east of Flintstone	1

14. 8 21

7 1 40

ANNE ARUNDEL COUNTY

FRIENDSHIP PARK POND	Route 778, Friendship	1
FRIENDSHIP POND	MD Route 176	1
LAKE WATERFORD	Route 648 near Severna Park	11
PATUXENT PONDS	Patuxent Road near Conoways	3.2
WATERWORKS PARK	by permit only	1.5
BALTIMORE COUNTY		
AVALON POND (LOST LAKE) GLEN ARTNEY AREA	within Patapsco Valley State Park, entrance on South St. off MD Rt.1	1
GWYNBROOK COMMUNITY POND	off US Route 140 near Owings Mills	1.3
HILLCREST POND	MD Route 144 at Lansdowne	4
LAKE ROLAND	MD Route 139 Baltimore	98.2
* LIBERTY RESERVOIR	MD Route 26 near Ward's Chapel	3100
* LOCH RAVEN RESERVOIR	MD Route 146; Dulaney Valley Road	2400
* PRETTYBOY RESERVOIR	off MD Route 25 and US Route 111, Beckleysville Road	1500

HELP SAVE MARYLAND'S ENDANGERED HELLBENDERS– PLEASE DO NOT KILL

The hellbender is a large, dark, aquatic salamander that can live for more than 30 years and grow to over two feet long. Hellbenders can bite,



and their protective coating of slime makes them difficult to handle. If you catch a hellbender on your fishing line, cut the line as close to the hook as possible and let the animal go.

If you have seen or caught a hellbender, we would like to hear from you. Please call the department's Wildlife and Heritage Service at 410-260-8540.

CALVERT COUNTY		
PROPERTY	LOCATION	ACREAGE
CALVERT CLIFFS PARK POND	Route 4, near Lusby	1
HUTCHINS POND	off Mt. Harmony Road, off Route 2, near Sunderland	2.3
CAROLI		
CHAMBERS LAKE	MD Route 306 in Federalsburg	6
* SMITHVILLE LAKE	US Route 404 east to Noble Road	40
CARRO	LL COUNTY	
BENNETT CERF POND	off MD Route 27 within Random House Industrial Park	1
FARM MUSEUM POND	west of MD Route 32 near Westminster	4.7
LAKE HASHAWHA	off Rinehart Road	1
* LIBERTY RESERVOIR	Route 26 near Wards Chapel	3100
NORTH CARROLL COMMUNITY POND	MD Route 30 at Manchester	1.2
* PINEY RUN RESERVOIR	MD Route 32 near Eldersburg	300
ROBERT'S MILL POND	east of Taneytown north of Route 140	2
UPPER JOHN OWINGS	John Owings Road	0.5
WESTMINSTER COMMUNITY POND	US Route 140 at Westminster	1.3
CECIL		
* CONOWINGO RESERVOIR	US Route 1 at Conowingo	4000
ELKTON COMMUNITY POND	MD Route 281 east of MD Route 213	1.3
RISING SUN COMMUNITY POND	MD Route 273 in Rising Sun	1
CHARL	ES COUNTY	
* GILBERT RUN PARK (WHEATLEY LAKE)	MD Route 6; east of Oliver's Shop	75
HUGHESVILLE COMMUNITY POND	MD Route 5 at Hughesville	1
* MYRTLE GROVE LAKE	MD Route 225 near Ripley	23
DORCHES	STER COUNTY	
GALESTOWN LAKE	Galestown Road east of MD Route 313	15
FREDER	ICK COUNTY	
BRUNSWICK COMMUNITY POND	US Route 79 at Brunswick House Industrial Park	1
* CUNNINGHAM FALLS LAKE	MD Route 77 west of Thurmont	42
EMMITSBURG RESERVOIR (Rainbow lake)	Hampton Valley Road near Emmitsburg—Town Permit Required	8
FRANK BENTZ MEMORIAL POND	MD Route 77 west of Thurmont	2
GAMBRILL COMMUNITY POND	US Route 40 near Frederick	1
LIBERTYTOWN COMMUNITY POND	MD Route 75 at Libertytown	1
URBANA COMMUNITY POND	Dixon Road off Route 80 at Urbana	5

Photo by Rob Purdy

PUBLIC LAKES & PONDS

GARRETT COUNTY

	GATTE		
	PROPERTY	LOCATION	ACREAGE
l	ACCIDENT COMMUNITY POND	US Route 219 Accident	1
ĺ	* BROADFORD LAKE	MD Route 135 at Mt. Lake Park	230
ĺ	* DEEP CREEK LAKE	US Route 219, McHenry	3900
	* HERRINGTON MANOR LAKE	US Route 219 five miles north of Oakland	44
	* NEW GERMANY LAKE	I-68, Exit 22 six miles south of Grantsville	10
5	PINEY RESERVOIR	US Route 40 Alt. north on Piney Run Road east of Grantsville	120
	PLEASANT VALLEY LAKE	MD Route 495 twelve miles south of Grantsville	18
	* JENNINGS RANDOLPH LAKE	MD Route 135 south on Mt. Zion Road five miles from Kitzmiller on West Virginia Route 46	952
	* SAVAGE RESERVOIR	MD Route 135 on Savage River Road	350
	* YOUGHIOGHENY RESERVOIR	MD Route 42 two miles north of Friendsville	800
1	HARFOR	RD COUNTY	
ĺ	BYNUM RUN COMMUNITY POND	MD Route 22 at Bel Air	1.1
	* CONOWINGO RESERVOIR	Broad Creek Landing and Glen Cove Marina—Darlington, MD	4000
	DUBLIN DELL COMMUNITY POND	MD Route 136 in Dublin	1
	FOREST BRANCH PARK	Joppatowne, Foster Branch Road	1
	FOREST HILL COMMUNITY POND	MD Route 23 at Forest Hill	1.3
1	HOWAR		
l	* CENTENNIAL LAKE	Columbia	50
	LAKE ELKHORN	Columbia	37
	GUILFORD PARK POND	MD Route 32 off Interstate 95	0.5
	LAKE KITTAMAQUNDI	Columbia	31
	WILDE LAKE	Columbia	22
	KENT	COUNTY	
O 1000V	MILLINGTON WILDLIFE MANAGEMENT PONDS (4)	Massey Delaware Line Road, east of Massey—telephone 410-928-3650 for permission	3.7
	SASSAFRAS NRMA POND	Kennedyville	2
2	* URIEVILLE COMMUNITY LAKE	MD Route 213 north of Chestertown	35
1990	MONTGON		
	CLOPPER LAKE	within Seneca State Park	90
The state of the s	* DUCKETT RESERVOIR	MD Route 198 and US Route 29 Burtonsville	800
	KINGS COMMUNITY POND	US Route 355 and MD Route 121 Clarksburg	1
1	LAKE FRANK	MD Route 115 near Norbeck	54
J	LAKE NEEDWOOD	MD Route 115 near Norbeck	74
	* LITTLE SENECA LAKE	near Boyds	505
	MARTIN LUTHER KING, JR. PARK POND	1120 Jackson Road, Silver Spring	5
	PINE LAKE	MD Route 97 near Wheaton	5
	* TRIADELPHIA RESERVOIR	off MD Route 650 near Brighton	800
		and the second s	

PRINCE GEORGE'S COUNTY

PROPERTY	LOCATION	ACREAGE	
ALLENS POND	MD Route 197 near Bowie	10	
BOWIE TOWN CENTER POND	off Mitchellville Road, Bowie	8	
CEDARVILLE POND	off Cedarville Road in Cedarville State Forest	4	
COSCA LAKE	Thrift Road south of Clinton	11	
DUCK POND	US Route 193 and Adelphi Road in University Hills Park	1	
GOVERNOR BRIDGE NATURAL AREA POND	Governor Bridge Rd, Bowie	8	
GREENBELT LAKE	off Crescent Road in Greenbelt Park	21	
LAKE ARTEMESIA	Branchville Road, Berwyn Heights	38	
LAUREL LAKE	Route 1 and Cherry Lane, Laurel	11	
MELWOOD COMMUNITY POND	MD Route 223, Woodyard Road between MD Routes 4 and 5	1.3	
MERKLE PONDS	Merkle Wildlife Sanctuary, off Fenno Road	2	
MILLTOWN LANDING POND	Patuxent River Park, off Milltown Landing Road	1	
SCHOOLHOUSE POND	across from County Administration Building in Upper Marlboro	4	
TUCKER POND	Tucker Road near Oxon Hill	1.4	
QUEEN AN	INE'S COUNTY		
EWING POND PARK	MD 18 Grasonville	3	
TERRAPIN POND	MD 8 and Bateau Dr. Stevensville	4	
* TUCKAHOE LAKE	Rt.404 east to Rt. 480 to Eveland Rd to Crouse Mill Rd.	43	
* UNICORN LAKE	MD Route 313 south of Millington	45	
WHITEMARSH PARK POND	MD 213 Centreville	3	
* WYE MILLS COMMUNITY LAKE	MD Route 662 south of US Route 50	50	
ST. MAR	Y'S COUNTY		
* ST. MARY'S LAKE	MD Route 5, Calloway	250	
WASHING	TON COUNTY		
* BIG POOL	I-70, exit 12 MD Route 56 east of Fort Frederick State Park	88	
* BLAIRS VALLEY LAKE	Blairs Valley Road north of Clear Spring	35	
BROWNSVILLE COMMUNITY POND	MD Route 67 at Brownsville	1.2	
* GREENBRIER LAKE	Greenbrier State Park, US Route 40 near Hagerstown	42	
INDIAN SPRINGS COMMUNITY POND	Mooresville Road eight miles west of Clear Spring	1.3	
LITTLE POOL	off MD Route 615 east of Hancock	18	
WICOMICO COUNTY			
ALLEN POND	Allen Rd. Allen	10	
COLBURN MILL POND	S. Division St. Salisbury	10	
	Joohalla Streat at US Doute E0 to		

ALLENFUND	Alleli Nu. Alleli	10	
COLBURN MILL POND	S. Division St. Salisbury	10	
* JOHNSONS LAKE	Isabella Street at US Route 50 to Lake Street	108	
* LEONARDS MILL LAKE	U.S Route 13 north of Salisbury	30	
POWELLVILLE POND	MD Route 354 in Powellville	4	
SHUMAKER LAKE	MD Route 12 in Salisbury	35	

NEWTOWN PARK POND US 13 and US 113 Pocomoke City 7 SHAD LANDING STATE PARK POND Within Shad Landing Area US 113. Snow Hill 1

TIDAL / NONTIDAL DIVIDING LINES

The following boundaries are designated as dividing lines for tidal and nontidal waters. These boundary lines identify whether a nontidal fishing license or Chesapeake Bay and Coastal Sport Fishing license is required. If you are fishing upstream of the location listed, non-tidal fishing regulations apply. If you are fishing downstream of the location listed, tidal regulations apply. An interactive map of these divisions is located on the "Maps" page at *dnr.maryland.gov/fisheries/pages/maps.aspx*

Anne Arundel and Prince George's counties

- Anacostia River:
 - a) Northeast Branch Bridge at northbound lane of Alternate Route 1 Bladensburg Road.
 - b) Northwest Branch Bridge at southbound lane of Rhode Island Avenue.
- Furnace Branch—MD Route 2.
- Patuxent River:
 - a) Mainstem: bridge on MD Route 214.
 - b) Lyons Creek: MD Route 4.
- c) Stocketts Run: confluence with the river.
- d) Rock Run: confluence with the river.
- e) Ferry Branch: confluence with the river.
- Magothy River—Catherine Avenue.
- Marley Creek—MD Route 10.
- Severn River—bridge on MD Route 3.
- South River and its tributaries:
- a) North River: Rutland Road.b) Bacon Ridge Branch: Chesterfield
- Road. c) Beards Creek: MD Route 214.
- d) Broad Creek: Harry S. Truman Parkway.

Baltimore County

- Big Gunpowder Falls—three-fourths of a mile south of MD Route 7, the Old Philadelphia Road at the B&O Railroad Bridge.
- Little Gunpowder Falls—three-fourths of a mile south of MD Route 7, the Old Philadelphia Road at the B&O Railroad Bridge.
- Stansbury Park Pond—base of dam.
- Stemmers Run-Golden Ring Road Bridge.

Baltimore and Howard counties

• Patapsco River—B&O viaduct at Relay.

Calvert County

- Battle Creek—bridge about two miles east of Bowens (Sixes Road).
- Fishing Creek—one and one-half miles upstream from the mouth of the creek at Chesapeake Beach.
- Hall's Creek-bridge on MD Route 4.
- Hellen Creek—Mill Branch Road, near Solomons.
- Hunting Creek—bridge on MD Route 263 about 100 yards west of MD Route 4.
- Island Creek—Ross Road, near Brooms Island.

- Lyon's Creek—bridge on MD Route 4.
- Mills Creek—MD Route 760.
- Parkers Creek—MD Route 765.
- Plum Point Creek—bridge on MD Route 263.
- Quaker Swamp—MD Routes 2/4.
- St. Johns Creek-MD Route 4.
- St. Leonard's Creek-Parran Road.

Caroline County

- Chapel Branch—MD Route 313 near Piney Grove Church.
- Choptank River—bypass on MD Route 313 on the outskirts of Greensboro.
- Fowling Creek—wooden bridge on Stratum Road about one mile below MD Route 16.
- Hunting Creek—MD Route 331.
- Marshyhope Creek—at its confluence with Faulkner Branch.
- Mill Creek—MD Route 16.
- Tuckahoe Creek—abandoned stone railroad bridge upstream of MD Route 404.
- Watt's Creek—bridge on American Legion Road.

Cecil County

- Big Elk Creek—MD Route 213.
- Bohemia River—Telegraph Road.
- Happy Valley Branch—confluence with Susquehanna River.
- Little Elk Creek—US Route 40.
- Mill Creek—Old Elk Neck Road.
- North East River—MD Route 7.
- Octoraro Creek—bridge on US Route 222.
- Principio Creek—Amtrak crossing below MD Route 7.
- Rock Run—confluence with the Susquehanna River.

Charles, Montgomery and Prince George's counties

- Henson Run—bridge on Old Broad Creek Road.
- Hoghole Run-MD Route 6.
- Mattawoman Creek—bridge on MD Route 225.
- Nanjemoy Creek and its tributaries: a) Mainstem: MD Route 6.
 - b) Mill Run (Burgess Creek): MD Route 6.
 - c) Hill Top Fork: MD Route 6.
 - d) Wards Run: MD Route 6.
- Oxon Creek (Run)—MD Route 210.

- Patuxent River and its tributaries:
- a) Swanson Creek: MD Route 381.
- b) Mataponi Creek: St. Thomas Church Road.
- c) Spice Creek: MD Route 382, Croom Road.
- d) Full Mill Branch: MD Route 382, Croom Road.
- e) Black Swamp Creek: MD Route 382, Croom Road.
- Piscataway Creek—bridge on MD Route 224 (Livingston Road).
- Pomonkey Creek-Fenwick Road.
- Port Tobacco Creek—bridge on MD Route 6.
- Potomac River—Little Falls at man-made dam.
- Western Branch-bridge on MD Route 4.
- Wicomico River—Allens Fresh, bridge on MD Route 234.

Dorchester County

- Chicamicomico River—US Route 50.
- Transquaking River—dam at Higgins Mill Pond.

Harford County

- Bynum Run—Old Philadelphia Road Bridge on MD Route 7.
- Deer Creek—railroad bridge located at the mouth of Deer Creek.
- Gray's Run—CSX Railroad crossing upstream of US Route 40.
- James Run—Old Philadelphia Road Bridge on MD Route 7.
- Winter's Run—dam located one half mile south of MD Route 7, the Old Philadelphia Road.

Kent and Queen Anne's counties

- Chester River—500 yards upstream from the Pennsylvania Railroad Bridge at Millington at the point where the Cypress Branch empties into the Chester River.
- Herring Branch—MD Route 299.
- Morgan Creek—Wallis Road.
- Red Lion Branch—at its confluence with the Chester River.
- Sassafras River-MD Route 299.
- Unicorn Branch—U.S. Geological Survey weir just east of MD Route 313.
- Wye East River—Wye Mills Lake dam.

TIDAL / NONTIDAL DIVIDING LINES

St. Mary's County

- Budds Creek—MD Route 234.
- Chaptico Run—Chaptico Bridge on MD Route 234.
- Dynard Run—MD Route 242.
- Eastern Branch—MD Route 5.
- Gilbert Swamp Run—MD Route 234.
- Great Mills Run-bridge on MD Route 5.
- McIntosh Run—MD Route 5.
- Park Hall Run—MD Route 5.
- St. Clements Creek—MD Route 234 bridge at town of Clements.
- Tomakokin Creek-MD Route 470.
- Town Run-bridge on MD Route 5.

Susquehanna River

• Conowingo Dam-at US Route 1.

Wicomico and Worcester counties


- Barren Creek—US Route 50 Bridge.
 Beaverdam Creek—dam just upstream of
- US Route 13 (Business).
- Nassawango Creek—Furnace Road.
- Pocomoke River—bridge on Whiton Crossing, three miles south of Powellville.
- Wicomico River—Isabella Street in Salisbury.

MARYLAND

VOLUNTEER ANGLER SURVEY

Here is your chance to directly help in fisheries management. Participation is easy, visit our website: dnr.maryland.gov/fisheries/pages/survey/index.aspx

or use the AccessDNR app



There's a Map for that!



- Striped bass regulations by season
- Public angler access
- Tidal/nontidal dividing lines
- Boat ramp access
- Trout stocking locations
- Charter boat locations
- Boating speed zones
- and many more!

fieldnr.maryland.gov/Fisheries/Pages/maps.aspx

A Guide to Skin Wounds and Water Contact

Vibrio are bacteria that occur naturally in brackish and salt waters of the Chesapeake Bay and its tributaries, especially when the water is warm. If *Vibrio* or other bacteria come into contact with an open wound they can cause serious infections, particularly for people with liver disease or a weakened immune system.

Protect Yourself

- If you have any cuts or scrapes, avoid warm Chesapeake Bay and tidal tributary waters.
- If water contact cannot be avoided, cover wounds with waterproof bandages.
- Clean any cut or a scrape immediately
- with soap and clean water or hand sanitizer then wash as soon as possible.
- · Wear shoes and gloves to avoid cuts and scrapes.

If you develop a wound with unusual redness, swelling or drainage, SEEK MEDICAL ATTENTION IMMEDIATELY and let your health care provider know whether you came in contact with brackish or salt water.



Check the Status of Your Favorite Beaches

To always stay informed, download our new smartphone app or sign up for one of our text or email alerts. Data is available during Maryland's beach season, which runs from Memorial Day to Labor Day.

Be sure to avoid swimming near storm drains along the beach and within 48 hrs of a heavy rain event, or until the water clears.



410-537-3906 toll-free 800-633-6101 ext. 3906



INVASIVE SPECIES

The introduction of invasive and non-native species can cause irreversible changes in the food web. Several invasive species of concern are listed below. For information on other invasive and non-native species, and to see a list of species prohibited from transport, visit *dnr.maryland.gov/invasives*. To report the illegal transport or unauthorized introduction of invasive species, contact the Natural Resources Police—800-628-9944.

Snakehead

It is against Maryland, Virginia, and federal laws to possess, import, or transport live northern snakehead.

The Department of Natural Resources asks anglers to report snakeheads with a picture using Maryland's Invasive Fish Tracker at https://survey123.arcgis.com/share/ bf026700cada433296cab48ab2a090b6

If you catch a snakehead and want to eat it, you must immediately harvest the fish. Anglers are encouraged to catch and keep snakeheads year round. There is no minimum size or creel limit for snakeheads.

It is illegal to possess live northern snakeheads. This illegal act is punishable by a fine of up to \$2,500 per fish, up to \$25,000 per incident.

If you catch a snakehead with a blue or red tag, please report the tag number and the location, date and time of day when the fish was caught to the U.S. Fish and Wildlife Service at 800-448-8322.



Blue and Flathead Catfish

The Department of Natural Resources asks anglers to report blue catfish or flathead catfish with a picture using Maryland's Invasive Fish Tracker at *survey123.arcgis.com/share/ bf026700cada433296cab48ab2a090b6*

Chesapeake blue catfish and flathead catfish are invasive species that have spread rapidly throughout the Chesapeake Bay and its tributaries. These catfish have few natural predators, eat a wide variety of native fish and shellfish, and may cause ecological harm.

It is illegal to release live catfish into a waterbody different than where it was caught. This illegal act is punishable by a fine of up to \$2,500 per fish, up to \$25,000 per incident. Anglers are encouraged to keep for food or other beneficial uses year round. There is no minimum size or creel limit for these catfish.

Zebra Mussels


Zebra mussels are an aggressive invasive species and reproduce at a very prolific rate, out-competing native species for needed resources. These mussels quickly overtake and cover all available areas to such an extent that they can clog water intake structures, boats, moorings, ropes, fishing lines, traps, and even dams and power plants. Zebra mussels are established from the Susquehanna River and Flats to the upper Bay. Additionally, The Department of Natural Resources recently confirmed the presence of zebra mussels in tributaries of the upper Western Shore near Middle River in Baltimore County.

More information on zebra mussels is available at *dnr.maryland.gov/invasives/pages/ zebra_mussels.aspx*, including a fact sheet and reporting form. The department asks citizens, to report any suspected sightings to invasivemussels.dnr@maryland.gov.



HELP PROTECT OUR RESOURCES AND HARVEST AN INVASIVE SPECIES

If you are interested in selling the snakehead, blue catfish, or flathead catfish you catch, there may be a license that will let you do that. There are licenses that allow you to use hook and line or archery equipment to harvest and sell northern snakehead and finfish trotlines to harvest and sell Chesapeake blue and flathead catfish caught from tidal waters. For more information about these licenses, contact our Licensing and Registration Service at 410-260-3220.



INVASIVE SPECIES

STATE RECORDS FOR INVASIVE SPECIES

- Catfish, Blue 84.0 lbs., Ed Jones, 8/13/2012, Near Fort Washington, Potomac River
- Catfish, Flathead 57.0 lbs., Joshua Dixon, 12/27/2020, Lapidum Boat Ramp, Susquehanna River
- Northern Snakehead 21.0 lbs., Damien Cook, 7/5/2023, a Dorchester County River



To view more state records visit dnr.maryland.gov/fisheries/pages/ state-records.aspx or go to page 47.

Maryland's MOST UNWANTED

PREVENT THE SPREAD OF HARMFUL SPECIES:

<u>REMOVE</u> and dispose of aquatic plants, mud, and debris from your boat, motor, trailer and gear before launching and after haul out.

<u>DRAIN</u> all water from live wells, bilge, bait buckets, coolers, and motor immediately after use.

<u>DISPOSE</u> of all unused bait far away from the water. Immediately remove the heads of crayfish in the Upper and Middle Potomac, Monocacy River and Susquehanna River Basin. <u>RINSE</u> boat, motor, trailer, tackle and gear, including SCUBA gear with hot or high pressure water.

DON'T STOCK fish in any waters. The importation, introduction and transport of aquatic species without a permit is prohibited by law.

DON'T TRANSFER live fish from one area to another.

DON'T RELEASE aquarium fish into the wild.

INVASIVE SPECIES TRACKER

You can help Maryland's Department of Natural Resources to track the invasive species in our waterways. Use this form to report and help prevent their spread. <u>https://arcg.is/IKPjG90</u>



ARTIFICIAL REEFS

Maryland has artificial reef sites in both bay and ocean waters. These are collaborative projects between the Maryland Department of Natural Resources, the partner organizations of the Maryland Artificial Reef Initiative, and the Ocean City Reef Foundation.

The Maryland Artificial Reef Initiative is a volunteer organization including more than 60 private, state, and federal partners dedicated to preserving, restoring and creating fish habitat in tidewater Maryland. It acts as a funding mechanism under an agreement with the Coastal Conservation Association Maryland using private and corporate donations for reef development.

The Ocean City Reef Foundation works to build reefs off of Ocean City and, in partnership with The Maryland Artificial Reef Initiative, accepts donations as a non-profit 501(c)(3) at *ocreefs.org*.

For more general information on artificial reef projects and to view the Maryland Artificial Reef Initiative and The Ocean City Reef Foundation reef coordinates, go to *dnr.maryland.gov/fisheries/pages/reefs/index.aspx.*





STRIPED BASS

It is Illegal:

- To possess any cut up or filleted striped bass at any time aboard any boat on the tidal waters of Maryland. Striped bass must be landed whole.
- To use more than two hooks or two sets of hooks for each rod or line. Artificial lures or plugs with multiple hooks are considered l set of hooks.
- To use eels as bait while fishing for striped bass with hook and line from Dec. 11– May 15, inclusive, in the Chesapeake Bay and its tidal tributaries.
- To cull striped bass.
- To possess striped bass while fishing in the Chesapeake Bay or its tidal tributaries from midnight to 5 a.m.
- To remove a striped bass from the water with a gaff or a cast net.
- To take or shoot striped bass with a spear gun and spear in the tidal waters of the state.

- To fish for striped bass by any means or practice catch-and-release of striped bass in designated spawning areas from March 1–May 31.
- To intentionally snag a striped bass.

Striped bass may not be caught, harassed or possessed in the Exclusive Economic Zone, which stretches from 3–200 miles off the coast.

STRIPED BASS REGULATIONS MAPS

Visit *https://dnr.maryland.gov/fisheries/ Pages/sb_reg_maps.aspx* to view maps of striped bass regulations.

BE ON THE LOOKOUT FOR TAGGED FISH!

The success of tagging studies relies on anglers like you. If you catch a tagged fish, please follow the instructions printed on the tag, or call Fishing and Boating Services at 800-688-3467. Please record the tag number, capture date, fishing location, and total length.



CHESAPEAKE BAY AND TIDAL TRIBUTARIES (excluding the Susquehanna Flats, Lower Susquehanna River and Northeast River)

SEASON	FISHING LOCATIONS ALLOWED	CREEL AND SIZE LIMITS	REGULATIONS	RESTRICTIONS AND REMARK		
JAN. 1-FEB. 29	All Maryland Chesapeake Bay waters and the Potomac River are open to catch and release fishing only	No harvest	Catch and release only	 Directed catch and release of striped bass in the Potomac requires barbless hooks. Eels may not be used as bait. 		
MAR. 1–MAR. 31	Chesapeake Bay from the Brewerton Channel to the Virginia line including Tangier and Pocomoke Sounds.	No harvest	 Stinger (trailing) hooks are prohibited. Barbless hooks are required when trolling. Non-offset circle hooks or J hooks with a gap of less than ½ inch are required when using natural bait. No more than 6 lines may be employed while trolling regardless of the number of anglers on board. 	 Spawning rivers and the Upper Bay spawning area are off limits until June 1 to striped bass fishing. Eels may not be used as bait. See maps at: <i>dnr.maryland.gov/ fisheries/Pages/sb_reg_maps.aspx</i> 		
APR. 1–APR. 30	All areas closed to striped bass fishing. CLOSED • No catch and release fishing. Attempting to catch striped bass is illegal during this time period.					
MAY 1–MAY 15	See online	quide at erequ	lations.com/sb			

or scan the QR code below for up-to-date regulations:



MAY 16-MAY 31

JUNE 1–JULY 15

JULY 16-JULY 31

AUGUST 1-DECEMBER 10

DEC. 11-DEC. 31

STRIPED BASS

	SUSQUEHANNA FLATS, LOWER SUSQUEHANNA RIVER AND NORTHEAST RIVER					
SEASON	FISHING LOCATIONS ALLOWED	CREEL AND SIZE LIMITS	REGULATIONS	RESTRICTIONS AND REMARKS		
JAN. 1– FEB. 29	All waters are open to catch and release fishing only	No harvest	Catch and release only	• Eels may not be used as bait.		
MAR. 1–MAR. 31	Susquehanna Flats, upstream of a line from Sandy Point to Turkey Point and the Susquehanna River downstream from a line connecting the Susquehanna State Park boat ramp at Lapidum to Twin Rocks to Tomes Wharf in Port Deposit; and the Northeast River	Catch and Release only	 Stinger hooks are prohibited. Barbless hooks are required when trolling. Non-offset circle or J hooks with less than ½ inch gap are required when using bait. No more than six lines per boat are allowed when trolling. Eels may not be used as bait. 			
APR. 1–MAY 15	Susquehanna Flats closed to striped bass fishing	CLOSED	catch striped bass is illegal during this			
MAY 16-MAY 31		See online guide	e at eregulations.com/sb			
JUNE 1–JULY 15	or sca	an the QR code b	elow for up-to-date regulatio	ons:		
JULY 16–JULY 31						
AUGUST 1– DECEMBER 10	国際構成					
DEC. 11–DEC. 31						

ATLANTIC OCEAN, COASTAL BAYS AND THEIR TRIBUTARIES						
SEASON FISHING LOCATIONS ALLOWED CREEL AND SIZE LIMITS REGULATIONS RESTRICTIONS AND REMARK						
JAN. 1-DEC. 31	No area restrictions in state waters	1 fish per person per day, 28–31 inches	Striped bass may not be caught, harassed or possessed in the Exclusive Economic Zone, which stretches from 3–200 miles off the coast.	Must always use non-offset circle hooks when using fish, crabs or worms as bait or processed baits (treble hooks are prohibited) when targeting striped bass.		

NONTIDAL						
SEASON	RESTRICTIONS AND REMARKS					
RESERVOIRS	All nontidal reservoirs, lakes, and ponds.	al reservoirs, lakes, and ponds. 18 inch minimum size; 2 fish per person per day—only one of those fish may be larger than 30 inches				
NONTIDAL RIVERS AND STREAMS	Closed at all times					

Find Licensed Charter Boats and Fishing Guides



Use the map and table to locate licensed charters and fishing guides throughout the State.

dnr.maryland.gov/fisheries/pages/charters/map.aspx

BLUE CRABS—CHESAPEAKE BAY AND ITS TIDAL TRIBUTARIES

Crabbing License/Registration

See page 13.

Season

April 1–Dec. 15.

Time of Day

Setting gear and catching crabs is allowed during the following time periods:

Rivers, creeks and tributaries:

- April and Oct. through Dec. 15—one half hour after sunrise to sunset.
- May through Sept.—one half hour before sunrise to sunset.

Chesapeake Bay mainstem:

- April and Oct. through Dec. 15—one half hour after sunrise to 5 p.m.
- May through Sept.—one half hour before sunrise to 5 p.m.

Using handlines and dip nets is permitted 24 hours a day, as well as annually registered crab pots on private property.

Day of Week Restrictions

No recreational crabbing is allowed on Wednesdays except:

- When using crab pots from private property;
- When using handlines or dip nets;
- During a week when a state or federal holiday falls on a Wednesday or Thursday.

Minimum Size Limits (measured from tip to tip of spikes)

Male hard crab:

- April 1–July 14–5 inches.
- July 15–Dec. 15–51/4 inches.

Male peeler crab:

- April 1–July 14–31/4 inches.
- July 15–Dec. 15–3¹/₂ inches.

Soft crab:

• April 1–Dec. 15–3¹/₂ inches.

Daily Creel/Possession Limits

		DAILY CREEL / POSSESSION LIMIT		
LICE	INSE	MALE HARD CRABS	MALE PEELERS, SOFT CRABS OR COMBINATION	
UNLICENSED INDIVIDUAL	• From shore • From unlicensed boat • From waterfront crab pots		1 dozen	
LICENSED INDIVIDUAL From shore From unlicensed boat From waterfront crab pots		1 bushel 2 dozen		
	BOAT LIMIT	rs		
	With 1 unlicensed individual	2 dozen male crabs		
UNLICENSED BOAT	With 2 or more unlicensed individuals	4 dozen male crabs		
	With 1 or more licensees and any number of unlicensed individuals	See online guide		
LICENSED BOAT With any number of licensed or unlicensed individuals		See online guide		

It is Illegal for a Recreational Crabber:

- To sell crabs.
- To possess an egg-bearing (sponge) crab or any female hard or peeler crab.
- To set or fish a trotline, collapsible trap or crab net ring within 100 feet of another individual's set gear.
- To fish crab gear which belongs to another person.
- To harvest crabs while SCUBA diving.
- To use gear other than the gear listed in the table below.

Additional Crab Pot Rules

- Crab pots must have two cull rings, one measuring at least 2³/₁₆ inches and one at least 2⁵/₁₆ inches located in the exterior side panel or the top panels of the pot.
- Crab pots must have a turtle reduction device attached to each entrance or funnel in the lower chamber constructed of wire or plastic, rectangular in shape not larger than 1³/₄ inches high by 4³/₄ inches long.
- Annual registration required.

The Amount of Gear Allowed for Unlicensed and Licensed Recreational Crabbing

LICENSE STATUS	HANDLINES AND DIP NETS	CRAB POTS ON PRIVATE PROPERTY	TROTLINE	COLLAPSIBLE TRAPS AND NET RINGS	SEINE	EEL POTS
UNLICENSED	Unlimited	A maximum of 2 annually registered	Not Allowed	Not Allowed	Not Allowed	Not Allowed
LICENSED	Unlimited	crab pots per property regardless of the number of owners or lessees. These pots must be: • Marked with your DNRid • Set in front of private property within 100 yards of shore • Attached by a line to the property or marked by a buoy or pole and sign • Registered annually • Equipped with a turtle reduction device	Up to 1200 ft* Must have floats of the same color, size, shape on each end Floats must be marked with your DNRid	 Up to 30 traps, rings or combination of both* Must be marked with a buoy bearing your DNRid unless attached to a pier, wharf or boat License not needed if under the age of 16 Traps must have a flat bottom measuring no more than 20 inches by 15 inches and have no more than four articulated sides Net rings must have a diameter less than or equal to 30 inches 	 Mesh cannot be greater than ¼" Cannot exceed 50' in width and 5' in height Must be emptied from shore 	 Up to 10 eel pots for catching your own bait Must be labeled with your DNRid and may not be set in a buoy-free channel May not be used to harvest crabs

*The amount of gear is per boat regardless of the number of licensees or individuals on board.



J.O. No. 1 Brand Seafood Seasoning & more! Just check out some of what we have to offer!

- J.O. No. 2 "Crab House Spice"
- J.O. Black Crab Spice
- J.O. Cajun Seasoning
- J.O. Maryland Seafood Seasoning
- J.O. Lumberjack Meat/Poultry Seasoning
- J.O. Rib/Chicken Seasoning
- J.O. Venison/Steak/Beef Seasoning
- J.O. Soup Mixes





Dealer Inquiries Invited!

ന് സ്ക് സെ സിഡിന്റെ മാണ് ഒന്നെ ന ജ്ജാ സി രാഗ്യാന്ത്ര മാസ്ക മിഷ്യാനും, മ്പി മിമ്മു Check Out Our Online Store at store.jospices.com

★Laser Engraving ★Custom Gifts ★Insulated Tumblers ★Glassware ★Cutting Boards ★Crab Mallets ★Crab Knives ★Gift Baskets ★Fund Raising ★Corporate Gifts ★Custom Blends ★Co-packing ★Retail Store ★Apparel ★Gifts ★Decor and More!!



3721 Old Georgetown Rd. Halethorpe, MD 21227 410-247-5205 jospices.com Mention code 24MDFW at checkout for an extra 10% OFF on your order!



BLUE CRABS—ATLANTIC OCEAN, COASTAL BAYS AND TRIBUTARIES

Season

April 1–Dec. 31.

Harvest Restrictions

- There are no license or registration requirements, but gear must be marked with owners name and address.
- There are no time of day restrictions.
- The taking of sponge crabs is prohibited.

Minimum Size Limits (measured from tip to tip of spikes)

- Hard crabs—5 inches.
- Soft crabs—3½ inches.
- Peeler crabs
 - April 1–July 14–31/4 inches.
 - July 15-Dec. 31-31/2 inches.
- Mature female crabs—no minimum size.

Recreational Crabbing Daily Catch Limits

The daily catch limit in the waters of the coastal bays of the Atlantic Ocean and their tidal tributaries is:

- One bushel per person.
- · Two bushels per boat if two or more individuals are on the boat.



It is Legal

To crab in the coastal bays of Maryland's Atlantic Ocean and coastal tributaries using:

- No more than 600 feet of baited trotline, with floats of the same color, size and shape attached to each end; or
- No more than two 600-foot trotlines if two or more persons are in the boat; or
- Dip nets and any number of handlines; or
- Seines with mesh no greater than 1/4" that do not exceed 50' in width and 5' in height that is emptied from shore, or
- No more than 10 or a combination of 10 collapsible crab traps or crab net rings per person from docks, piers, bridges, boats or shoreline; or
- No more than 25, or a combination of 25, collapsible crab traps or crab net rings, if two or more persons are in a boat.

For waterfront property owners to set a maximum of two crab pots at their property, provided that:

- Pots are marked with the owner's name and address or DNRid; and
- Crab pots must have two cull rings, one measuring at least 23/16 inches and one at least 25/16 inches, located in the exterior side panel or the top panels of the pot.
- Crab pots must have a turtle reduction device attached to each entrance or funnel in the lower chamber constructed of wire or plastic, rectangular in shape not larger than 13/4 inches high by 43/4 inches long.

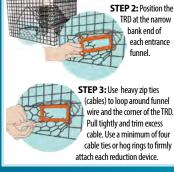
TURTLE REDUCTION DEVICES ARE REOUIRED BY LAW

Turtle reduction devices are required in recreational crab pots in Maryland. These devices reduce the number of terrapins entering a crab pot without hindering blue crab entry. Without turtle reduction devices, terrapins can enter crab pots and drown. To get instructions for making or attaching a turtle reduction device, visit dnr.maryland.gov/fisheries/pages/ regulations/crabpot.aspx

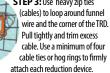
Installing a Turtle Reduction Device (TRD) on a crab pot.

STEP 1: Obtain a 1 34" x 4 34" TRD (metal or plastic) for each funnel opening in the crab pot, along wilh heavy plastic cable ties. Hog rings or cable ties can be used to attach metal TRDs.





TRD at the narrow bank end of each entrance funnel



BLUE CRAB IDENTIFICATION



SALLY An immature (adolescent) female blue crab is easily identified as having an inverted "V" or triangular shaped apron and red-tipped claws.



SOOK A mature (adult) female blue crab identified as having an inverted "U" or bell-shaped apron and red-tipped claws.



JIMMY A mature male blue crab with a long, narrow, inverted "T" shaped apron and blue-tipped claws.

Steven C. Zinski (www.bluecrab.info) (3)

OYSTERS AND CLAMS

Maryland residents may harvest oysters and clams for recreational purposes. No license is required.

Refer to maps of Maryland Shellfish Harvesting Areas for information on areas of restricted waters, closures, and coordinates of sanctuaries via mde.maryland.gov/ programs/marylander/fishandshellfish/pages/ shellfishmaps.aspx.

You may also call the Maryland Department of the Environment hotline 800-541-1210 to obtain information on conditional closures due to water quality or other environmental issues.

Recreational shellfish regulations for the Potomac River can be found at *prfc.us*.

It is Illegal

- · To take oysters or clams for recreational purposes while aboard a vessel where any person is engaged in commercial oystering or clamming.
- To recreationally harvest oysters or clams within a leased area, harvest reserve area, sanctuary or any other area closed by the state.
- To harvest oysters or clams if you are not a resident of Maryland.*
- * However, a nonresident may harvest clams in Worcester County.

RECYCLE **OYSTER SHELLS**

Please recycle your oyster shells. You can find information about recycling at: oysterrecovery.org/sra/

RANGIA CLAMS

The Rangia clam is often found in Maryland in low salinity water. Many of these areas, especially those within 200 feet of shore. have not been tested or approved by the Maryland Department of the Environment for shellfish harvest, and the consumption of these clams is not recommended.

Rangia clams should not be confused with the better-known hard clam found primarily in the coastal bays.



Oysters

Season, Creel Limit, Times and Days

Season: October 1, 2023-March 31, 2024 Catch Limit: 100 ovsters/person/day Days Allowed: Monday through Saturday Catch Times: Sunrise-Noon

Gear Restrictions

- A person may catch oysters ONLY by:
- Rakes
- Diving (includes SCUBA)
- Hand
- · Shaft tongs

Minimum Size Limits

Three inches measured from hinge to bill along the longest part of the shell. You must determine the size of the oysters prior to leaving the location from which they were caught. Any shell and undersized oysters must be returned to the water before you leave the area.

Hard Clams

Daily Harvest Restrictions 250 clams/person/day

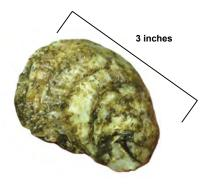
Gear Restrictions

Limited to hand-operated gear only, including hand rakes. Mechanical harvesting is not allowed.

Minimum Size Limits


One inch transverse measurement.

HOW TO MEASURE OYSTERS



HOW TO MEASURE CLAMS





dnr.maryland.gov

HIGHLY MIGRATORY SPECIES

Federal Highly Migratory Species Permits

To recreationally fish in federal waters for any authorized Atlantic tunas, billfishes, swordfish, and sharks (except spiny dogfish), and within the state waters for tunas, vessel owners must have a valid federal fishing permit for their vessel. A shark endorsement is needed to fish for sharks recreationally in federal waters. Call 888-872-8862 or go to *hmspermits.noaa.gov/* to obtain a permit/shark endorsement.

Passengers fishing on a vessel who do not possess a highly migratory species permit or have a state saltwater fishing license must register with National Oceanic and Atmospheric Administration's National Saltwater Angler registry. To register, go to st.nmfs. noaa.gov/nnri/.

Landing Requirements

All landings of bluefin tuna, billfishes, swordfish, and sharks must be reported using the Maryland Catch Card Census. Anglers must complete a catch card and exchange it for a tag to be placed around the tail before moving it from the vessel. Sharks caught from shore must be tagged before moving from the point of landing. Boats cannot be pulled from the water until the tag is in place.

Catch cards and tags are available at the following reporting stations:

- Alltackle, Ocean City (shark tags only)
- · Assateague Island National Seashore Visitor Contact Station/Campground Office Hunter's Station, Berlin (shark tags only)
- Atlantic Tackle, Ocean City
- Bahia Marina, Ocean City
- Buck's, Berlin (shark tags only)

ROUNDSCALE SPEARFISH LOOK VERY SIMILAR TO WHITE MARLIN

For more information on identification of swordfish and billfish, please go to: fisheries.noaa. gov/resource/educational-materials/atlantic-swordfish-and-billfish-identification-guide



HMS CATCH CARDS

All landings of bluefin tuna, billfishes,

Anglers must complete a catch card and exchange it for a tag to be placed

around the tail before moving it from

the vessel. Sharks caught from shore

must be tagged before moving from

the point of landing. Boats cannot be





WHITE MARLIN



pulled from the water until the tag is in place. You can find catch cards at the locations listed below or you can print your own at https://dnr.maryland.gov/fisheries/pages/coastal/tagging.aspx

- Department of Natural Resources/Natural Resources Police, Col. Jack Taylor Boathouse, Ocean City (after hours kiosk)
- Fisherman's Marina, Ocean City
- Ocean City Fishing Center, Ocean City
- Ocean Pines Marina, Ocean Pines
- · Pines Point Provisions and Seafood, **Ocean** Pines

PRIVATE RECREATIONAL TILEFISH PERMITTING AND REPORTING

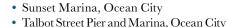
All private recreational vessels targeting or retaining golden or blueline tilefish from Virginia to Maine are subject to certain permitting and reporting requirements.

PERMITTING

Any recreational vessel that intends to fish for blueline or golden tilefish north of the North Carolina/Virginia border must have a Federal private recreational tilefish vessel permit before taking a trip. Apply for a permit on the Greater Atlantic Regional Fisheries Office Fish Online website, https://apps-garfo.fisheries.noaa.gov/fishtank/login/

REPORTING

Recreational vessel operators must report all trips that either targeted or retained tilefish within 24 hours of returning to port using an approved electronic vessel trip reporting (eVTR) system. Learn more about eVTR options here https://www.mafmc.org/rec-tilefish-evtr.



· Catch cards can also be downloaded at dnr.maryland.gov/fisheries/pages/coastal/ tagging.aspx

It is Illegal

- To sell, barter, or trade sharks or shark parts.
- To engage in shark finning.
- To fillet sharks at sea. All sharks caught by an angler must have heads, tails, and fins attached naturally to the carcass through landing.
- · Additional information and restrictions can be found here: https://www.fisheries. noaa.gov/atlantic-highly-migratory-species/ atlantic-highly-migratory-species-fisherycompliance-guides


Gear Restrictions

Anglers may use only handlines or rod and reel and must use corrodible, non-stainless circle hooks except when fishing with artificial flies/lures. You must have a device with vou that is capable of quickly cutting either the leader or the hook.



SHARKS

Shark Identification "IF YOU DON'T KNOW, LET IT GO"



Maryland manages 41 species of coastal sharks, including spiny dogfish.

Shark management is a joint effort of the State of Maryland, Atlantic States Marine Fisheries Commission, National Oceanic and Atmospheric Administration, and the International Commission for the Conservation of Atlantic Tunas.

Learn to identify sharks with this placard *dnr.maryland. gov/fisheries/ Documents/shark-idplacard-2018-web.pdf*



SEASON, HARVEST RESTRICTIONS, MINIMUM SIZE AND DAILY CREEL/POSSESSION LIMITS

SHARK SPECIES APPROVED FOR RECREATIONAL HARVEST*	SEASON	MINIMUM Fork Length	DAILY CREEL SHORE* (PER ANGLER)	DAILY CREEL VESSEL* (PER TRIP)
ATLANTIC SHARPNOSE SHARK, Bonnethead Shark	Open Year Round	None	Each recreational shore angler is allowed a maximum	Each recreational
BLACKNOSE SHARK, BLUE SHARK, COMMON THRESHER SHARK, FINETOOTH SHARK, PORBEAGLE SHARK	Open Year Round	54 inches	of 1 shark per calendar day from this list of approved species.	vessel is allowed a maximum of 1 shark per trip from this list of approved species.
BLACKTIP SHARK, BULL SHARK, Lemon Shark, Nurse Shark, Spinner Shark, Tiger Shark	Open Year Round Except May 15–July 15	54 inches	In addition, each recreational shore angler may harvest 1 of each of the	In addition, each recreational angler may harvest 1 of each of the following species per trip: 1. Bonnethead 2. Atlantic Sharpnose shark
GREAT, SCALLOPED, AND SMOOTH HAMMERHEAD SHARKS	Open Year Round Except May 15–July 15	78 inches	following species per calendar day: 1. Bonnethead 2. Atlantic Sharpnose shark	
SMOOTH DOGFISH	Open Year Round	None	None	None
SPINY DOGFISH	Open Year Round	None	None	None

Sharks that are transported by vessel are considered boat assisted, and regulated under the more restrictive vessel-fishing possession limits regardless of where they were caught. All species not listed in the above table, including sandbar, dusky, and shortfin mako sharks, may not be retained and must be released.

SHARK RULES

IF YOU CAN'T OR AREN'T GOING TO KEEP A SHARK:

• You must immediately release it in the water

IF YOU CAN'T OR AREN'T GOING TO KEEP A SHARK YOU MAY NOT:

- Sit on it
- Hold its mouth open
- Put it on dry sand
- Put it on a boat deck
- Use a gaff

MAXIMIZE THEIR CHANCE FOR SURVIVAL:

- Don't place hands in the gills
- Minimize fight times by using the appropriate gear
- Know how to identify them, "If you don't know let it go"
- Have a release plan and make sure everyone knows their role
- Cut the line, minimize trailing gear or use a dehooker



FISHMARYLAND

Recreational fishing offers opportunities for families and friends to spend quality time together, enjoying the abundant natural resources Maryland has to offer. Fish-Maryland is Maryland's recreational fishing award program and is a fun way to explore year-round recreational fishing and enjoy Maryland's affordable, accessible, diverse and high quality fishing opportunities.



Components:

- Species Award (includes catch and release)—Any angler fishing legally in Maryland may catch and report a trophy sized fish by landing any of more than 60 eligible species in three categories at or above a certain minimum size. If you catch a fish that meets or exceeds the official award size, simply lay the fish on a tape measure and photograph so that the species and size can be verified (HMS species cannot be removed from the water unless being kept. A photograph in the water is acceptable as long as the species can be identified). Submit your catch through our online registration process. Once your catch is verified, you will receive your award certificate within 45 days.
- **Invasive Species Award**—Recognizes anglers for reporting their harvest of certain eligible invasive fish species. "Invasive" describes a species that, when introduced into an ecosystem, aggressively

establishes itself and has the potential to negatively impact native plants, animals, or habitat. Currently there are three invasive fish species which naturally reproduce or migrate into Maryland waters and are eligible for the Invasive Species Award: blue catfish, northern snakehead and flathead catfish. Fish must be kept to qualify.

• Milestone Award—Milestone awards recognize those skillful anglers who catch multiple species, each milestone is marked with a certificate and a corresponding sticker. To qualify, anglers can only submit eligible catches caught from 2019 to present.

For information on FishMaryland, including rules and registration go to—dnr.maryland.gov/fisheries/pages/ challenge/rules.aspx.



FISHMARYLAND MINIMUM SIZES

CATCH AND RELEASE DIVISION*					
American Shad*	24 inches				
Blue Marlin*	any size				
Blue Shark*	any size				
Hammerhead Shark*	any size				
Hickory Shad*	18 inches				
Red Drum*	36 inches				
Sailfish*	any size				
Striped Bass*	40 inches				
Swordfish*	any size				
Thresher Shark*	any size				
Tiger Shark*	any size				
White Marlin*	any size				

NONTIDAL DIVISION					
Bluegill	11 inches				
Brook Trout	12 inches				
Brown Trout	21 inches				
Bullhead Catfish	15 inches				
Carp	36 inches				
Chain Pickerel	24 inches				
Channel Catfish	30 inches				
Crappie, Black	15 inches				
Cutthroat Trout	20 inches				
Largemouth Bass	21 inches				
Muskellunge	40 inches				
Northern Pike	38 inches				
Pumpkinseed	10 inches				
Rainbow Trout	20 inches				
Redbreast Sunfish	8 inches				
Redear Sunfish	11 inches				
Rock Bass	10 inches				
Smallmouth Bass	20 inches				
Tiger Muskie	40 inches				
Walleye	26 inches				
White Catfish	20 inches				
White Perch	13 inches				
Yellow Perch	14 inches				

FISHMARYLAND MINIMUM SIZES

CHESAPEAKE BAY DIVISION				
Black Drum	48 inches			
Blue Crab	8 inches			
Bluefish	34 inches			
Carp	30 inches			
Chain Pickerel	24 inches			
Channel Catfish	30 inches			
Cobia	44 inches			
Crappie, Black	15 inches			
Croaker (Hardhead)	18 inches			
Florida Pompano	17 inches			
Longnose Gar	36 inches			
Largemouth Bass	21 inches			
Northern Whiting (Kingfish)	14 inches			
Pumpkinseed	10 inches			
Rock Bass	10 inches			
Sheepshead	24 inches			
Smallmouth Bass	20 inches			
Spanish Mackerel	22 inches			
Spot	12 inches			
Spotted Seatrout	24 inches			
Summer Flounder	24 inches			
Tautog	24 inches			
Walleye	26 inches			
Weakfish	24 inches			
White Catfish	20 inches			
White Perch	13 inches			
Yellow Perch	14 inches			
INVASIVE SPECIES DIVIS	ION			
Blue Catfish**	40 inches			
Flathead Catfish**	34 inches			
Northern Snakehead**	30 inches			

FISHMARYLAND MINIMUM SIZES

ATLANTIC COAST DIV	SION				
Amberjack ¹	45 inches				
Atlantic Cod	36 inches				
Atlantic Spadefish	24 inches				
Black Drum	48 inches				
Black Sea Bass	20 inches				
Bluefish	34 inches				
Blueline Tilefish	25 inches				
Cobia ¹	44 inches				
Croaker (Hardhead)	18 inches				
Dolphin Fish (Mahi-Mahi) ¹	45 inches				
False Albacore ¹	24 inches				
Florida Pompano ¹	17 inches				
Golden Tilefish	35 inches				
Grey Triggerfish	18 inches				
King Mackerel ¹	40 inches				
Northern Whiting (Kingfish)	14 inches				
Sheepshead	20 inches				
Snowy Grouper	31 inches				
Spanish Mackerel	22 inches				
Spot	12 inches				
Spotted Seatrout	24 inches				
Summer Flounder	24 inches				
Swordfish ²	47 inches				
Tautog	24 inches				
Tuna, Albacore (Longfin) ³	36 inches				
Tuna, Bigeye ³	60 inches				
Tuna, Blackfin ³	30 inches				
Tuna, Bluefin ³	55 inches				
Tuna, Yellowfin ³	50 inches				
Wahoo ¹	60 inches				
Weakfish	24 inches				
Winter Flounder	17 inches				
* Only released fish ** Invasive species division—only harvested fish are eligible					
1 Use fork length measurement.					

2 Use lower jaw fork length measurement.

3 Use curved fork length measurement.

STATE RECORDS

STATE RECORDS				
	LANTIC COAST D 77.0 lbs.		0/02/2022	
Albacore (longfin) Atlantic Cod	24.0 lbs.	Thomas "Tad" Bodmer Fred Brungart	9/23/2022 5/31/2013	
Atlantic Spadefish	11.4 lbs.	Noel Lohr	9/2/2004	
Atlantic Tripletail	11.0 lbs.	Don Whittington	10/19/2019	
Black Seabass	8.0 lbs.	Hayward Madison	6/1/1978	
Bluefish	23.5 lbs.	Lillian Morris	10/30/1974	
Cobia Dolphinfish	94.6 lbs. 74.5 lbs.	Emma Zajdel Kristy Frashure	6/30/2016 8/16/2019	
Drum, Black	79.0 lbs.	Stanley Ilyes	9/7/1985	
Drum, Red*	70.0 lbs.	Robert Light	9/24/1977	
False Albacore	22.5 lbs.	Kevin Sheckells	6/25/1995	
Florida Pompano	3.0 lbs.	Vacant		
Flounder, Summer	17.0 lbs.	Anthony Vacari	10/3/1974	
Flounder, Winter	5.1 lbs.	Kevin Twilley	6/23/2015	
Gray Triggerfish Great Barracuda	6.0 lbs. 13.0 lbs.	Logan Liddick Stephen Humphrey	9/25/2020 10/06/2023	
King Mackerel	47.0 lbs.	Gerald Kauffman	10/18/1985	
Kingfish	2.5 lbs.	Grace Walker	10/1/1975	
Marlin, Blue	1,135.0 lbs.	Billy Gerlach	8/24/2021	
Marlin, White	135.0 lbs.	George Pierson	8/29/1980	
Pompano Dolphinfish	2.0 lbs.	Chris Stafford	9/20/2023	
Scup (Porgy)	6.2 lbs.	Pearl Hopple	7/4/1966	
Shark, Black Tip	193.0 lbs.	Brian Zysk	8/4/1991	
Shark, Blue Shark, Dogfish, Smooth	280.0 lbs. 18.0 lbs.	Martin Waltman Fay Ganster	9/13/1997 10/26/2022	
Shark, Dogfish, Spiny	11.5 lbs.	Meyels Sampson	5/17/1993	
Shark, Dusky*	469.0 lbs.	Jim Liberto	7/1/1982	
Shark, Great White*	467.0 lbs.	Jack Holmes	6/11/1992	
Shark, Hammerhead, Scalloped	266.5 lbs.	Scott Cusick	8/8/2012	
Shark, Hammerhead, Smooth	375.0 lbs.	George Wilson Ford V	6/17/2004	
Shark, Shortfin Mako*	876.0 lbs.	Jim Hughes	6/20/2009	
Shark, Sand Tiger*	334.0 lbs.	Billy Leidner	9/8/1983	
Shark, Sandbar* Shark, Thresher	235.0 lbs. 642.0 lbs.	Mark Sampson Brent Applegit	7/8/1983 6/19/2009	
Shark, Tiger	1,210.0 lbs.	Grace Czerniak	7/9/1983	
Sheepshead	18.0 lbs.	Robert Martin	9/22/2017	
Snowy Grouper	66.0 lbs.	Gregory Benn	7/30/2012	
Spotted Seatrout	13.0 lbs.	Jack Miller	8/21/1973	
Striped Bass	57.2 lbs.	Gary Smith	5/6/2006	
Swordfish	393 lbs.	Jeff Jacobs	9/23/2022	
Tautog	28.8 lbs.	Kenneth Westerfeld	1/2/2015	
Tilefish, Blueline Tilefish, Golden	20.0 lbs. 62.0 lbs.	Robert Purcell Steve Doctor	9/12/2012 10/22/2009	
Tuna, Bigeye	375.5 lbs.	Cecil Browne	8/26/1977	
Tuna, Blackfin	32.0 lbs.	Bob Zang	9/20/1998	
Tuna, Bluefin	625.0 lbs.	James Daniels, IV	8/3/1975	
Tuna, Yellowfin	236.5 lbs.	Mark Bennett	9/22/2002	
Wahoo	131.0 lbs.	John Schaar	6/30/2014	
Weakfish	16.0 lbs.	Donald Cannon	9/11/1976	
White Hake White Perch	16.7 lbs. 1.85 lbs.	Brian Gay Robert "Bob" Hudson	5/16/2019 4/28/2022	
	•		4/20/2022	
СН	ESAPEAKE BAY D			
Atlantic Spadefish	10.0 lbs.	Charlie Barron	7/15/2007	
Bluefish	22.0 lbs.	Thomas R. Talbott	5/8/1991	
Bluefish	22.0 lbs.	Ronald Raffo	5/31/1986	
Bluefish Carp	22.0 lbs. 49.0 lbs.	John Davidson Logan Kuhrman	10/18/1979 6/4/2022	
Catfish, Channel	29.6 lbs.	Kevin Kern	4/26/1997	
Catfish, White	9.6 lbs.	Brian Dvorak	6/3/2018	
Chain Pickerel	6.5 lbs.	James Grant	5/19/1965	
Cobia	97.8 lbs.	John Scheifele	9/12/1969	
Crappie	4.0 lbs.	Sid Stollings	3/30/2007	
Croaker	6.5 lbs.	Russell Knapp	9/4/2006	
Drum, Black	103.5 lbs.	Robert Messik Jr.	9/23/1973	
Drum, Red* Florida Pompano	74.4 lbs. 6.44 lbs.	Earnest Hutchinson Bobby Graves	5/15/1977 9/17/2023	
Flounder, Summer	15.0 lbs.	Kenneth Grimes	10/14/1978	
Hickory Shad*	4.0 lbs.	John Schaeffer Jr.	7/23/1971	
Largemouth Bass	11.2 lbs.	Justin Riley	1/26/2008	
Longnose Gar	18.3 lbs.	Samson Matthews	3/2/2020	
Norfolk Spot	2.0 lbs.	Parlett Moore	9/5/1978	
Rock Bass	1.0 lb.	Timothy A. Adams	5/4/1997	
Sheepshead Smallmouth Page	16.6 lbs.	Brian Summerlin	9/17/2023	
Smallmouth Bass Spanish Mackerel	6.0 lbs. 12.4 lbs.	Charles Janes Dean Mitchell	7/23/1979 10/6/2007	
Spotted Seatrout	16.4 lbs.	John Phillips	5/15/1977	
Striped Bass	67.5 lbs.	Devin Nolan	5/13/1995	
Tautog	9.0 lbs	Gary Halbeisen	10/29/2005	

5/18/1979 2.6 lbs Sid Stollings 11/21/1979 2.2 lbs. Niles Pethel Yellow Perch *Not currently accepting new state records for this species due to regulations

9.0 lbs.

8.1 lbs.

16.5 lbs.

Gary Halbeisen

Wayne Lappe

Vance Carter

10/29/2005

5/8/1979

5/3/1975

STATE RECORDS			
NONTIDAL DIVISION			
Bluegill	3.4 lbs.	Sarah Brenneman	8/9/1998
Carp	47.5 lbs.	Wayne Longenecker	6/11/1997
Catfish, Bullhead	4.9 lbs.	Nick Palese	5/18/2019
Catfish, Channel	27.9 lbs.	Steven Trent Abell	7/5/2004
Catfish, White	7.0 lbs.	Vacant	
Chain Pickerel	8.0 lbs.	Lee Haile III	1/2/2015
Crappie, Black	4.4 lbs.	Jason D. Morrison	5/30/2004
Fallfish	3.01 lbs.	Bryson Meyers	6/16/2023
Largemouth Bass	11.4 lbs.	Colton Lambert	7/31/2013
Muskellunge	33.0 lbs.	Kyle Mullenix	3/2/2022
Northern Pike	24.8 lbs.	Shawn Jacobson	10/16/1999
Redbreast Sunfish	0.8 lbs.	Vacant	
Redear Sunfish	2.3 lbs.	Vittie Alkocius	6/4/1985
Rock Bass	1.5 lbs.	Earl Jenkins IV	3/22/2010
Smallmouth Bass	8.3 lbs.	Gary Peters	10/4/1974
Striped Bass	47.1 lbs.	Robert Bruce	9/14/2000
Tiger Muskellunge	29.3 lbs.	Kevin Conner	2/14/1997
Trout, Brook	6.1 lbs.	Mike Fiorita, Jr.	4/10/1999
Trout, Brown	18.2 lbs.	Gary Kuhn	8/3/2001
Trout, Cutthroat	7.6 lbs.	David G. Martin	5/20/2000
Trout, Rainbow	14.2 lbs.	Dave Schroyer	10/21/1987
Walleye	14.3 lbs.	John McCarley	5/16/1998
Warmouth	0.7 lbs.	Dezi Collins	6/11/2018
White Perch	1.9 lbs.	George Venker	4/7/2017
Yellow Perch	3.3 lbs.	Philip Deere IV	3/12/2006

SPORT FISH STATE RECORDS

STATE RECORDS

All potential state record fish will be reviewed under the official rules. For state records rules and procedures, go to: dnr.maryland. gov/fisheries/pages/challenge/staterecordrules.aspx

RULES AND PROCEDURES

The department maintains sport fish state records and awards a plaque to an angler whose catch exceeds the current state record or establishes a new species category. Positive identification of the species of fish is mandatory for consideration of state record applications. The catch must be inspected in person by a department fisheries biologist. Immerse the fish in ice water until it can be weighed in order to preserve the weight.

Call 443-569-1398 or 410-260-8300 to report a potential state record catch. You must submit a state record application within two weeks of the date you catch the fish.

State record fish are determined by weight. Most fishing tackle shops do not have certified scales, so call ahead. Other establishments that sell products by weight such as a grocery, deli or shipping store may have a certified scale and be willing to help.

Except for fish in the Invasive Division, all fish must be legally caught with rod and reel during its open season. From the time that a fish strikes or takes a bait or lure, the angler must hook and fight the fish without the aid of any other person. The reel must be operated manually. Once the leader is brought to the rod tip, more than one person is permitted to help land the fish.

Fish designated as eligible for the Invasive Division (currently northern snakehead, blue catfish and flathead catfish) can be caught and kept by all legal recreational fishing gear including rod and reel, bow and spear.

Fish caught from privately-owned fee fishing waters are not eligible for record consideration.

The fish must be considered trophy sized, commonly available and sought after for the department to consider opening a new species category for recognition. Thresholds for trophy size are established by the department using the best data available to create a benchmark weight.

The department reserves the right to investigate the methods used in catching the fish and the accuracy of measuring and weighing. It also reserves the right to reject any application based on the results of the investigation.



White (American) Shad*

Tautog

Weakfish

White Perch

MARINE MAMMALS AND SEA TURTLES

MARYLAND'S MARINE MAMMAL AND SEA TURTLE STRANDING 24-HOUR HOTLINE: 800-628-9944

- In Maryland call 800-628-9944 to report all (live or dead) stranded sea turtles or marine mammals (including manatees, dolphins, whales, porpoise and seals).
- If calling from outside Maryland, please use:
 - Live animals: 410-373-0083 (National Aquarium Animal Program)
 - Dead animals: Call or text location and description to 443-758-6607 (Department of Natural Resources Marine Mammal and Sea Turtle Program)
- Do not touch, harass, feed or handle live or dead marine animals. Marine mammals and sea turtles are protected by federal and state laws that specify fines of up to \$50,000, imprisonment, and/or vessel confiscation.
- Record your location using latitude/longitude, and a detailed description of your location including landmarks.
- Estimate and note the length, size, color, noticeable body parts, and any movement of the animal.
- Take photos of the animal.
- For more information, visit *dnr.maryland.gov/fisheries/pages/oxford/* stranding.aspx

Department biologists conduct necropsy examinations when feasible to determine cause of death, and notification of fresh carcasses is important.

Sea turtles and marine mammals: manatees, seals, dolphins and whales are included in our stranding response protocols.



Sea turtles in Maryland include: Kemp's Ridley, Loggerhead, Leatherback and Green



Department biologists collecting carcass of sperm whale in Ocean City, MD.

BOATERS WHALES, SEA TURTLES, SEALS, STURGEON AND YOURSELF FROM FROM PREVENTABLE BOAT COLLISIONS. Know before you go



Slower boat speeds give animals time to get out of your way.

Report Report entanglements to 800-628-

9944. Call Stranding Responders immediately at 410-373-0083 or 443-758-6607 or US Coast Guard on CH-16 on your VHF radio.

Clean up

ALWAYS clean up your trash! Sea turtles can confuse garbage, especially plastic, floating in water for food. If sea turtles eat garbage they can die.

dnr.maryland.gov/fisheries/pages/oxford/stranding.aspx

Find Maryland Fishing Spots



CROCODILE BAY RESORT OSA PENINSULA, COSTA RICA

Book Your Dream Sport Fishing Vacation Today! 1.800.733.1115

4 Star Resort | Sport Fishing | Eco Adventures | Luxury Spa



Book Your World Class Fishing or Adventure Vacation Today 1-800-733-1115!



Crocodile Bay Resort USA Office 1250 North McDowell, Petaluma, CA 94954 USA 1.800.733.1115 - local (707) 559 - 7990 fax (707) 559 - 7997 visit us online at www.crocodilebay.com CST# 2049694-10

DESTINATION





Never let your traditions fade. Protect your boat.

Insure every moment with America's #1 boat insurer.

1-800-PROGRESSIVE / PROGRESSIVE.COM



Get a quote in as little as 4 minutes

