Sature de la constante de la c

Striped Bass Current Status page 10

SPECIAL SHOW EDITION FULL REGULATIONS COMING IN APRIL

Striped Bass Citizen Science Project

page 13

Recreational Saltwater Fishing Regulations

- Get Your 2024 Saltwater Recreational Permit
- Massachusetts Saltwater Fishing Derby
- Commonly Caught Species
- Lobstering and Crabbing
- Bait & Tackle Shops
- Charter & Head Boats

DIVISION OF MARINE FISHERIES DEPARTMENT OF FISH AND GAME

Get Your Striper Plate!



Support the conservation of striped bass with a striper license plate!

Where does your money go?

Funds from the sale of striper plates will be used to support:

- Striped bass research
- Habitat improvements
- Forage fish restoration

Order your striper plate in just a few easy steps! Learn how at mass.gov/striper-plate.







Contents.



On the Cover: A shore angler holds up a striped bass just before releasing it. Photo courtesy of Capt. Cody Rubner

Features

	Irrent Status	
How Old Is My S	Striper?	11
Safe Handling a	nd Circle Hooks	12
	tizen Science Project.	
	American Eel	

<u> Welcome Letter</u>

Massachusetts Fisheries Are Great Help Us Make Them Better

For saltwater anglers, Massachusetts is an amazing place to live, vacation, or visit. We have access to colder-water species of the Gulf of Maine such as haddock and cod and the warmer-water species that visit our shores in the summer and fall, such as black sea bass, scup, bonito, and false albacore. Because of this diversity, Massachusetts likely has the best fishing opportunities in all the Northeast.

Fish populations and fishing opportunities are constantly changing, and temperatures seem to be a big driver. Our winters aren't as cold as they used to be and it's rare when our harbors ice in. Our average summer temperatures are getting warmer, driving increases in fish that have been more common in the mid-Atlantic states. Even species such as scup, black sea bass, and fluke that have always been common in waters south of Cape Cod are now seen with



Daniel J. McKiernan Director

regularity north of the Cape. DMF biologists increasingly get inquiries from anglers about fish they are catching but had not seen before. In our southern waters this list includes northern kingfish and lizardfish- and let's not forget the story of the tarpon caught from shore in Mashpee last summer that had everyone talking.

DMF's biologists work diligently with their interstate and federal partners to assess the status of fish stocks and fine tune our management approaches to ensure you as anglers have access to these fish and the sport of saltwater fishing. Across many species, the hottest topic in management is now release mortality: taking care of the fish you release to ensure its survival. Our team has done some amazing research on cusk, haddock, and cod to identify the factors that might contribute to helping those fish survive. Our focus has now shifted to striped bass, an iconic sportfish that is prized by anglers throughout Massachusetts and the east coast.

After being at a high population level for decades, striped bass have recently taken a turn for the worse, with five consecutive years of poor spawning success in the Chesapeake Bay. Despite the poor spawning, fishing for larger bass in Massachusetts remains good; so good that scientists estimate that more adult striped bass are currently killed by catch-and release fishing than are harvested and taken home. In response to this emerging issue, DMF started a large-scale research project. Enlisting the help of citizen scientists, our team of dedicated biologists is zeroing in on what anglers can do to improve post-release survival of stripers, including using fewer treble hooks on lures and limiting handling time, especially during the warmer months. With striped bass in danger of a collapse, the onus is on all of us as recreational anglers to take care of these fish. Stripers need our help and conservation will be critical to the well-being of the population and the fishery that it supports. Inside this guide you will find more information about DMF's efforts and research. Please take the time to learn what we are doing and consider participating as a citizen scientist.

To all our anglers, we wish you calm seas, tight lines, and great days on the water with friends and family. Cheers!

Daniel) M. Gerran





Commonwealth of Massachusetts

Maura T. Healey Governor

Kimberley Driscoll Lieutenant Governor

Executive Office of Energy and Environmental Affairs

Rebecca L. Tepper Secretary

Department of Fish and Game

Thomas K. O'Shea Commissioner

Division of Marine Fisheries

Daniel J. McKiernan Director



Marine Fisheries Advisory Commission

Raymond W. Kane Jr. - Chatham *Chairman*

Kalil Boghdan - Hamilton Tim Brady – Plymouth William Doyle - Plymouth Michael Pierdinock - Plymouth Bill Amaru - Orleans Shelley Edmundson - Tisbury Arthur Sawyer - Gloucester Louis Williams - Salem



Marine Recreational Fisheries Development Panel

Kevin Blinkoff – Bourne *Chairman*

Kalil Boghdan - Hamilton Patrick Paquette - Hyannis Mike Moss - Sutton Michael Pierdinock - Plymouth

For more information see our website mass.gov/marinefisheries



BUILT TO RESPOND

Priority service for members

Unlimited towing with no distance or dollar limits in your home area

Are you a member?

Offshore coverage

100% tow coverage to repair facility on all covered vessels

TOW

seatow.com

General Information

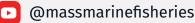
The Division of Marine Fisheries The Department of Fish and Game's Division of Marine Fisheries is responsible for the manage-

The Department of Fish and Game's Division of Marine Fisheries is responsible for the management of the Commonwealth's living marine resources. The Division promotes and develops commercial and recreational fisheries through research, technical assistance, and the collection of statistics. Biologists are assigned to regions of the state and interact with many federal, interstate, state, and local management agencies as well as local fishing groups. For further information, contact your local Recreational Fisheries Biologist.

Find Us Online and on Social Media

f @MAMarineFisheries @ @massmarinefisheries

@MassDMF





mass.gov/marinefisheries | marine.fish@mass.gov

Recreational Fisheries Program Biologists

South Shore Office:

836 South Rodney French Boulevard New Bedford, MA 02744 (508) 990-2860

John Boardman South Shore/South Coast john.boardman@mass.gov

Annisquam River Marine Fisheries Station:

30 Emerson Avenue Gloucester, MA 01930 (978) 282-0308

Matt Ayer North Shore/Metro Boston matt.ayer@mass.gov



Office of Law Enforcement

Environmental Police Officers are responsible for enforcing Massachusetts fish and game laws including the commercial and recreational harvest of living marine resources. In addition, they also enforce the Commonwealth's boating and recreational vehicle laws and regulations. Fishing violations can be reported to the following number:

Toll-Free Number: 1-800-632-8075

NON-DISCRIMINATION STATEMENT

The Massachusetts Division of Marine Fisheries prohibits discrimination on the basis of race, color, age, gender, ethnicity, sexual orientation, gender identity or expression, religion, creed, ancestry, national origin, limited English proficiency, disability, veteran's status, or background. If you believe you have been discriminated against in a program or activity or need more information, contact Melixza G. Esenyie, ADA and Diversity Manager, Executive Office of Energy and Environmental Affairs, 100 Cambridge Street, Boston MA 02114, Melixza.Esenyie2@mass.gov, (617) 872-3270.



Williamstown, MA | Birmingham, AL

About This Guide

This high-quality guide is offered to you by the Massachusetts Division of Marine Fisheries through its unique partnership with J.F. Griffin Publishing, LLC.

The revenue generated through ad sales significantly lowers production costs and generates savings. These savings translate into additional funds for other important agency programs.

If you have any feedback or are interested in advertising, please contact us at 413.884.1001 or at www.JFGriffin.com

Graphic Design: Jon Gulley, Dane Fay, Evelyn Haddad, and Chris Sobolowski



This guide is also available online at

eRegulations.com

Please Immediately Report Sightings of Entangled Marine Animals

Call 1-800-900-3622 (Provincetown Center for Coastal Studies in MA, NH, and RI) or 1-877-775-6622 (NOAA).

Sightings can also be reported to the Coast Guard on Channel 16.











Servicing Rhode Island and Massachusetts with the healthiest bait products for over 40 years.

<u>Saltwater Baits</u>

Sea Worms, Live Eels, Squid, Mackerel, Herring, Green Crabs, Pogies, Clams (Gallons, Pints,

Freshwater Baits

Healthiest Shiners, Nightcrawlers

Weekly Deliveries of Frozen Bait and Live Bait that will stay alive.

Not a priority with your current bait supplier? 508-587-Let us show you what exceptional service truly is! 519 Crescent St, Brockton, MA

www.JJBait.com



All Season Cargo Protection

- Sleek, low profile design
- Lockable to protect cargo-cover seals on all four sides
- Custom fit for all popular truck models







LOCATIONS: 477 Westbrook St., S. Portland, ME (207) 799-7800 512 Amherst St., Nashua, NH (603) 882-8868 1139 N. Montello St., Brockton, MA (508) 588-1018 100 Broadway, Route 1N, Saugus, MA (781) 233-3900 1271 Main St., Tewksbury, MA (978) 851-9024



Bring this ad into any Yankee Custom store and receive a FREE TRAILSEAL® Tailgate Gasket with the purchase of an ACCESS® Roll-Up Cover!



WWW.YANKEECUSTOMTRUCK.COM

Get Your 2024 Saltwater Fishing Permit Today!

Love to fish?

If you're 16 or older, you need a recreational saltwater fishing permit in Massachusetts. Whether you print your permit or have it stored on your mobile device, you must always have a version of your current fishing permit with you when saltwater fishing in Massachusetts. The process for getting your permit is the same for new, returning, and 60+ anglers. Permits expire each year on December 31.

Who Needs a Permit?

All anglers age 16 or older that wish to engage in the recreational activity of finfishing, with the following exceptions:

- Anglers who regardless of their age otherwise meet the definition of a disabled person in M.G.L. c. 19C
- Anglers fishing on permitted for-hire vessels (charter/head boat)

Permit Fee

- The fee for an individual angler (resident or non-resident) is \$10
- Although there is no fee to anglers 60 years and older, you must still get a permit

Reciprocity

Massachusetts has reciprocity agreements with:

- New Hampshire: MA to NH and NH to MA
- Rhode Island: MA to RI and RI to MA
- Connecticut: MA to CT and CT to MA
- Maine: MA to ME only

These agreements allow MA recreational saltwater permit holders to recreationally fish in NH, RI, CT, and ME. Read each agreement for specific details. Be aware that regulations vary from state to state.

How to Get Your 2024 Massachusetts Recreational Saltwater Fishing Permit:

You can get your Massachusetts recreational saltwater fishing permit online, by mail, or in person. Here's how:

Online

You can buy your saltwater fishing permit online at massfishhunt.mass.gov. MassFishHunt will walk you through getting your permit. Online permits will include a small additional administrative fee.

By Mail

Visit our Recreational Saltwater Fishing Permit webpage at mass.gov/marinefisheries and download and print the paper application for recreational saltwater fishing permits.

In Person

You can get your permit in person at our Gloucester or New Bedford offices. Those offices are open from 9 a.m.-3 p.m. Monday through Friday and only accept checks or money orders.

Permits can also be bought at one of our approved vendor locations. Visit mass.gov/ info-details/massfishhunt-license-agent-map to find a location near you.

Gloucester Office

30 Emerson Avenue, Gloucester, MA 01930 (978) 282-0308

New Bedford Office

836 S Rodney French Blvd, New Bedford, MA 02744 (508) 990-2860

For questions, please email:

marine.fish@mass.gov or call one of our offices.

Your Permit Dollars at Work

Saltwater Fishing Days:

May 12 & June 16
*No Permit Needed!

Recreational saltwater permit fees are dedicated to improving your angling experience. Here are a few of the ways:

Public Access

- Develops and maintains large fishing piers
- Funds small projects improving or repairing existing access sites
- Funds the deployment of dedicated recreational artificial reefs

Angler Education

- Provides free clinics for young anglers
- Develops online resources for classroom educators

Improved Recreational Catch Data

 Increases the sample size for the Marine Recreational Information Program's Access Point Angler Intercept Survey

Research and Conservation

- River herring population management and restoration work
- Striped bass migratory patterns and genetics

Learn more about how to get your 2024 saltwater recreational fishing permit at mass.gov/ how-to/get-a-recreationalsaltwater-fishing-permit



Recreational Saltwater Fishing Regulations

Regulations listed below are subject to change during the 2024 season. Check our website for current regulations at mass.gov/saltwater-regulations

SPECIES	SIZE LIMIT	SEASON	POSSESSION LIMIT	
American eel (1)	Min: 9"	Year Round	25 fish	
American Shad (Merrimack and Connecticut Rivers)	No Limit	Year Round	3 fish	
American Shad (Other Waters)	No Limit	Year Round	Prohibited. Catch and release only.	
Black Sea Bass (2,6)	See mass.gov/sal	twater-regulations		
Bluefish	No Limit	Year Round	3 fish (shore & private) 5 fish (for-hire)	
Cod* (3,4) (Gulf of Maine)	See mass.gov/sal	twater-regulations		
Cod (3,4) (Southern New England)	See mass.gov/sal	twater-regulations		
Dab (plaice) (3,4)	Min: 14"	Year Round	No Limit	
Grey Sole (3,4)	Min: 14"	Year Round	No Limit	
Haddock* (3,4) (Gulf of Maine)	See mass.gov/sal	twater-regulations		
Haddock (3) (Southern New England)	Min: 18"	Year Round	No Limit	
Halibut (3,4)	Min: 41"	Year Round	1 fish	
Mackerel (5)	No Limit	Year Round	20 fish	
Monkfish (3,4)	No Limit	Year Round	No Limit	
Ocean Pout (3,4)	No Limit	Closed	Prohibited	
Pollock (3,4)	No Limit	Year Round	No Limit	
Redfish (3,4)	No Limit	Year Round	No Limit	
River Herring	No Limit	Closed	Prohibited	
Scup (Private Vessel)	See mass.gov/sal	twater-regulations		
Scup (Shore Based)	See mass.gov/sal	twater-regulations		
Scup (For Hire)	See mass.gov/sal	twater-regulations		
Smelt	No Limit	Jan 1 - Mar 14	50 fish	
		Jun 16 - Dec 31	50 fish	
Summer Flounder (Fluke)	See mass.gov/sal	twater-regulations		
Spiny Dogfish	No Limit	Year Round	No Limit	
Striped Bass (7)		twater-regulations		
Tautog (8)	Min: 16"	Apr 1 - May 31	3 fish	
	Only one fish may exceed 21"	Jun 1 - Jul 31	1 fish	
		Aug 1 - Oct 14	3 fish	
		Oct 15 - Dec 31	5 fish	
Weakfish	Min: 16"	Year Round	1 fish	
White Perch	Min: 8"	Year Round	25 fish	
Windowpane Flounder	No Limit	Closed	Prohibited	
Winter Flounder (Gulf of Maine)	Min: 12"	Year Round	8 fish	
Winter Flounder (Southern New England)	Min: 12"	Mar 1 - Dec 31 2 fish		
Wolffish	No Limit	Closed	Prohibited	
Yellowtail Flounder	Min: 13"	Year Round	No Limit	





* Regulatory limits may be subject to change for May 1, 2024

Notes:

Gulf of Maine refers to all waters north of Cape Cod, including Cape Cod Bay, and those waters east of Cape Cod that are north of 42°00'N latitude.

Southern New England refers to all waters south and west of Cape Cod, including Nantucket Sound, Vineyard Sound, Buzzards Bay and Mount Hope Bay, and all waters east of Cape Cod that are south of 42°00'N latitude including Nauset Harbor and Pleasant Bay.

Tunas, billfish, and swordfish are managed by NOAA's Highly Migratory Species Office. Please consult NOAA Fisheries for permitting requirements and regulations.

1) Subject to regulation by the Division and the municipality. Please consult municipal regulations.

2) Black sea bass are measured from the tip of the snout or jaw (mouth closed) to the farthest extremity of the tail, not including the tail filament.

3) Federal rules apply beyond state waters. Consult NOAA Fisheries for regulations.

4) It is unlawful to fish with hook and line gear in the Winter Cod Conservation Closure from November 15 through January 31. It is unlawful to take cod from the Spring Cod Conservation Closure from April 16 through July 21. See maps in 322 CMR 8.07 for more details.

5) The mackerel limit applies as a daily per angler harvest limit and a per angler possession limit while fishing. It does not apply to holding mackerel in a freezer, fish car, holding car, or shore-based bait well.

6) Black sea bass and scup may be filleted but not skinned while at-sea. No more than two fillets per allowed fish may be possessed.

7) Striped bass are measured from the tip of the snout or jaw (mouth closed) to the farthest extremity of the tail. The discard of dead legal sized striped bass is unlawful. The practice of high-grading, whereby legal sized striped bass are released in favor of larger fish caught subsequently is unlawful. Accordingly, it is also unlawful to keep a striped bass alive in water by attaching a line or chain to the fish (stringer), or placing it in a live well or holding car. Striped bass must be kept whole, meaning the head, tail, and body remain intact. Only evisceration is allowed. Permitted for-hire vessels may fillet striped bass for their customers. All recreational anglers are required to use inline circle hooks when fishing for striped bass with whole or cut natural baits, except when fishing with a natural bait attached to an artificial lure (e.g., tube and worm). The use of non-lethal devices to remove striped bass from the water is required; gaffing striped bass is prohibited.

8) When the tautog fishery is open, private anglers are subject to 10-fish maximum tautog limit for the vessel. The most restrictive limit of the per angler bag limit or per vessel maximum limit applies. During any open season an angler may retain, possess, and land one trophy fish exceeding the 21" maximum size per calendar day.

Possession prohibited outside of date ranges listed above.

Have You Fished Today? Here's What You Could Be Catching!



Massachusetts Recreational Saltwater Guide

8



ATTENTION ANGLERS: REWARD

Acoustic Tagging Research

DMF is conducting multiple tagging studies to investigate the movements of striped bass, Atlantic cod, and winter flounder. Fish have been both internally and externally tagged with acoustic transmitters.







Acoustic transmitter




Acoustically tagged striped bass

If you recapture a tagged fish (with DMF on the tag): Record the: date caught, location, length, weight, and tag number.

If the fish is being harvested, retain the internal tag.

To claim your reward contact: MA Division of Marine Fisheries Bill Hoffman (978) 491-6248 bill.hoffman@mass.gov

Striped Bass



What's Next For Striped Bass in Massachusetts?

The Massachusetts Division of Marine Fisheries adopted new regulations for the recreational striped bass fishery in 2023. This January, the ASMFC Striped Bass Management Board is expected to take final action to select management measures for 2024 to reduce fishing mortality.

Visit our website at mass.gov/marinefisheries for the latest news, updates, and regulations for striped bass in Massachusetts.

Why did DMF change striped bass regulations in 2023?

In 2023, the Atlantic States Marine Fisheries Commission (ASMFC) Striped Bass Management Board voted to reduce the slot size to help protect the mature breeders of the important 2015 year-class who will help rebuild the striped bass stock.

Why are we trying to protect the 2015 year-class?

The 2015 year-class is one of the few large year-classes that has been produced in the past 20 years. That's why it's so important to the future of striped bass!

What happens after 2023?

The ASMFC Striped Bass Board voted to initiate an Addendum to the management plan for 2024 that will investigate a range of options to reduce mortality so that the stock can stay on track to rebuild by 2029. The Board approved Draft Addendum II for public comment at their October meeting and public hearings were held in Massachusetts in December of 2023.

A New Slot Limit to Protect the 2015 Year-Class

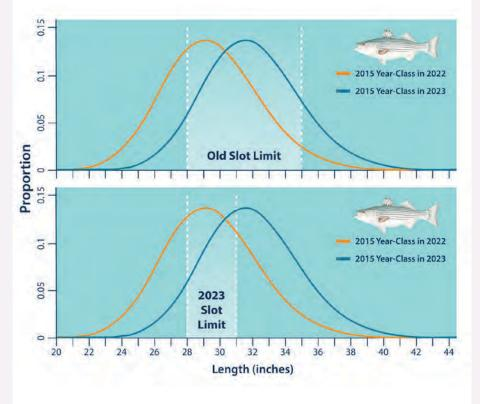
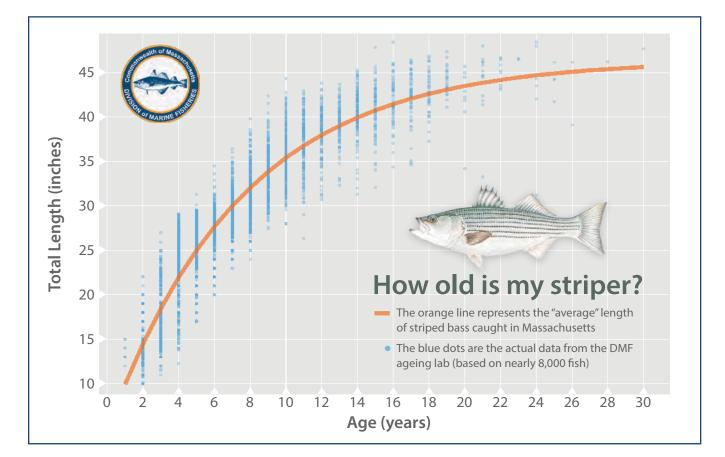


Figure: Comparison of the old slot (28" to <35") to the 2023 slot (28" to <31")



Learn more at mass.gov/striped-bass-faq

Our FAQ addresses common questions about the actions taken by the ASMFC Striped Bass Management Board, why they were taken, and what will happen as a result. Visit the FAQ for more information and future updates.





Make Hunting & Fishing Dreams Come True!

Hunt of a Lifetime is a nonprofit organization that grants hunting and fishing dreams to children, age 21 and under, who have been diagnosed with life threatening illnesses.



If you are interested in helping a child live their dream, please contact us for more information.

Toll Free 814.572.4387 HuntofaLifetime.org



Live, Freeh & Frozen Baft Rods, Reels & Lures Fly Fishing Gear Shellfishing Gear Waders Hip & Knee Boots Ice Fishing Gear Fishing Licenses

508:775-3096 149 West Main Street, Hyannis, MA Also visit our seasonal location May-October: 812 Main Street, Osterville, MA Look for the Fisherman in the red boat! www.SportsPort.us

WANTED

Boaters to Report Sea Turtle Sightings



Report online or by phone at seaturtlesightings.org 1-888-SEA-TURT (1-888-732-8878)

Know How To Handle Your Fish — Both on the Line and Off

Have a fair fight

Use the right tackle for the size and species of fish you're trying to catch and stay focused when reeling in fish to reduce longer fight times.

Stay wet

Handle your fish with wet hands. Using a dry cloth or gloves can remove both slime and scales, both needed for the fish's health!

Support the fish

Support the full body weight of the fish when lifting a fish from the water. Don't ever grab a fish by the gills or eyes and never hold the fish up by only its jaw.

Circle Hooks

Did you know...

- Recreational anglers in Massachusetts catch and release millions of fish each year!
- Sometimes fish die from their hook wounds after they are released back into the ocean.
- Circle hooks can help lower the number of these deaths by 50%!

Using Circle Hooks



When using **live bait**, turn the hook through soft flesh or bridle the bait to the hook.

For **cut-bait**, rotate the piece completely onto the hook to ensure it doesn't fall off.

When the fish takes the bait, **be patient and don't set the hook**.

Calmly reel the line tight and the **hook will do all the work**.

Get that hook out

Remove the hook quickly. Use a dehooker if you can keep the fish in the water, or pliers for stubborn hooks. Simply cut the line close to the hook if it is deep in the mouth or gut.

Reduce time out of the water

Be quick! Get that photo or measurement and get that fish back in the water. The longer the fish stays out of the water, the greater the chance of mortality.

Don't just toss it back

Release your catch head-first. If necessary, hold onto the fish and move it back and forth in the water to increase flow of oxygen-rich water over its gills before letting it go.





J-Hook

Why don't circle hooks snag? Circle hooks are designed so that the point is turned back towards the shank at a 90° angle. This causes the hook to catch on the lip or mouth instead of the gut or gills.



Offset Hook

Circle Hook

Avoid offset hooks Offset hooks are NOT true circle hooks! The offset shape makes it easy to "foulhook" a fish.

<u> Citizen Science</u>



STRIPED BASS CITIZEN SCIENCE PROJECT



Join the Team!

SIGN UP!

Open to anglers in all states!

GO FISHING

Collect data while you fish

EXPLORE DATA

Check out what's been reported

WIN PRIZES!

Submit reports to enter our raffles!



Learn more at mass.gov/striper

About the Project

Due to regulations and conservation-minded anglers, most striped bass are released back to the water after they are caught. Even though most of these fish survive, recreational releases still account for the largest source of mortality for striped bass. We're conducting research to determine what influences the survival of striped bass after they are released.

We launched the Striped Bass Citizen Science Project in 2023 and are asking volunteer anglers to collect information when they go striped bass fishing. We're using that data in our research to better understand why striped bass die after they are released.

Our Partners

This project is made possible by citizen scientists and our many wonderful partners who provide support and collaboration. Special thanks to the following:

- GotOne App
- Backcountry Hunters & Anglers
- On The Water
- Hogy Lures
- Salty Cape
- Costa Sunglasses
- American Saltwater Guides Association



trademark and

ECCEPTION OF CONTROL O

t only takes one light tackle hook-up for you to understand why they are called Steelhead.

Anglers from around the world will tell you that these underwater lightning bolts do more than steal your bait. By the time they have had their way with you,

they'll have stolen your heart and soul. Whether heading upstream for a fall feeding

frenzy or dropping back to Lake Ontario in the spring, these 5-10 lb. "chromers" will give you the freshwater fight that brings you back for more.

Let this be your year to experience the legendary waters of the Salmon River -- long regarded as one of North America's premier fishing destinations!

visitoswegocounty.com





Species Profile



American Eel

The American eel, a popular baitfish used by striped bass anglers, can be hard to appreciate at first glance. It's snakelike in how it looks and moves. It's a bit slimy and hard to handle. Despite appearances, the American eel is a truly remarkable fish with a life cycle like no other in our waters.

The only catadromous fish species in Massachusetts, this eel spends the majority of its long life (upwards of 20 years) in fresh or brackish water before it finally spawns in the ocean. With the ability to slither over wet patches of earth and grass, eels are widespread and can be found in almost every freshwater body in Massachusetts. They spend their freshwater cycle as opportunistic feeders, eating everything from small fish, frogs, insects, crustaceans, and dead organisms. They grow slowly as "yellow" eels until they finally reach maturity. At this point they transform into "silver" eels ranging in length from 2 to 5 feet, and head downstream to the ocean to make the impressive migration to the Sargasso Sea, an area around the island of Bermuda. Once there, they spawn and their leaf-like leptocephalus larvae are carried along the Gulf Stream current back to the Atlantic coast of North America. During their journey they metamorphose into small, clear ribbon-shaped fish, known as glass-eels, that can move upstream in freshwater rivers and streams to begin the long process once more.





Serving Massachusetts' Sportsmen Since 1929 www.masportsmen.org



56 Bridge St. | Salem, MA

www.JWMarineService.com

Approximately one-half of all saltwater recreational fishing trips take place from shore.

Unfortunately, this highly popular method of fishing is being threatened by the rapidly accelerating loss of public access to coastal waters. Much of this loss is the direct result of acquisition and development of coastal properties by private parties who then post their holdings against public access. In Massachusetts, colonial law granted private ownership to the intertidal zone (the wet sand), but reserved the public rights of fishing, fowling, and navigation. Although the public rights were reserved for certain uses of the intertidal zone, it is often not possible to enjoy those rights because access across private property to the intertidal zone was never reserved.

- Wareham River Fish Pier, Wareham
- Craven's Landing at Scortons Creek, Sandwich
- Popponesset Beach Shorefishing Area, Mashpee
- Parker's River Fishing Pier, Yarmouth
- Bass River Fishing Pier, Yarmouth (South Street)
- Bass River Fishing Pier, Yarmouth (High Bank Rd)
- Dogfish Bar, Aquinnah

To guarantee that the public has access to shore-based fishing opportunities, the Massachusetts Division of Marine Fisheries and the Department's Office of Fishing and Boating Access (FBA) with help from federal aid in Sport Fish Restoration funds and funds generated from the sale of recreational fishing permits, have made it a priority to find, acquire, and provide access by way of land acquisition of easements and/or tidal property.

Currently there are fourteen DMF properties and/or FBA properties or facilities providing anglers with access to shore fishing locations:

- Great Rock Bight Shorefishing Area, Chilmark
- Leland Beach, Edgartown
- Fore River Shorefishing Area, Quincy
- Broad Cove Shorefishing Area, Somerset
- Cashman Park Fishing Pier, Newburyport
- Oak Bluffs Fishing Pier, Martha's Vineyard
- Deer Island Fishing Pier, Boston

For a full listing of access sites, see pages 27-29.

Your Fishing Counts!

When you share information about your saltwater fishing trip, you play a key role in supporting sustainable fisheries.

In partnership with the Massachusetts Division of Marine Fisheries, NOAA Fisheries collects recreational fishing data through the **Marine Recreational Information Program**.

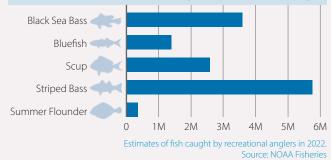
This state-regional-federal partnership develops, implements, and continually improves a national network of recreational fishing surveys to provide estimates of recreational catch and effort. The large-scale surveys provide one of the only sources of regionally consistent recreational catch and effort data and long-term trend information covering many species. **Your participation in the survey makes this possible, and is greatly appreciated**.

Learn more at: countmyfish.noaa.gov





What Massachusetts Anglers Are Catching



Questions? Contact Dave Martins • dave.martins@mass.gov • (508) 742-9729

LET'S GO SALTWATER FISHING!

This summer, children and their families can learn how to fish in one of our saltwater angler education programs.

Join us in our FREE saltwater fishing clinics to learn:

- Knot tying
- How to cast
- Catch and release tips
- Common saltwater species
- AND MUCH MORE!

FREE CLINICS!



Photo courtesy of Vania Arroyo for Boston Harbor Now

Can't come to a fishing clinic?

It's still easy to learn! All you need to get started is some simple gear and a little practice. Check out our Saltwater Fishing Field Guide and watch the partnering video tutorials to learn how to setup saltwater fishing gear, tie fishing knots, cast, and successfully catch and release your first fish!

Clinic dates and registration are available on our website: mass.gov/saltwater-angler-education



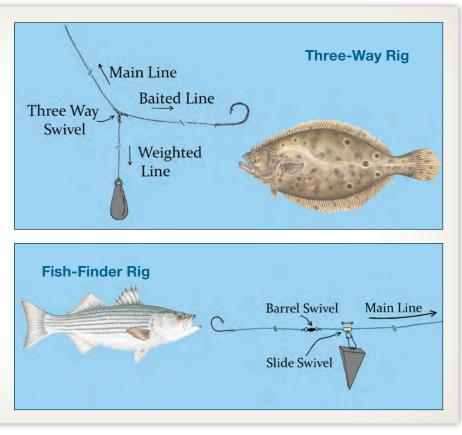


Common Rigs and Knots

Common Rigs Used for Bait Fishing

Three-Way Rig: Gets its name from using a three-way swivel and is useful for catching striped bass, tautog, winter flounder, and just about any other bottom-dwelling species. Various lengths (6-24 inches) can be used for the weighted leader which carries the bait down in the water column. The baited leader (12-36 inches) presents live or dead bait when stationary or drifting and can be used to slow-troll plugs or other lures.

Fish-Finder Rig: A simple rig to set-up and tie that can be used when fishing for multiple species from shore. This rig allows for large pieces of bait to be presented and allows for the fish to ingest the bait before setting the hook. The weight on the slide swivel holds the line down but allows for the bait to be dropped back to fish such as striped bass, fluke, and many others.

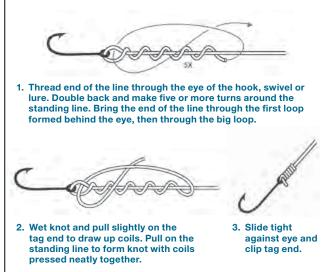


These and more fishing knots are available on waterproof plastic cards at **www.proknot.com**

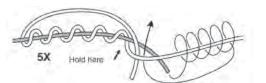
Improved Clinch Knot— Blood Knot—

The improved clinch knot has become one of the most popular knots for tying terminal tackle connections. It is quick and easy to tie and is strong and reliable.

The knot can be difficult to tie in lines in excess of 30 lb test. Five+ turns around the standing line is generally recommended, four can be used in heavy line. This knot is not recommended with braided lines.



Use this knot to join sections of leader or line together. It works best with line of approximately equal diameter.



1. Overlap ends of lines to be joined. Twist one around the other making 5 turns. Bring tag end back between the two lines. Repeat with other end, wrapping in opposite direction the same number of turns.





3. Pull tight and

clip ends

closely.

2. Slowly pull lines or leaders in opposite directions. Turns will wrap and gather. llustrations c 2011 John E Sherry

State Records

Massachusetts Saltwater Fish Records

SPECIES	WEIGHT	LOCATION	DATE	ANGLER
Albacore	65 lb. 6 oz.	Atlantis Canyon	10/4/20	Sean Ready
Bigeye Tuna	319 lb. 5 oz.	Welker Canyon	8/11/18	Daniel Bliss
Black Sea Bass	8 lb. 15 oz.	Buzzards Bay	5/12/07	Aaron Costa
Bluefish	27 lb. 4 oz.	Graves Light	9/11/82	Louis Gordon
Bluefin Tuna	1228 lb.	Cape Cod Bay	9/23/84	Marlene Goldstein
Blue Marlin	873 lb.	Canyons	8/21/15	Dr. Ralph DeLaTorre
Blue Shark	458 lb. 2 oz.	Jeffreys Ledge	8/9/11	Ethan Lynch
Bonito	13 lb. 8 oz.	New Bedford Dike	9/23/02	Eddie Gomez
Cod	92 lb.	Jeffreys Ledge	7/5/87	Robert Radzik
Coho Salmon	18 lb. 8 oz.	North River	1/21/86	James Lewis
Cusk	34 lb. 4 oz.	Stellwagen Bank	7/15/90	Gabe Silvestrone
Dolphinfish	61 lb. 3 oz.	Veatch Canyon	8/8/09	Ty Warren
False Albacore	19 lb. 5 oz.	Edgartown	9/27/90	Donald MacGillivray
Fluke	21 lb. 8 oz.	Nomans Island	9/25/80	Joseph Czapiga
Haddock	20 lb.	Stellwagen Bank	1972	Don Rehnstrom
	20 lb.	Boston Lightship	8/3/74	Joseph Gelsomini
Halibut	321 lb.	Massachusetts Bay	7/21/65	Norman Cournoyer
King Mackerel	9 lb. 9 oz.	Hedge Fence	10/13/18	Zak Potter
Mackerel	3 lb. 8 oz.	Hampton Shoal	10/9/94	Steve Ostrander
Mako Shark	1324 lb.	Massachusetts Bay	7/27/99	Kevin Scola
Pollock	48 lb. 2 oz.	Cashes Ledge	9/14/92	Sal Mocerino
Porbeagle	495 lb.	Offshore	7/22/11	Jesse Siegel
Scup	5 lb. 14 oz.	Nomans Island	10/17/83	Robert Pimental
Spanish Mackerel	8 lb.	Vineyard Sound	10/8/11	Joe Canha
Striped Bass	73 lb.	Quicks Hole	1913	Charles Church
	73 lb.	Sow and Pigs	1967	Charles Cinto
	73 lb.	Nauset Beach	11/3/81	Anton Stetzko
Swordfish	646 lb.	Nomans Island	1972	Albert Little
Tautog	22 lb. 9 oz.	Gay Head	6/29/78	Michael Horsely
Thresher	630 lb.	Offshore	7/23/11	Timothy Delude
Wahoo	182 lb. 12 oz.	Offshore	2016	Derek Wittkamper
Weakfish	18 lb. 12 oz.	Buzzards Bay	8/19/84	George Mahoney
White Marlin	131 lb.	Nantucket	7/30/82	Ted Nfatzger
Winter Flounder	8 lb. 2 oz.	Georges Bank	7/12/96	Tom Hillebrand
Wolffish	55 lb.	Cape Cod Bay	6/19/00	Andrew Glovsky
Yellowfin Tuna	187 lb.	Nantucket	8/5/90	Mark Boujoukos

How to Measure Your Catch



For Massachusetts marine waters, minimum fish sizes are measured as **total length**. This is the greatest straight line length (not curved over the body) in inches as measured on a fish with its mouth closed from the anterior tip of the jaw or snout to the farthest extremity of the tail. Fish should be firmly grasped with both hands for proper measuring. Care should be taken so that the head of the fish firmly contacts the zero mark on rulers and tapes simultaneously with the tail extremity.


Exceptions:




Tunas are measured using curved fork length. This is in a line, tracing the contour of the body from the tip of the upper jaw to the fork of the tail.



Sharks are measured from the tip of the snout to the fork of the tail.



Swordfish, sailfish and marlin are measured from the tip of the lower jaw to the tail fork.



Black sea bass are measured from the tip of the snout or jaw (mouth closed) to the farthest extremity of the tail, not including the tail filament.

Massachusetts Recreational Saltwater Guide

<u>Saltwater Fishing Derby</u>



Angler Armindo Ramos holds up his derby winning scup.

Divisions: The saltwater fishing derby is divided into three major divisions—Inshore, Groundfish, and Large Pelagic.

Each division features:

- A Weigh-In category and a Catch and Release category (unless otherwise noted),
- Adult Awards given to the top Male and Female for each species in the Weigh-In category,
- Junior Awards given to anglers age 15 and under, and
- Pins given to ALL eligible entries collected during the Derby. (Anglers may submit multiple entries, but will receive only one pin per species per year for their qualifying catch.)

Weigh-In Derby: Fish being entered in the weigh-in portion of the Derby should be brought to one of our many certified weigh stations scattered along the coast for verification.

Catch and Release Derby: Fish being entered in the catch and release portion should be measured to the nearest half inch; a clear photo taken of both the measuring device and the fish, indicating total or fork length, is needed for verification.

Entry forms and photos: Derby entry forms are available on our website and at most bait and tackle shops. Derby entry forms and photos should be sent to the address provided below, attn. John Boardman. Photos can also be shared with the Massachusetts Division of Marine Fisheries using Facebook, Twitter, and Instagram by tagging: **#MAsaltwaterderby**

Website: Full derby rules, downloadable entry forms, official Derby weigh station locations, and leader boards can be found on our website: **www.mass.gov/saltwater-fishing-derby**

Time Frame: The Derby runs January 1 through November 30.

Mailing Address:

Massachusetts Division of Marine Fisheries 836 S. Rodney French Blvd. New Bedford, MA 02744 john.boardman@mass.gov

Inshore Derby

SPECIES	WEIGH-IN	(LB.)	CATCH AND RELEASE (IN.)		
	ADULT	ADULT JUNIOR		JUNIOR	
Atlantic Bonito	5	4	24	22	
Atlantic Mackerel	2	1	16	15	
Black Sea Bass	4	2	20	15	
Bluefish	12	6	32	26	
Dolphinfish	15	5	30	24	
False Albacore	10	7	25	23	
Fluke	7	3	22	18	
King Mackerel	6	4	30	28	
Scup	2	1	15	12	
Spanish Mackerel	4	3	24	22	
Striped Bass	NA	NA	40	32	
Tautog	8	4	20	18	
Weakfish	8	4	22	18	
Winter Flounder	3	2	17	14	

Groundfish Derby*

SPECIES	WEIGH-IN (LB.)	CATCH AND RELEASE (IN.)
Atlantic Cod	30	30
Atlantic Halibut	50	50
Cusk	20	25
Haddock	5	20
Pollock	12	30

Large Pelagic Derby*

SPECIES	WEIGH-IN (LB.)	CATCH AND RELEASE (IN.)
Albacore	30	30
Atlantic Sailfish	40	63
Bigeye Tuna	100	30
Blue Marlin	350	99
Blue Shark	300	60
Bluefin Tuna	100	30
Porbeagle Shark	150	60
Shortfin Mako	250	60
Swordfish	150	55
Thresher Shark	200	65
Wahoo	30	40
White Marlin	60	66
Yellowfin Tuna	50	30

* Junior entries in this category must meet the listed criteria

Prizes and Recognition

In addition to the pin, winners will receive a plaque and certificate commemorating their catch at our annual awards celebration.

- Ceremony takes place during the New England Boat and RV Show
 FREE entry to the New England Boat and RV Show for the winning angler and their guest(s)
- Entry to a private Mass DMF, family-friendly reception directly following the ceremony

2023 Catch and Release Derby Winners

SPECIES	DIVISION	LENGTH (INCHES)	ANGLER
Black Sea Bass	Adult	21.5"	Anthony Lopopolo
	Adult	21.5"	David Brown
	Junior	19"	Joseph M. Sena II
Bluefish	Adult	39"	Mike Pieropan
	Junior	36"	Gerhardt Hoover
Blue Shark	Junior	76"	Nora Connaughton
Bluefin Tuna	Junior	82"	John Clark
Bonito	Adult	29"	Brian Majczak
False Albacore	Adult	29.5"	Sam Brandt
	Junior	27"	John Clark
Porbeagle Shark	Junior	108"	Lola Crisp
Sailfish	Junior	74"	Lola Crisp
Scup	Adult	16.5"	Armindo Ramos
	Junior	14.5"	Elliot Blaylock
Striped Bass	Adult	47"	Frank Mazzulli
	Adult	47"	Graham Stephens
	Junior	45"	Andrew Drake
Tautog	Adult	22.5"	Tom Moynihan
	Junior	23"	Lola Crisp
Weakfish	Adult	25.5"	Tom Moynihan

Special awards are also given to the two anglers (adult and junior) who have the most Derby-winning fish: Weigh-in and Catch and Release, or combined. Awards for "Top Shop" (the tackle shop that weighs in the most derby eligible fish) and "Skillful Skipper" (any for-hire captain that submits at least three winning entries) receive free advertising in the following year's saltwater guide.

2023 Derby Winners

SPECIES	DIVISION	WEIGHT	ANGLER
Atlantic Mackerel	Junior	2 lbs 5 oz	Lola Crisp
Big Eye Tuna	Men	137 lbs	Donald Gaiter
	Junior	202 lbs	John Clark
Black Sea Bass	Junior	4 lbs 11 oz	Lola Crisp
Bluefin Tuna	Junior	376 lbs 3oz	Lola Crisp
Bluefish	Men	12 lbs 15 oz	Steve Hamblin
	Women	13 lbs 8 oz	Amy Vickers
	Junior	13 lbs 8 oz	Thomas Merlan
Bonito	Men	11 lbs 8 oz	Luke Hage
False Albacore	Men	19 lbs 3 oz	Bill Potter
	Junior	14 lbs 2 oz	James Chatti
Fluke	Men	13 lbs 8 oz	Curtis Briggi
	Junior	5 lbs 15 oz	Bryce Calvano
Mahi	Junior	16 lbs 2 oz	John Clark
Scup	Men	2 lbs 8 oz	Daniel Smith
	Junior	2 lbs 10 oz	Lola Crisp
Tautog	Men	12 lbs 3 oz	Jeff Gray
	Junior	5 lbs 13 oz	Lola Crisp
Yellowfin Tuna	Men	97 lbs	Robert Sergi Jr.
	Junior	134 lbs 2 oz	Lola Crisp

2023 Anglers of the Year

DIVISION	ANGLER
Adult	Tom Moynihan
Junior	Lola Crisp

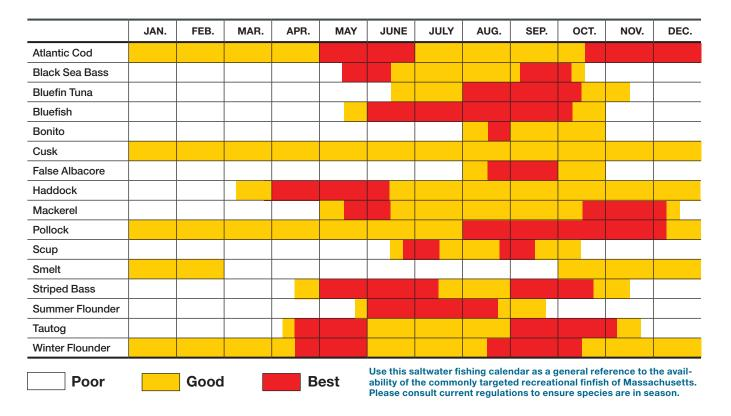


Junior angler James Chatti caught the heaviest false albacore.



Junior angler Andrew Drake reeled in a 45-inch striped bass!

<u> – Saltwater Fish Availability Calendar</u>



Prohibitions

Snagging, snatching of anadromous fish: including shad, smelt, white perch, striped bass, trout, and salmon, but excluding alewives or blueback herring.

The taking of striped bass by any means other than hook-and-line.

To "high-grade" striped bass, i.e. the discard of dead, legal size striped bass.

To retain live striped bass in the water by attaching to a stringer or placing in a live well or holding car. The taking of billfish using gear other than a rod and reel.

The taking of Atlantic salmon, sturgeon, all marine mammals, all sea turtles, and the diamond back terrapin from Massachusetts waters.

For anyone, except the owner, to handle, destroy, or molest any lobster or crab pot or other fishing gear, including any gear swept up on the shore, beaches or flats whether public or private, or to take fish there from. To sell, barter, or exchange fish or shellfish without a commercial permit.

For any recreational fisherman to use any type of hook other than a circle hook when fishing for striped bass with bait: any marine or aquatic organism, live or dead, whole or parts thereof. This shall not apply to any artificial lure.

2023 Top Shop Award

At the conclusion of the fishing derby each year, a Top Shop award is given to the bait and tackle shop that weighs in the most derby eligible fish. The Skillful Skipper award is also given to those captains that have entered three or more winning fish caught from his or her boat.



<u>Commonly Caught Species</u>



Striped Bass


Striped bass is our most sought-after species, providing great sport through catch and release fishing and great eating when you catch a "keeper". Striped bass is one of the largest fish available to the near-shore angler. Fish range from 1 pound to over 60 pounds.

Location: Whole coast surf, inshore bars, reefs, tide-rips, bays, and estuaries.

Baits and Lures: Seaworms, eels, squid, herring; jigs, plugs, spinners, spoons.

Season: Mid April-October

Methods and Tackle: Casting from shore, boat-trolling; light to heavy tackle.



Bluefish


Bluefish are usually ravenous and will strike at just about anything you give them. Watch out for those teeth! They average around 3-7 pounds along the coast and tend to be larger just offshore in the rips. The juveniles, referred to as "snappers," can be found in the estuaries and are fun to catch with light tackle. In all cases, they put up an excellent fight all the way to your boat or shore.

Location: Whole coast surf, inshore bars, tide rips, bays, and estuaries.

Season: June-mid October

Baits and Lures: All small bait fish, jigs, spoons, plugs, spinners, flies.

Methods and Tackle: Casting from shore or boat (you may want to use a wire leader) with spin and fly fishing gear, trolling.



Black Sea Bass

The migratory black sea bass is a tasty fish arriving in our near shore waters in the late spring. These fish also have a peculiar life cycle—the majority begin life as females and then change to males at around three years of age.

Location: South side of Cape Cod, Buzzards Bay to Rhode Island border and a few are found in Cape Cod Bay. Fish for them around bottom structure such as reefs. rocks. and wrecks. Season: May-September Baits and Lures: Cut squid,

clams, green crabs. Methods and Tackle: Bottom fish

from a boat.

Scup

A party boat staple, scup are easy and fun to catch. Scup are very good eating though be careful of the many bones.

Location: South side of Cape Cod and along coast to Rhode Island

Season: May-October

Baits and Lures: Clams, strips of squid, seaworms.

Methods and Tackle: Light- to medium-weight tackle, drift-fishing, jetties, piers, bridges.



Tautog


"Tog", "white chin" and "black fish" are all common nicknames for this fish. Tautog are very slow growing compared to most fish and do not migrate far from where they originate but move inshore in the spring and offshore in the winter.

Location: Whole coast, rocky bottoms inshore, bays, harbors, jetties, breakwaters.

Season: April-November

Baits and Lures: Crabs, clams, all shellfish.

Methods and Tackle: Still-fishing from boat or shore, medium action spinning or conventional rod, 20-30 lb test line.



Weakfish (Squeteague)

The weakfish looks like a large trout and is found in Massachusetts waters during the summer months. Often found feeding alongside striped bass.

Location: Southern Massachusetts sandbars, deep water drop offs, channels, bays and estuaries

Season: Late June-September

Baits and Lures: Shrimp, seaworms, tinker mackerel, eels, strips of squid; artificial lures (bright plastic shrimp, worms, bucktails, tubes, jigs, sand eel imitations)

Methods and Tackle: Stillfishing, drifting, chumming, casting from shore or boat, trolling; light to medium tackle.

Commonly Caught Species



Winter Flounder

The winter flounder (black back) provides good fishing during the cold weather months. They are very accessible and provide the angler with thick fillets to take home.

Location: Whole coast, tidal streams, shallow bays, estuaries.

Baits and Lures: Sandworms, bloodworms, clams, strips of squid.

Season: May-February

bloodworms, clams, strips of squid Methods and Tackle: Chum

pot (crushed clams), still-fishing from boats, piers, jetties, bridges, breakwaters; light tackle





Summer Flounder (Fluke)

Fighting ability and fine flavor highlight this flatfish. The upper surface of the summer flounder head faces left. They also have prominent teeth to assist with their aggressive predatory behavior. Larger fluke are referred to as "doormats". Target sandy or muddy bottom along with fast moving rips that contain debris and bait fish.

Location: South side of Cape Cod, Islands, Cape Cod Bay, Buzzards Bay.

Season: May-September

Baits and Lures: Minnows, squid strips, clams, shrimp; spinners, jigs. Methods and Tackle: Drift-fishing, troll, chum, still fish, casting.



Mackerel

Mackerel are fast swimmers and voracious feeders, which offers the angler many options for catching them. They are also an important food fish for many other species of fish and marine mammals.

Location: Whole coast, deep water to shallow bays, beaches, jetties, canal, bridges.

Season: May-September

Baits and Lures: Small bait fish, crab, clams, seaworms, squid strips, iigs, spoons, flies.

Methods and Tackle: Trolling, jigging, casting from shore or boat: light tackle.

Tunas: Bluefin (top) and Yellowfin (below)

All the tunas are very swift swimmers, provide a thrilling and sometimes backbreaking fight and are literally hot blooded. The giant bluefin tuna is the biggest and most lucrative of the tunas in our waters and thus creates much competition amongst fishermen. Yellowfin are commonly caught in near offshore waters as are albacore.

Location: Offshore east of North Shore, Cape Cod Bay, East of Cape Cod, South of Islands, offshore in Canyons

Season: Late June-October

Baits and Lures: Bait fish used with chum slick; plastic squids, multi-squid rigs, daisy chains, jigs, artificial lures

Methods and Tackle: Trolling, chunk baits with chum; medium to heavy tackle





Sharpen your reflexes because these small tunas are fast and fun to catch. Watch for feeding schools where there will be jumpers. For a quick identification, look for dark bands running the length of the fish above the lateral line and a silvery belly.

Location: Southern Cape Cod and the Islands, rarely north of Cape Cod.

Season: Late July-October

Baits and Lures: Strip baits, squid, small jigs, spoons, plugs, flies.

Methods and Tackle: Spinning gear, bait casting, light boat rods, trolling, fly fishing.

False Albacore (Little Tunny)

False albacore are very similar to bonito - fast, fun and sometimes a bit tricky to catch. However, unlike bonito, they make poor table fare.

Location: Mostly warmer waters of the south side of Cape Cod and the Islands.

Season: Late July-October

Baits and Lures: Same as for bonito

Methods and Tackle: Same as for bonito



Cod

Cod are the deepwater treasures of Massachusetts.

Location: Whole coast, deepwater, inshore while water is cold.

Season: Year round.

Baits and Lures: Sea worms, clams, mackerel, strips of all fish, crabs, jigs.

Methods and Tackle: Bait-fishing from shore and boats, fishing from boats using medium to stiff boat rod, conventional reel and at least 50 lb. test line.



Haddock

Haddock is a member of the cod family and is a delicious fish for the dinner table. The black lateral line distinguishes it from the cod and pollock.

Location: Whole coast, cool waters, prefer depths of 140-450 ft., also prefers shell/sand, smooth rock, or gravel bottom.

Season: May-November

Baits and Lures: Seaworms, clams

Methods and Tackle: Still-fishing from a boat, medium action rod



Pollock

The pollock is more available to the angler than its codfish relative. These aggressive fighters offer the thrills of a bluefish and the flesh of a cod.

Location: Whole coast with more north of Plymouth. Inshore (breakwaters and other structures) and offshore depending on the water temperatures. Inshore, pollock tend to be smaller than those offshore.

Season: May-October with the best runs in May, October


Baits and Lures: Same as cod, plus metal lures with a strip of squid.

Methods and Tackle: Still-fishing, casting, trolling. For deep water use same set up as for cod. Lighter spinning gear can be used for inshore fishing.

Cusk

Like the cod, the cusk is a cool water fish and is found on hard, rough bottom habitat. Look for the continuous dorsal fin to assist with identification.

Location: Rocky ledges/hard bottom, moderately deep waters (more than 75 feet). Season: Year round Baits and Lures: Same as cod. Methods and Tackle: Same as cod.



Halibut

This is the largest of the Atlantic flatfishes, which if you do happen to hook one, can be very challenging to reel up from deep water.

Location: Whole coast, cool and deep waters, preferred bottom type is sand, gravel or clay not soft mud or rock.

Season: Year round

Baits and Lures: Seaworms, clams, strips of fish, sandlance, jigs. Methods and Tackle: Fishing from a boat with medium to stiff rod.



Wolffish (Ocean Catfish)

Wolfish are distinguished by their large size, pronounced molar and canine teeth, and the lack of ventral fins. They do not school and prefer hard bottom, not mud, in deep waters.

Location: Whole coast, deep water, incidental to cod fishing.

Possession Prohibited

Commonly Caught Species





Bainbow Smelt

Eye diameter

greater than snout length

No teeth

mouth

on roof of

No teeth on roof of mouth

This small anadromous fish is a seasonal favorite along the coast. They're accessible prior to the spawning runs up coastal streams during the late winter and early spring.

Location: Whole coast, estuaries, the mouths of coastal rivers, and within coastal rivers.

sand worms, grass shrimp, small local bait fish

Season: September-February

Methods and tackle: Ice fishing, shore fishing-keep bait moving slowly up and down within the school; light tackle, hand line.

Baits and Lures: Blood worms,

Sharks: Shortfin Mako (top) and Blue (bottom)

Blue and make sharks are common to our offshore waters and are sought after by recreational anglers. Makos are the more aggressive of the two fish and will put up an exciting fight. Venture with an experienced shark angler to prevent unexpected surprises and make sure you bleed and ice the shark flesh immediately. Anglers are encouraged to release sharks not intended for consumption.

Location: South of the Islands. East of Cape Cod, off North shore including Cape Cod Bay.

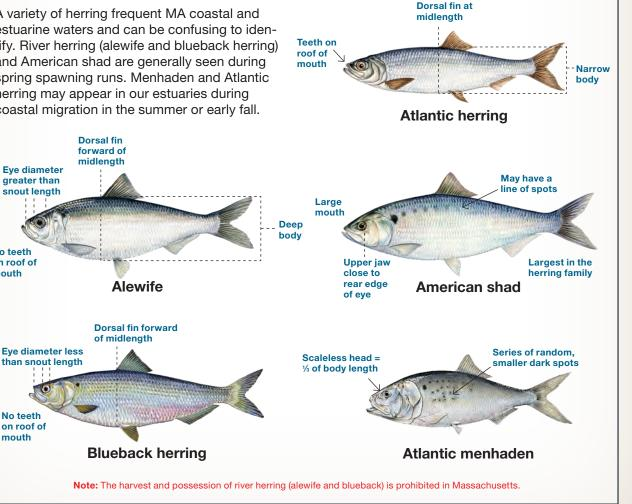
Season: June-October

Baits and Lures: Chumming and baited hooks (preferably oily fish)

Methods and Tackle: Trolling, drifting; medium to heavy tackle, wire leader.

Herring of Massachusetts

A variety of herring frequent MA coastal and estuarine waters and can be confusing to identify. River herring (alewife and blueback herring) and American shad are generally seen during spring spawning runs. Menhaden and Atlantic herring may appear in our estuaries during coastal migration in the summer or early fall.



Note:

Use of some ramps requires a fee or a parking sticker that may be purchased in advance. Some town parking facilities are limited to town residents only (RO) and noted where applicable. Fish and Game Office of Fishing and Boating Access (FBA) current facilities are italicized. * indicates a shore fishing area. For more information visit the FBA website at: http://www.mass.gov/eea/agencies/dfg/fba/

NORTH SHORE: Salisbury State Beach 3 • Paved All Amesbury Town Landing Merrimac St. (RO) • Paved All Newbury • Paved All Newbury Town Landing (RO) • Paved All Newburyport - Cashman Park • • Paved All Merri-Mar Yacht Basin • • Paved All Water Street • • Paved All Water Street • Paved All Ipswich - Town Landing, East Street • Paved All Essex 1 • Paved All Essex - Paved All Essex - Paved All Gloucester - Paved All Durfugin Landing • Paved All Corliss Landing • Paved All Corliss Landing • Paved All Durfugin Landi	LOCATION	JETTIES	PIERS	RAMP	SITE CONDITION	USABLE TIDE
State Beach 3 • Paved All Amesbury Town Landing Merrimac St. (RO) • Paved All Newbury . Paved All Newbury Town Landing (RO) • Paved All Newbury Town Landing (RO) • Paved All Mewburyport Cashman Park • • Paved All Mewbury Town Landing (RO) • Paved All Merri-Mar Yacht Basin • Paved All Merri-Mar Yacht Basin • • Paved All Water Street • Paved All Perley's Marina • Paved All Ipswich - Paved All Town Landing, East Street • Paved All Essex - Paved All Essex Marina, Dodge Street • Paved All Gloucester - Paved All Dunfugin Landing • Paved All Coliss Landing • Paved All <td>NORTH SHORE:</td> <td></td> <td></td> <td></td> <td></td> <td></td>	NORTH SHORE:					
Amesbury Town Landing Merrimac St. (RO) Paved All Newbury Newbury Town Landing (RO) Paved All Newburyport Cashman Park Paved All Merri-Mar Yacht Basin Paved Paved All Metri-Mar Yacht Basin Paved Paved All Metri-Mar Yacht Basin Paved Paved All Metri-Mar Yacht Basin Paved Paved All Mater Street Paved Paved All Mater Street Paved Paved All Paved Paved All Paved Pav	Salisbury					
Town Landing Merrimac St. (RO)•PavedAllNewburyNewbury Town Landing (RO)•PavedAllNewbury Town Landing (RO)•PavedAllMerri-Mar Yacht Basin••PavedAllMerri-Mar Yacht Basin•PavedAllFerry Landing•PavedAllWater Street••Cartop½RowleyPerley's Marina•PavedAllIpswich•PavedAllTown Landing, East Street•PavedAllWater Street1•PavedAllEssex•PavedAllEssex Marina, Dodge Street•PavedAllRockport•PavedAllGranite Pier1•PavedAllGolocester•PavedAllDunfugin Landing•PavedAllCorliss Landing•PavedAllManchester•PavedAllMarchester•PavedAllMarchester•PavedAllMarchester•PavedAllMarchester•PavedAllMarchester•PavedAllMarchester•PavedAllMarchester•PavedAllDanvers•PavedAllPopes Landing•PavedAllWillows1•Paved <td>State Beach</td> <td>3</td> <td></td> <td>•</td> <td>Paved</td> <td>All</td>	State Beach	3		•	Paved	All
Newbury Image: Street stre	-					
Newbury Town Landing (RO) • Paved All Newburyport Cashman Park • • Paved All Merri-Mar Yacht Basin • Paved All Ferry Landing • Paved All Water Street • Paved All Water Street • Paved All Perley's Marina • Paved All Ipswich - Paved All Town Landing, East Street • Paved All Water Street 1 • Paved All Essex - Paved All Issex Essex Marina, Dodge Street • Paved All Pike's Marina, Main Street • Paved All Gloucester - Paved All Dunfugin Landing • Paved All Corliss Landing • Paved All Manchester - Paved All Town Hall • Paved All Beverl	Town Landing Merrimac St. (RO)			•	Paved	All
Newburyport Cashman Park • Paved All Merri-Mar Yacht Basin • Paved All Ferry Landing • Paved All Water Street • Cartop ½ Rowley • Paved All Perley's Marina • Paved All Ipswich • Paved All Town Landing, East Street • Paved All Issex • Paved All Essex Marina, Dodge Street • Paved All Pike's Marina, Main Street • Paved All Rockport • Paved All Gloucester • Paved All Dunfugin Landing • Paved All Corliss Landing • Paved All Corliss Landing • Paved All Manchester • Paved All Town Hall • Paved All Beverly • Paved Al	Newbury					
Cashman Park•PavedAllMerri-Mar Yacht Basin•PavedAllFerry Landing•PavedAllWater Street•Cartop½Rowley•PavedAllIpswich•PavedAllIpswich•PavedAllIpswich•PavedAllIpswich•PavedAllTown Landing, East Street•PavedIssex•PavedAllEssex Marina, Dodge Street•PavedPike's Marina, Main Street•PavedGranite Pier1•PavedGloucester•PavedDunfugin Landing•PavedLanes Cove•PavedLong Wharf•PavedRiver Street•PavedMarchester•PavedTown Hall•PavedBeverly•PavedRiver Street•PavedMater Street•PavedAllDarversPopes Landing•PavedMater Street•PavedMater Street•PavedMater Street•PavedMater Street•PavedMater Street•PavedMater Street•PavedMater Street•PavedMater Street•PavedMater Street•PavedMater Street	Newbury Town Landing (RO)			•	Paved	All
Merri-Mar Yacht Basin•PavedAllFerry Landing•PavedAllWater Street•Cartop½RowleyPerley's Marina•PavedAllIpswich•PavedAllTown Landing, East Street•PavedAllWater Street1•PavedAllEssex•PavedAllEssexEssex Marina, Dodge Street•PavedAllFike's Marina, Main Street•PavedAllGranite Pier1•PavedAllGloucester•PavedAllCorliss Landing•PavedAllCorliss Landing•PavedAllCorliss Landing•PavedAllManchester•PavedAllManchester•PavedAllBeverly•PavedAllBeverly•PavedAllBeverly•PavedAllBeverly•PavedAllMarblehead•PavedAllWillows1•PavedCauseway•PavedAllWillows1•PavedJock Pier/Route 1A1•PavedDCR Pier/Route 1A1•PavedDCR Playground•PavedAllBlossom St.•PavedAllDCR Playground•Paved <td< td=""><td>Newburyport</td><td></td><td></td><td></td><td></td><td></td></td<>	Newburyport					
Ferry Landing•PavedAllWater Street•Cartop½RowleyPerley's Marina•PavedAllIpswichTown Landing, East Street•PavedAllWater Street1•PavedAllEssexEssex Marina, Dodge Street•PavedAllPike's Marina, Main Street•PavedAllRockport•PavedAllGranite Pier1•PavedAllGloucester•PavedAllDunfugin Landing•PavedAllCorliss Landing•PavedAllCorliss Landing•PavedAllManchester•PavedAllManchester•PavedAllBeverly•PavedAllBeverly•PavedAllBeverly•PavedAllBalem•PavedAllMarblehead•PavedAllWillows1•PavedPopes Landing1•PavedDCR Pier/Route 1A1•PavedDCR Pier/Route 1A1•PavedBlossom St.0PavedAllDCR Playground•PavedAll			•	•	Paved	All
Water StreetCartop½RowleyPerley's MarinaPavedAllIpswichTown Landing, East StreetPavedAllWater Street1PavedAllEssexEssex Marina, Dodge StreetPavedAllPike's Marina, Main StreetPavedAllRockportPavedAllGranite Pier1PavedAllGloucesterPavedAllDunfugin LandingPavedAllCorliss LandingPavedAllCorliss LandingPavedAllCorliss LandingPavedAllManchesterPavedAllTown HallPavedAllBeverlyPavedAllMater StreetPavedAllDanversPavedAllPopes LandingPavedAllWinter IslandPavedAllWillows1DCR Pier/Route 1A1Lynn Municipal RampPavedAllBlossom St.PavedAllDCR PlaygroundPavedAll	Merri-Mar Yacht Basin			•	Paved	All
RowleyPerley's Marina•PavedAllIpswichTown Landing, East Street•PavedAllWater Street1•PavedAllEssex1•PavedAllEssex Marina, Dodge Street•PavedAllPike's Marina, Main Street•PavedAllRockport•PavedAllGranite Pier1•PavedAllGloucester•PavedAllDunfugin Landing•PavedAllCorliss Landing•PavedAllCorliss Landing•PavedAllCorliss Landing•PavedAllMarchester•PavedAllMarchester•PavedAllBeverly•PavedAllRiver Street•PavedAllMater Street•PavedAllSalem•PavedAllWinter Island•PavedAllWinter Island•PavedAllWillows1•PavedDCR Pier/Route 1A1•PavedDCR Pier/Route 1A1•PavedDCR Pier/Route 1A1•PavedDCR Playground•PavedAll	Ferry Landing			•	Paved	All
Perley's Marina • Paved All Ipswich Town Landing, East Street • Paved All Water Street 1 • Paved All Essex Essex • Paved All Pike's Marina, Dodge Street • Paved All Pike's Marina, Main Street • Paved All Rockport • Paved All Granite Pier 1 • Paved All Gloucester • Paved All Dunfugin Landing • Paved All Corliss Landing • Paved All Corliss Landing • Paved All Manchester • Paved All Town Hall • Paved All Beverly • Paved All River Street • Paved All Danvers • Paved All Balem • Paved All Kernwood Bridge • <	Water Street			•	Cartop	1/2
Ipswich Town Landing, East Street Paved All Water Street 1 Paved All Essex Essex Marina, Dodge Street Paved Paved All Pike's Marina, Main Street Paved Paved All Rockport Granite Pier 1 Paved Paved All Gloucester Dunfugin Landing Paved Paved	-					
Town Landing, East Street•PavedAllWater Street1•PavedAllEssexEssex Marina, Dodge Street•PavedAllPike's Marina, Main Street•PavedAllRockport•PavedAllGranite Pier1•PavedAllGloucester•PavedAllDunfugin Landing•PavedAllCorliss Landing•Paved1/2Lanes Cove•Paved1/2Long Wharf•PavedAllManchester•PavedAllTown Hall•PavedAllBeverly•PavedAllMater Street•PavedAllDanvers•PavedAllMarter Island•PavedAllWillows1•PavedCauseway•PavedAllWillows1•PavedDCR Pier/Route 1A1•PavedLynnIncipal Ramp•PavedAllBlossom St.555DCR Playground•PavedAll	Perley's Marina			•	Paved	All
Water Street1•PavedAllEssexEssex Marina, Dodge Street•PavedAllPike's Marina, Main Street•PavedAllRockport•PavedAllGranite Pier1•PavedAllGloucester•PavedAllDunfugin Landing•PavedAllCorliss Landing•PavedAllCorliss Landing•PavedAllCorliss Landing•PavedAllManchester•PavedAllManchester•PavedAllBeverly•PavedAllBeverly•PavedAllMater Street•PavedAllDanvers•PavedAllMarblehead•PavedAllWillows1•PavedCauseway•PavedAllWillows1•PavedDCR Pier/Route 1A1•PavedLynnMunicipal Ramp•PavedAllBlossom St.555DCR Playground•PavedAll	lpswich					
EssexImage of the formation of t	Town Landing, East Street			•	Paved	All
Essex Marina, Dodge Street•PavedAllPike's Marina, Main Street•PavedAllRockport•PavedAllGranite Pier1•PavedAllGloucester•PavedAllDunfugin Landing•PavedAllCorliss Landing•Paved1/2Lanes Cove••Paved1/2Long Wharf•PavedAllManchester•PavedAllTown Hall•PavedAllBeverly•PavedAllBavers•PavedAllMather Street•PavedAllDanvers•PavedAllMarblehead•PavedAllWillows1•PavedMarblehead•PavedAllMarblehead•Paved1/2LynnDCR Pier/Route 1A1•Blossom St.0PavedAllBlossom St.0PavedAll	Water Street		1	•	Paved	All
Pike's Marina, Main Street • Paved All Rockport - - Paved All Granite Pier 1 • Paved All Gloucester - - Paved All Dunfugin Landing • Paved All Corliss Landing • Paved ½ Lanes Cove • Paved ½ Long Wharf • Paved All Manchester • Paved All Town Hall • Paved All Beverly - Paved All River Street • Paved All Danvers - Paved All Popes Landing • Paved All Salem - Paved All Writer Island • Paved All Willows 1 - - Causeway • Paved ½ Riverhead Beach • Paved ½ Lynn <	Essex					
RockportGranite Pier1•PavedAllGloucesterPavedAllDunfugin Landing•PavedAllCorliss Landing•Paved½Lanes Cove•Paved½Long Wharf•PavedAllManchester•PavedAllTown Hall•PavedAllBeverly•PavedAllWater Street••PavedWater Street••PavedDanvers•PavedAllSalem•PavedAllKernwood Bridge•PavedKill Willows1•PavedMarblehead•PavedJlCauseway•Paved½Lynn1•PavedDCR Pier/Route 1A1•PavedBlossom St.•PavedAllDCR Playground•PavedAll	Essex Marina, Dodge Street			•	Paved	All
Granite Pier 1 • Paved All Gloucester Dunfugin Landing • Paved All Corliss Landing • Paved ½ Lanes Cove • Paved ½ Long Wharf • Paved ½ Long Wharf • Paved All Manchester • Paved All Town Hall • Paved All Beverly • Paved All River Street • Paved All Danvers • Paved All Popes Landing • Paved All Salem • Paved All Kernwood Bridge • Paved All Willows 1 • Paved All Willows 1 • Paved All Marblehead • Paved ½ ½ Riverhead Beach • Paved ½ ½ Lynn DCR Pier/Route 1A 1 <t< td=""><td>Pike's Marina, Main Street</td><td></td><td></td><td>•</td><td>Paved</td><td>All</td></t<>	Pike's Marina, Main Street			•	Paved	All
Gloucester Image: Stress Landing	Rockport					
Dunfugin Landing•PavedAllCorliss Landing•Paved½Lanes Cove•Paved½Long Wharf•PavedAllManchester•PavedAllTown Hall•PavedAllBeverly•PavedAllWater Street•PavedAllDanvers•PavedAllSalem•PavedAllKernwood Bridge•PavedAllWillows1•PavedMarblehead•Paved½Causeway•Paved½Lynn1•PavedDCR Pier/Route 1A1•PavedBlossom St.•PavedAllDCR Playground•PavedAll	Granite Pier		1	•	Paved	All
Corliss Landing • Paved ½ Lanes Cove • Paved ½ Long Wharf • Paved ¾ Manchester • Paved All Manchester • Paved All Town Hall • Paved All Beverly • Paved All Water Street • Paved All Danvers • Paved All Salem • Paved All Kernwood Bridge • Paved All Winter Island • Paved All Willows 1 • Marblehead Causeway • Paved ½ Riverhead Beach • Paved ½ Lynn 1 • Paved ½ DCR Pier/Route 1A 1 • Paved All Blossom St. • Paved All DCR Playground • Paved All	Gloucester					
Lanes Cove • Paved ½ Long Wharf • Paved All Manchester • Paved All Town Hall • Paved All Beverly • Paved All River Street • Paved All Danvers • Paved All Salem • Paved All Kernwood Bridge • Paved All Winter Island • Paved All Willows 1 • Marblehead Causeway • Paved ½ Lynn DCR Pier/Route 1A 1 • DCR Pier/Route 1A 1 • Paved Blossom St. • Paved All DCR Playground • Paved All	Dunfugin Landing			•	Paved	All
Long Wharf•PavedAllManchesterTown Hall•PavedAllBeverlyRiver Street•PavedAllWater Street•PavedAllDanversPopes Landing•PavedAllSalemKernwood Bridge•PavedAllWinter Island•PavedAllWillows1•PavedAllMarblehead•Paved½Causeway•Paved½Lynn1•PavedDCR Pier/Route 1A1•Blossom St.•PavedAllDCR Playground•PavedAll	Corliss Landing			•	Paved	1/2
Manchester Town Hall • Paved All Beverly • Paved All River Street • Paved All Water Street • Paved All Danvers • Paved All Salem • Paved All Kernwood Bridge • Paved All Winter Island • Paved All Willows 1 • Paved All Marblehead • Paved ½ ½ Riverhead Beach • Paved ½ Lynn 1 • Paved All Blossom St. • Paved All All Blossom St. • Paved All DCR Playground • Paved All				•	Paved	1/2
Town Hall•PavedAllBeverlyRiver Street•PavedAllWater Street•PavedAllDanversPopes Landing•PavedAllSalemKernwood Bridge•PavedAllWinter Island•PavedAllWillows1•PavedAllMarblehead•Paved1•Causeway•Paved1/2•Riverhead Beach•Paved1/2Lynn1•DCR Pier/Route 1A1Lynn Municipal Ramp•PavedAllBlossom St.DCR Playground•PavedAll	Long Wharf			•	Paved	All
Beverly River Street • Paved All Water Street • Paved All Danvers • Paved All Popes Landing • Paved All Salem • Paved All Kernwood Bridge • Paved All Winter Island • Paved All Willows 1 • Paved All Marblehead • Paved ½ Causeway • Paved ½ Riverhead Beach • Paved ½ Lynn 1 DCR Pier/Route 1A 1 Lynn Municipal Ramp • Paved All Blossom St. DCR Playground • Paved All	Manchester					
River Street•PavedAllWater Street•PavedAllDanvers•PavedAllSalem•PavedAllKernwood Bridge•PavedAllWinter Island•PavedAllWillows1•PavedCauseway•Paved½Riverhead Beach•Paved½Lynn•PavedAllBlossom St.•PavedDCR Playground•PavedAll1•				•	Paved	All
Water Street • Paved All Danvers Popes Landing • Paved All Salem • Paved All Kernwood Bridge • Paved All Winter Island • Paved All Winter Island • Paved All Willows 1 • Paved All Marblehead • Paved ½ ½ Riverhead Beach • Paved ½ Lynn DCR Pier/Route 1A 1						
Danvers Popes Landing • Paved All Salem • Paved All Kernwood Bridge • Paved All Winter Island • Paved All Winter Island • Paved All Willows 1 • Paved All Marblehead • Paved ½ Causeway • Paved ½ Riverhead Beach • Paved ½ Lynn DCR Pier/Route 1A 1				•		
Popes Landing•PavedAllSalem·PavedAllKernwood Bridge•PavedAllWinter Island•PavedAllWinter Island•PavedAllWillows1•PavedAllMarblehead•Paved½Causeway•Paved½Iterrhead Beach•Paved½LynnDCR Pier/Route 1A1DCR Pier/Route 1A1PavedBlossom St.•PavedDCR Playground•Paved	Water Street			•	Paved	All
Salem Kernwood Bridge • Paved All Winter Island • Paved All Willows 1 • Paved All Marblehead • Paved ½ Causeway • Paved ½ Riverhead Beach • Paved ½ Lynn • Paved ½ DCR Pier/Route 1A 1 • Paved All Blossom St. • Paved All DCR Playground • Paved All						
Kernwood Bridge•PavedAllWinter Island•PavedAllWillows1•PavedAllMarblehead•Paved½Causeway•Paved½Riverhead Beach•Paved½LynnDCR Pier/Route 1A1Lynn Municipal Ramp•PavedAllBlossom St.DCR Playground•PavedAll	1 0			•	Paved	All
Winter Island • Paved All Willows 1 1 1 1 Marblehead • Paved ½ Causeway • Paved ½ Riverhead Beach • Paved ½ Lynn DCR Pier/Route 1A 1 1 Lynn Municipal Ramp • Paved All Blossom St. DCR Playground • Paved All						
Willows 1 Image: Marblehead Marblehead Paved 1/2 Causeway • Paved 1/2 Riverhead Beach • Paved 1/2 Lynn DCR Pier/Route 1A 1 Image: Marblehead Lynn Municipal Ramp • Paved All Blossom St. Image: Marblehead • Paved DCR Playground • Paved All				•		
MarbleheadCauseway•Paved½Riverhead Beach•Paved½LynnDCR Pier/Route 1A11Lynn Municipal Ramp•PavedAllBlossom St.DCR Playground•PavedAll				•	Paved	All
Causeway•Paved½Riverhead Beach•Paved½LynnDCR Pier/Route 1A1Lynn Municipal Ramp•PavedAllBlossom St.DCR Playground•PavedAll			1			
Riverhead Beach•Paved½LynnDCR Pier/Route 1A1Lynn Municipal Ramp•PavedBlossom St.•DCR Playground•Paved						
Lynn DCR Pier/Route 1A 1 Lynn Municipal Ramp • Blossom St. • DCR Playground •						
DCR Pier/Route 1A 1 Image: Constraint of the second secon	Riverhead Beach			•	Paved	1/2
Lynn Municipal Ramp • Paved All Blossom St. DCR Playground • Paved All	Lynn					
Blossom St. Image: Constraint of the state of the sta	DCR Pier/Route 1A		1			
DCR Playground • Paved All	Lynn Municipal Ramp			•	Paved	All
	Blossom St.					
Seaport Landing Marina 1	DCR Playground			•	Paved	All
	Seaport Landing Marina		1			

LOCATION	JETTIES	PIERS	RAMP	SITE	USABLE TIDE
Nahant					
Town Wharf			•	Paved	All
Saugus					
Fishermen's Outlet			•	Paved	All
Winthrop					
Shirley Street			•	Paved	All
Boston	1				
Castle Island	1	1			
Charlestown Navy Yd. at Pier 4		1			
Deer Island Pier		1			
Puopolo Park					
Charles River Res.					
Commercial Street		1			
Dorchester					
Rainbow Park, Commercial St.					
SOUTH SHORE:		_			
Quincy					
Town River Marine			•	Paved	All
666 Southern Artery				Tavou	
Bay's Water Marine			•	Paved	1/2
128 Bayview Avenue				Tavou	12
Sea Avenue			•	Paved	1/2
Fore River, Doane St.*			-	Taveu	/2
Weymouth					
Back River			•	Paved	All
Hingham				Tavou	
Iron Horse Station, Route 3A			•	Paved	All
Hull	L			Taveu	
"A" St. Marine		1	•	Paved	All
Goulds Boat Shop			•	Paved	All
Pemberton Point		1	•	Paved	All
Priscilla Sails			•	Paved	All
Cohasset				Tavoa	7.01
Parker Avenue			•	Paved	1/2
Scituate				Tavoa	72
Cole Parkway			•	Paved	All
Driftway Recreation Area			•	Gravel	All
North River Marine			•	Paved	All
Scituate Harbor	1	3	•	Paved	All
Marshfield	<u> </u>	0		1 avoa	7.01
Brick Kiln Road (canoe only)			•	Gravel	All
Green Harbor Marina			•	Paved	All
Humarock, Ferry Street (RO)			•	Gravel	All
Humarock Marine			•	Paved	All
Mary's Livery			•	Paved	All
Town Pier, Green Harbor			•	Paved	All
Union Street (canoe only)				Gravel	All
Chief Order (Carlos Orliy)			-	Glavel	

Access Sites

				0.42	
LOCATION	JETTIES	PIERS	RAMP	SITE	USABLE TIDE
Duxbury		·			
Bay Marine Corp.			•	Paved	All
Mattakeeset Ct.		2	٠	Paved	All
Kingston					
Town Landing, River Street			٠	Paved	1/2
Plymouth		·			
Taylor Avenue (4-WD only)			٠	Sand	All
Town Wharf	1	1	٠	Paved	All
Wareham		·			
Fishing Pier, Route 6		2			
East Boulevard, Onset			٠	Paved	All
Maco's, Rt. 6-28			٠	Paved	All
Oak St., Tempest Knob			٠	Paved	All
Route 195 Eastbound rest area			٠	Paved	1/2
Mattapoisett					
Short Wharf, Water Street		2	٠	Paved	All
Town Landing			٠	Gravel	1/2
Matt Neck Road					
Fairhaven					
Pease Park, Middle Street			•	Paved	All
Hoppy's Landing			٠	Paved	All
Seaview Avenue			٠	Paved	All
New Bedford					
East Rodney French					
Boulevard, H Street	2	1	٠	Paved	All
West Rodney French			٠	Paved	All
Boulevard	4		•	Paved	All
Dartmouth					
Padanaram			٠	Paved	All
Westport					
Gooseberry Island			٠	Paved	1/2
Rte. 88 Bridge			•	Paved	All
Fall River					
Brownell Street	1		•	Paved	All
Freetown					
Water Street, Assonet			•	Paved	1/2
Swansea					
Cole River, Ocean Grove Ave.			•	Paved	All
Somerset					
Brayton Point Rd.			•	Paved	1/2
Broad Cove, Pleasant Street*			•	Car top	1/2
Somerset Village					
Waterfront Park, Main St.			•	Paved	All

LOCATION	JETTIES	PIERS	RAMP	SITE	USABLE TIDE		
CAPE COD:							
Bourne							
Barlow's Landing			•	Paved	All		
Bourne Marina			•	Paved	All		
Canal at Electric Avenue (RO)			•	Paved	All		
Hen Cove			•	Paved	All		
Monument Beach			•	Paved	All		
Red Brook Harbor			•	Paved	All		
Falmouth							
Childs River, Off Rte. 28			•	Paved	All		
Falmouth Inner Harbor	1		•	Paved	All		
Great Pond, Harrington St.	1		•	Paved	All		
Green Pond			•	Paved	All		
Menauhant Road							
Megansett Harbor			•	Paved	All		
County Road							
Waquoit Bay, Seapit Road			•	Paved	All		
West Falmouth Harbor			•	Paved	All		
Old Dock Road				Dent	A.11		
Wild Harbor, Old Silver Beach		-	•	Paved	All		
Great Harbor, Woods Hole	1	1	•	Paved	All		
Sandwich Canal Basin			•	Paved	All		
Canal-East End	2		-	Faveu	All		
Craven's Landing	2			Sand	1/2		
Scusset Beach State Park		1		Janu	/2		
Mashpee		1					
Daniels Island Rd.			•	Paved	All		
Great Neck Road, Ockway Bay			•	Paved	All		
Mashpee Neck Road			•	Paved	All		
Poponesset Beach,							
Wading Place Rd.*							
South Cape Beach	1						
Barnstable							
Barnstable Harbor, Blish Point			٠	Paved	All		
Barnstable Harbor (RO)			•	Paved	All		
Bay Street Osterville (RO)			•	Paved	3/4		
Bridge Street, Osterville (RO)			•	Sand	1/2		
East Bay Road Osterville (RO)			•	Paved	1/2		
Haywood Rd. (RO)			•	Paved	All		
Lewis Bay Road Hyannis			•	Paved	All		
Ocean View Ave Cotuit (RO)			•	Sand	All		
Old Shore Road			•	Sand	1/2		
Ropes Beach (RO)							
Prince Cove (RO)			•	Paved	All		
Scudder Lane (RO)			٠	Sand	1/2		
lyanough Rd., Hyannisport (RO)	1		•	Sand	1/2		

		_	_	0.10		
LOCATION	JETTIES	PIERS	RAMP	SITE CONDITION	USABLE FIDE	
Yarmouth						
Bay View Street			•	Paved	1/2	
Centre Street, Bass Hole			•	Paved	1/2	
Follins Pond Road			•	Sand	1/2	
High Bank Road*		1	•	Paved	All	
Lewis Bay Berry Ave.			•	Paved	All	
New Hampshire Ave.			•	Paved	3/4	
Pleasant St. Beach			•	Paved	1/2	
Sea Gull Beach			•	Paved	All	
Parkers River, Rt. 28		1				
Smugglers Beach	1	1	•	Paved	All	
Dennis						
Cold Storage Rd.	1		•	Paved	All	
Follins Pond			•	Paved	All	
Horsefoot Cove			•	Paved	All	
Sesuit Neck Road			•	Paved	All	
Uncle Freeman's Way			•	Paved	All	
Harwich						
Allens Harbor	1		•	Paved	All	
Herring River			•	Paved	All	
Round Cove			•	Paved	All	
Saquatucket Harbor			•	Paved	All	
Chatham						
Barn Hill Rd.			•	Paved	All	
Bridge Street			•	Paved	3/4	
Crows Pond			•	Paved	3/4	
Mitchell River Bridge						
Oyster River			•	Sand	All	
Ryder's Cove			•	Paved	All	
Orleans						
Arey's Pond			•	Paved	All	
Cove Road			•	Paved	All	
Goose Hummock Shop			•	Paved	All	
Herring Brook Way			•	Paved	All	
Meeting House Pond			•	Paved	All	
River Road (RO)						
Mill Pond			•	Paved	All	
Paw Wah Pond			•	Paved	All	
Quanset Road			•	Paved	All	
Rock Harbor	1		•	Paved	All	
Eastham	Eastham					
Rock Harbor	1		•	Paved	1/2	
Hemenway Road			•	Paved	1/2	
Rt. 6 Town Cove			•	Paved	1/2	
Wellfleet						
Town Pier	1		•	Paved	All	

LOCATION	JETTIES	PIERS	RAMP	SITE CONDITION	USABLE TIDE
Truro					
Pamet Harbor			•	Paved	All
Provincetown					
West End Parking Lot			•	Paved	1/2
Commercial Street					
MARTHA'S VINEYARD:					
Chilmark					
Great Rock Bight, North Road*					
Nashaquitsa Pond, South Road			٠	Paved	All
Menemsha	1	1			
Edgartown					
East Beach, Cape Poge*	1		•	Cartop	All
State Road	1				
Memorial Wharf		1			
Edgartown Great Pond			٠	Sand	All
Wilson Landing					
Katama Bay			٠	Paved	3/4
Edgartown Bay Road					
Eel Pond			•	Paved	All
Pease's Point Way					
Aquinnah					
Menemsha Creek	1		•	Paved	All
Lobsterville Beach					
Dogfish Bar*					
Oak Bluffs					
State Road	3		•	Paved	All
Seaview Ave.		1			
Beach Road	1				
Harbor, East Chop Drive			•	Paved	All
Pecoy Point, Pulpit Rock Road			•	Cartop	All
Tisbury					
Lagoon Pond, Beach Road			٠	Paved	All
Tashmoo Pond, Lake Avenue			•	Paved	All
NANTUCKET:					
Jackson Point			•	Paved	All
Madaket Harbor, H Street			٠	Paved	All
Nantucket Harbor			•	Paved	All

Do you want to know where to go fishing or boating?

Public Access to the Waters of Massachusetts is now available. This 146 page map booklet will show and tell you information about current public sites. Send \$8.00, payable by check to:





For info call: (508) 389-7810

Recreational Lobster and Crabbing Permit

What does a recreational lobster and crabbing permit allow me to do?

The permit allows you to fish for, retain and land lobsters in Massachusetts. This may be done with traps or by diving. The permit also allows you to fish for, retain and land edible crabs (excluding blue crabs) by any six-sided trap or other contrivance that is not actively fished. The permit is not needed to fish for, retain or land edible crabs (including blue crabs) by hand, handline, or dipnet, or by any star trap, open collapsible trap, or open top trap that is actively tended.

Who can get a permit?

Any Massachusetts resident can obtain a permit. Non-residents may also obtain a permit, but they must temporarily reside in any coastal Massachusetts municipality and own more than \$5,000 in real estate in the Commonwealth as determined by tax records. Non-US citizens, whether resident or non-resident, must provide their alien registration card as issued by the US Dept. of Justice Immigration and Naturalization Service.

What does a permit cost and where can I get one?

The permit fees are \$55 for residents and \$75 for non-residents. Permits are available at most DMF offices. Additionally, residents may purchase/renew their permit online at https://www.mass.gov/how-to/buy-a-recreational-lobster-permit.

What is my permit number?

Each permit has a unique identification number that is located on the upper right hand corner of the permit. You are required to mark your traps and dive gear with this permit number (pages 34-36).

May I sell, barter or trade the lobsters and edible crabs that I take under my permit?

No, you may only take lobsters and edible crabs for personal use. You are not allowed to sell, barter, or trade any of your recreational lobster and edible crab catch. In order to engage in these activities, you are required, by law, to have a commercial lobster permit.

Does this permit allow me to take lobsters and crabs with traps and lobsters by diving?

Yes, when applying for or renewing your permit you must specify if you wish to fish with traps, diving or both. There are no additional costs for each endorsement.

Do I have to fish in a certain geographical area?

When you apply for your permit, we do ask that you check off a geographical area where you intend to fish. However, you are not limited by this selection and may fish throughout Massachusetts. Note that you may not set buoyed traps in the Cape Cod Canal and the taking of lobsters is prohibited in New Bedford Harbor north of an imaginary line drawn from Ricketson's Point (Dartmouth) to Wilbur Point (Fairhaven). Also, different recreational lobster areas may have different recreational lobster management regulations (page 31).

Who can use this permit?

This depends on whether you are fishing traps or diving. A permit with a trap endorsement allows the permit holder, as well as members of their immediate family, to fish their traps. Immediate family includes the spouse, parents, children, grandparents, brothers and sisters. No more than one permit endorsed for trap fishing is allowed per household. A permit with dive endorsement is for the permit holder only and does not cover other persons. Additional permits endorsed for diving must be purchased to cover each diver.

Is reporting required?

Yes, annual catch reports are required of all permit holders. These forms are provided by DMF at the time of renewal. License renewals will not be issued until a catch report has been filed.

Do I need the permit for green crabs?

The permit is not needed to take, retain or land green crabs as they are an invasive species. However, state law requires individuals hold an authorization from DMF in order to harvest green crabs. To obtain this free authorization, please contact George Davis for an LOA or more information at (978) 491-6256 or george.davis@mass.gov.



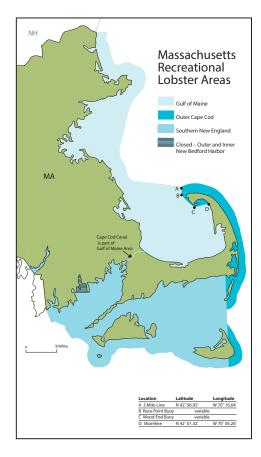


Individuals can help with this cause by joining today as an Associate Member. For more information visit lobstermen.com 8 Otis Place, Scituate, MA 02066 781.545.6984

Recreational Regulations

RECREATIONAL LOBSTER REGULATIONS

ALL AREAS						
Season Open	May 16 - October 31. DMF may extend closure past May 16 or					
	rescind after May 1 based on presence/absence of whales. Note: Seasonal restrictions are for traps only. Diving for lobsters is					
	open year round.					
Trap Limit	With trap endorsement, may fish 10 traps per household.					
Bag Limit	15 lobsters per day. Lobsters may be stored and retrieved in excess of this limit, provided fishing activity is not occurring.					
Night Fishing	Hauling trap gear or taking lobsters is prohibited from 1/2 hour after sunset to 1/2 hour before sunrise.					
Egg Bearing Females	It is unlawful to possess or land any lobster that is egg bearing, from which eggs have been forcibly removed, or that has come in contact with any substance capable of removing eggs.					
V-Notch	It is unlawful to possess or land any female lobster that bears a v-notch or other indentation in the base of the flipper immediately to the right of the center tail flipper.					
Prohibited Gears	It is unlawful to possess or land any lobster taken by spear gun, pole spear, or other device that pierces the shell as means of har- vest; by dipping or dipnet; by star trap or any trap that is fished in an open configuration until retrieved; by dragging or the use of any hauled nets or dredges; or snaring and poles with loops.					
Buoy Line	Maximum 5/16" diameter					
GULF OF MAINE F	RECREATIONAL LOBSTER AREA					
Minimum Size	3¼ ["]					
Maximum Size	5"					
Escape Vent	One rectangular vent $1^{15\!\!/_{16}}\!$					
OUTER CAPE COD RECREATIONAL LOBSTER AREA						
Minimum Size	3 ³ / ₈ "					
Maximum Size	-					
Escape Vent	One rectangular vent 2" x 5%" or two circular vents of 2%" in diameter					
SOUTHERN NEW ENGLAND RECREATIONAL LOBSTER AREA						
Minimum Size	3%"					
Maximum Size	5¼"					
Escape Vent	One rectangular vent 2" x 5%" or two circular vents of 2% " in diameter					



RECREATIONAL CRAB REGULATIONS

SPECIES	MINIMUM SIZE	POSSESSION LIMIT	EGG BEARING	NOTES
Blue Crabs	5" shell width	25 crabs	Prohibited	Fishing for blue crabs with trap gear or retaining blue crabs taken by traps is prohibited
Cancer Crabs (Rock and Jonah)	No size requirement	50 cancer crabs combined	Prohibited	No tending or hauling traps ½ hour after sunset to ½ hour before sunrise. Use of non-trap gears is allowed at night.

Crab Identification





Rock Crab





Jonah Crab

Green Crab

How to Measure a Lobster

The Rules

Lobsters must be measured with a special gauge to make sure that they are *keepers*. Carapace length is measured from the rear of the eye socket to the rear of the carapace on a line parallel to the center line of the body shell. Make sure the gauge is at the extreme rear of the eye socket below the rostrum or horn. A common error is to measure from the horn located forward of the eye socket, which results in an improper measurement.

All lobsters measuring less than the minimum legal carapace length, or larger than the maximum legal carapace length, must be immediately returned to the waters from which taken. All lobsters must be measured immediately.

Mutilation

It shall be unlawful to possess any lobster, or part thereof, which is mutilated in a manner which makes accurate measurement impossible.

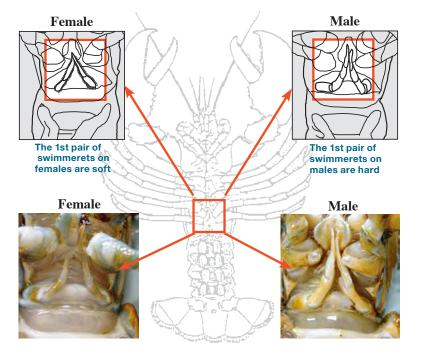


Correct lobster measurement

The gauge is placed in the rear of the eye socket

Is it Male or Female?

In order to determine the sex of a lobster, you must look at the first pair of appendages under the tail, called swimmerets. They are positioned near the base of the last pair of walking legs. The first pair of swimmerets are hard in the male, and soft and feathery in the female.



All About Lobster

What are they?

Lobsters are ten-legged (decapod) crustaceans. The American lobster is the only species of clawed lobster in the Northwestern Atlantic region.

Where are they?

The American lobster is distributed throughout the Northwest Atlantic from the Straights of Bell Isle, Newfoundland to Cape Hatteras, North Carolina.

They are most abundant in coastal zones at depths of less than 150 ft. (~50 m). The greatest abundance of lobster occurs within the Gulf of Maine — from midcoast Maine to southwest Nova Scotia.

Growth

American lobster is a long-lived species known to reach more than 40 lb. (18 kg).

Age is unknown because all hard parts are shed and replaced at molting (shedding), leaving no accreting material for age determination. In Massachusetts, shedding typically occurs between June and October.

Lobsters at minimum legal size are generally considered to be between 5 and 7 years of age based on hatchery observations. Maximum age is generally considered to be between 30 and 40 years.

Biology

Fertilized eggs are carried on the female abdomen for a 9 to 12 month period of development prior to hatching.

Female lobsters carry between 1,000 and >100,000 eggs depending on the size of the female.

Hatching typically occurs over a 4 month period from May through September. In Massachusetts we typically see peak hatching from late-June through early-July.

Egg-bearing Females

It is unlawful for any fisherman to take or possess any egg-bearing female lobster or female lobster with the egg mass forcibly removed, at any time.



When eggs are extruded they are dark green and the female is called a green egger.



As eggs develop and approach hatching time they turn brown to reddish brown and the female is called a brown egger.

V-Notching Regulations

What is a V-Notch?

A *v*-notch is a mark on the tail flipper of a female lobster that was put there by a commercial lobsterman as a means to identify and protect a known breeder in the population from harvest.

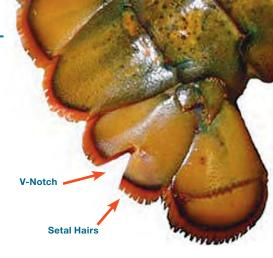
Commercial lobstermen make a v-notch in the tail flippers of egg-bearing female lobsters they encounter while fishing. The v-notch remains in the female's flipper after she has hatched her eggs which protects her from harvest through additional molts. If you choose to voluntarily v-notch egg-bearing female lobsters, we strongly encourage you to purchase a v-notching tool; this tool is available at marine supply stores.

Which Flipper is Notched?

The tail flipper immediately to the right of the middle flipper, when the lobster is examined with the underside of the lobster down and its tail is toward the person making the determination.

Mutilation

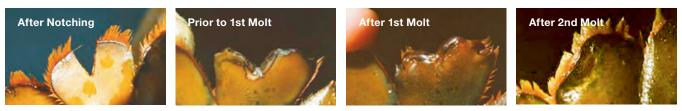
It is illegal to possess any female lobster in which the v-notch flipper is mutilated in a manner which could hide, obscure, or obliterate such a mark.



V-Notching History

The practice of v-notching as a means of protecting local broodstock originated in Maine and dates back to the early 1900s.

Below: Newly v-notched lobster and additional pictures of the v-notched lobster before and after it underwent two successive molts.



SCUBA Regulations for Recreational Lobster and Edible Crabbing



Permitting

To recreationally dive for lobsters in Massachusetts, all divers must hold a Recreational Lobster/Crabbing Permit endorsed for diving. A permit endorsed for diving only covers the individual and does not cover the immediate family. Each individual diver must hold their own permit endorsed for diving. This permit must be carried on the vessel at all times when fishing for lobsters. No permit is required for the taking of edible crabs by diving. The taking of edible crabs is subject to recreational crab regulations (page 31).

Gear and Marking Requirements

Dive Flag – MA law requires each diver or group of divers, while swimming or below the surface, to display a dive flag. The dive flag must be at least 12" x 15" in area with a red background and white diagonal stripe. The flag must be displayed on the vessel or on a surface float and must extend at least 3 feet from the surface of the water. Divers are required to stay within 100 feed of the displayed flag while at or near the surface. Divers may display their permit numbers on their dive flag. **Dive Marker** – If the permit number for all divers is not displayed on the dive flag, a dive marker must be used. The dive marker must be a 12" x 12" floating panel with a white background. The permit number for each diver must be displayed on each side of the marker in numerals measuring 3" in height by ½" in width. **Dive Tank** – The permit number must be marked on your dive tank in numerals that measure 3" in height by ½" in width.

Methods of Taking Lobsters

Divers may take lobsters by hand. They may also utilize a *tickle stick*, which is a straight or slightly bent stick used to agitate a lobster to come out of its hole. The use of spears, snares and dipnets is prohibited (page 31).

Catch Limits

There is a limit of **15 lobsters** per day per permit, and all lobsters must meet the legal requirements. Divers are required to measure all lobsters in possession prior to surfacing.

Taking of blue crabs and other edible crabs is prohibited from January 1 through April 30.

There is a limit of **25 blue crabs** per day, and a limit of **50 Cancer crabs** per day.

All About Gear

Permit Requirements

To recreationally fish for lobsters or Cancer crabs excluding blue crabs you must hold a Recreational Lobster/Crabbing Permit endorsed for trap fishing. This endorsement allows you to fish up to 10 traps. Any member of your immediate family may fish your traps for you.



No household may hold more than one permit endorsed for traps, nor fish more than 10 traps. This permit must be carried on the vessel at all times when fishing for lobsters or edible crabs. This permit allows up to 15 lobsters to be kept per day.

Surface Identification Buoy Colors

All traps and storage cars must be buoyed at the surface. Each permit holder must have a buoy color combination of up to three colors. This color combination is provided by the applicant on the application. Each buoy must be marked with this color scheme, typically by painting the buoys. The color scheme must also be visibly displayed on the vessel. This is commonly done by displaying a buoy on the vessel or painting the color scheme on the side of the vessel. You should look to see what combinations recreational and commercial trap fishermen are using in your area and try to pick a unique color combination.

Buoy Marking

All buoys must be permanently marked with permit holder information in a specific alphanumerical sequence. This begins with the letter "N"; then the permit number; followed by a dash (-); then a single digit from 0 to 9, indicating the sequential pot number in the series that the permit holder is fishing. Each letter and number must be 1" in height by ½" in width. Common techniques include permanent marker, painting or burning.

Single Pots vs Trawls

Most recreational fishermen prefer to fish single buoyed pots rather than trawls, which are a series of pots tied together at one or both ends. However, they may fish either. Each style of trap configuration requires a unique surface identification.

Single traps shall be marked with a single $7" \times 7"$ or $5" \times 11"$ buoy. The use of buoy sticks is optional, but if a stick is used a flag shall not be attached.

Trawls shall be marked on the east end with a double buoy consisting of any combination of two 7" x 7" or 5" x 11" buoys and one or more three foot sticks (so the two buoys can be sideby-side or stacked). Then the west end of the trawl shall be marked with a single 7" x 7" or 5" x 11" buoy with a 3 foot stick and flag. Trawls of two or three traps shall only be marked on one end, whereas trawls of four or more traps must be marked on both.

Gear Identification

All traps and cars must be permanently marked with permit holder information in the same alphanumerical sequence as the buoy number. This alphanumerical sequence shall be permanently secured into the inside of the trap through the use of a synthetic plate or by being burned or cut by a wood lathe.



Lobster/Crab Trap Requirements

Maximum Size

It is unlawful for any trap to exceed a volume of 22,950 cubic inches.

Escape Vents

Escape vents are required in order to allow sub-legal sized lobsters and other non-targeted species to leave the trap. Escape vents must be unobstructed. Circular vents are preferred for retaining crabs.

One or more rectangular escape vent or two or more circular escape vents shall be placed on a side of the parlor section of the trap and are typically affixed with hog rings. While a particular orientation is not mandated, certain orientations enhance escapement (see Escape Vent and Ghost Panel Placement). If your trap has two parlors, both areas must be vented.

Escape vent sizes and frequency are specific to the Recreational Lobster/Crab Area (p. 33) where the traps are set and hauled:

- Gulf of Maine Recreational Lobster/Crab Area. Rectangular escape vents must measure at least 1 ¹⁵/₆" by 5 ³/₄" or two circular vents must measure 2 ⁷/₆" diameter.
- Outer Cape Cod or Southern New England Recreational Lobster/Crab Area. Rectangular escape vents must measure 2" by 5 ¾" or two circular vents must measure at least 2 ¾" diameter.


Ghost Panels

Ghost panels are designed to create an opening to allow the escapement of lobsters and incidental catch within 12 months after a trap has been lost or abandoned.

- **Panel size.** The panel must be rectangular and measure at least 3 ³/₄" x 3 ³/₄". The panel may be your escape vent or trap door.
- **Panel location.** The panel must be located in the outer parlor section of the trap and in a position which allows unobstructed exit of lobsters. The panel should not be located on the bottom of the trap.
- **Panel fasteners.** The panel or the trap door or escape vent if being used as a panel must be fastened to the trap with one of the following materials: cotton; hemp; sisal or jute twine not greater than 3/16" diameter; or non-stainless, uncoated ferrous metal not greater than ³/₂" in diameter.
- Wooden traps. Traps constructed entirely or partially of wood shall be considered in compliance if constructed with wooden lath to the extent that deterioration of the wooden component(s) will result in an unobstructed opening of at least 3 ³/₃₂" by 3 ³/₃₂".

Anatomy of a Lobster Trap


- **1. Entrance Head:** Mesh opening where lobsters enter the trap.
- 2. Kitchen: This is where the bait bag is placed to attract lobsters into the trap.
- **3. Parlor Head or Funnel:** Lobsters use this mesh netting as a means out of the kitchen, assuming it's a way out of the trap.
- **4. Parlor:** Area where the lobsters end up after leaving the kitchen and traveling up the funnel. Most of the catch will be found in this part of the trap.
- **5. Escape Vent/Ghost Panel:** Opening of designated size that allows sub-legal lobsters to escape the trap. The biodegradable materials used to attach the escape vent panel will allow the "ghost panel" to open if the trap has been lost or abandoned. This prevents the trap from continuing to fish if lost or abandoned.



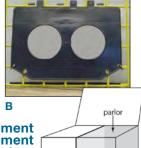
Escape Vent and Ghost Panel Placement

• Note: These examples are meant to be used as suggestions for escape vent and ghost panel placement in lobster traps. It is NOT required that escape vents and ghost panels be positioned in any way, except to provide an "unobstructed" means for escape by sub-legal lobsters.

С



More Effective Placement In Allowing Escapement of Sublegal Lobsters



••

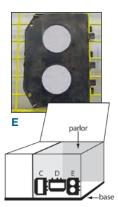
hace





Less Effective Placement In Allowing Escapement of Sublegal Lobsters

 Less effective locations for escape vent panels include the inside of a trap and the upper panel and door.



Gear

Line Configuration Requirements

Your buoy lines are the lines that connect your pots to their surface buoy. While swimming through the water column large whales, porpoises and sea turtles may become entangled in these lines. As Massachusetts provides important waters for these species, your buoy lines are subject to certain requirements to reduce injury and mortality associated with entanglements and to identify entangling gear.

Sinking Buoy Lines

The top 2/3 of all buoy lines must be comprised of sinking line. The bottom 1/3 of the line may be floating line, if so desired. Sinking line has a specific gravity that is greater than or equal to that of seawater (1.03) and does not float in the water column.

Buoy Line Diameter

All buoy lines must have a diameter that does not exceed $\frac{5}{16}$ ".

Buoy Line Marking

Mid-way on the buoy line there must be a 4" red mark. If the buoy line is red, then a white mark may be used instead. Common marking tools include tape and paint (see image).

Ground Line

If fishing trawls, the groundline that connects each pot must be sinking line (see image).

Buoy Line Marking

By marking the rope, that gear can be identified to a certain area and fishery, if it is taken off an entangled whale.



Closures and Whale Gear Restrictions

Abandoned Gear

All traps must be hauled at least once every 30 days, or the gear is considered to be abandoned. It is unlawful to abandon gear in Massachusetts waters. If you believe your gear is lost and may become abandoned, please contact the Massachusetts Environmental Police or the Division of Marine Fisheries and inform them of when and where the gear was last hauled and set.

Trap Gear Closure

All buoyed traps must be removed from and may not be set in waters under the jurisdiction of the Commonwealth from November 1 -May 15. This closure may be extended past May 15 or rescinded after May 1 based on presence or absence of right whales.

Blue Crab Trap Prohibition

The use of traps to take blue crabs and the retention of blue crabs caught by traps is prohibited.

Photo courtesy of Capt. Cody Rubner

Directory - Bait & Tackle Shops

* Denotes official DMF Saltwater Fishing Derby Weigh Station. If you would like to become an official weigh station please contact DMF

Biologist John Boardman (508) 742-9739, john.boardman@mass.gov

North Shore

ARLINGTON

ARLINGTON BAIT & TACKLE
84 MASSACHUSETTS AVE (781) 646-5598
DEVEDIN

BEVERLY

AL'S BAIT & TACKLE	2000 5 32 8
24½ CABOT ST	

DORCHESTER

P & J BAIT SHOP 1397 DORCHESTER AVE	(617) 288-7917
VAN'S BAIT SHOP 353 NEPONSET AVE	(617) 474-7064
FOOFY	

ESSEX

PERKINS MARINE 82 MAIN ST.....

EVERETT

				-			-	-	-		7	-	-		7	

.....(978) 768-7145

	G FINATICS est bait & tackle since 1993! 24 Hour Bait ~
~ 2	(617) 381-1997

FISHING FINATICS *

90 MAIN ST. (617) 381-1997

GLOUCESTER

FISHERMAN'S OUTFITTER	
18 WASHINGTON ST	(978) 281-0858
THREE LANTERN SHIP SUPPLY	
7 PARKER ST	(978) 281-2080

LYNN

KELLY'S BAIT SHOP	
1147 WESTERN AVE	(781) 922-3412

MARBLEHEAD

THE BOAT SHOP	
1 CENTRAL ST	(781) 631-5348

MERRIMAC

NUKE'S BAIT & TACKLE	
130 EAST MAIN ST (978) 346-8835

NEWBURY

SURFLAND BAIT AND TAC	KLE *
28 PLUM ISLAND BLVD	(978) 462-4202

NEWBURYPORT

NEWBURYPORT BOAT BASIN						
346 R MERRIMACK ST	. (978) 465-9110					
CAPTAIN'S FISHING PARTIES *						
10 82ND ST	. (978) 462-3141					
NEWBURYPORT HARBOR MARINA						
51 WATER ST	(978) 462-3990					

SALEM

TOMO'S TACKLE 104 WHARF STREET	978-498-4187
SALISBURY	
BRIDGE MARINA	a series
180 BRIDGE ROAD	. (978) 465-1153
BRIDGE ROAD BAIT & TACKLE*	
134 BRIDGE ROAD	(978) 465-3221
CROSSROADS BAIT & TACKLE	
32 OLD ELM ST	(978) 499-8999
HOGG TIDE BAIT AND TACKLE	
61 ELM ST	(978) 360-6963
STRAIGHT LINE BAIT AND TACKLE	
110 ELM ST	(978) 465-8805
HUDSON'S BAIT & TACKLE	
50 BRIDGE RD.	. (978) 462-8192

SAUGUS

TOM'S BAIT & TACKLE *
78 BALLARD ST (781) 941-2011

WINTHROP



24 HOUR BAIT VENDING MACHINE LIVE, FRESH & FROZEN BAIT . TACKLE SHOP WIDE SELECTION OF CIGARS • DRINKS & SNACKS



Serving Winthrop and the Boston Harbor area since 1970!



BOB'S BAIT SHACK * 4 REVERE ST

South Shore

BROCKTON

J & J BAIT & TACKLE 518 CRESENT ST.....(508) 587-0150

DUXBURY

DUXBURY BAIT AND TACKLE 433B WASHINGTON ST.....(781) 934-0242

HALIFAX

T.C.'S SPORTSDEN * 546 PLYMOUTH ST. (781) 294-4840



Directory - Bait & Tackle Shops

HANOVER

MGC FISHING	
386 COLUMBIA ROAD	(617) 697-9227

HULL

HULL BAIT AND TACKLE * 288 ATLANTIC AVE. (781) 925-4667

MARSHFIELD

FISH GREEN HARBOR	
239 DYKE ROAD	(781) 536-4547
ROHT MARINE	
ROUTE 3A/NORTH RIVER	(781) 837-2322

MIDDLEBORO

TOM'S BAIT & TACKLE *	
352 WEST GROVE ST	(508) 947-8220

PLYMOUTH

CHERRY'S BAIT SHOP* 81 TOWN WHARF	(508) 747-7557
FISH NORTHEAST 68 SHOPS AT 5 WAY	(508) 591-7461
M & M PLIMOTH BAY OUTFITTERS 6 MAIN ST.	(508) 747-6338
MORRISON'S HOME AND GARDEN 90 LONG POND ROAD	(508) 746-0970
QUINCY	

FORE RIVER BAIT AND TACKLE * 708 WASHINGTON ST	7
THE SPORTSMAN'S DEN * 666 SOUTHERN ARTERY	1

SCITUATE

BELSAN BAIT & TACKLE *	1.5
4 BROOK ST, UNIT 1D (781)	545-9400

WEYMOUTH

MONAHAN'S MARINE * 396 WASHINGTON ST.(781) 335-2746

South Coast

ACUSHNET

C & P BAIT		
153 GAMMONS RD	(508)	998-9979

BERKLEY

SPORTSMAN'S OUTFITTER *	
76 PADELFORD ST	(508) 823-0442

FAIRHAVEN

BOUNTY HUNTER OUTFITTERS	
163 HUTTLESTON AVE(508) 742-698	5

FALL RIVER

MAIN BAIT AND TACKLE SHOP *	
2599 SOUTH MAIN ST (508) 679-3853	3

NEW BEDFORD

JOHN'S BAIT & TACKLE *	
30 WOOD ST	(508) 998-8886
1142 ACUSHNET AVE.	(508) 999-2988

TAUNTON

BEAR'S DEN
34 ROBERT W BOYDEN RD(508) 977-0700

WAREHAM

M&D OUTFITTERS 149 MAIN STREET ...

WESTPORT

WESTPORT MARINE SPECIALTIES * 1111 MAIN ROAD (508) 636-810

Cape Cod

BARNSTABLE

BARNSTABLE MARINE SERVICE 92 FREEZER RD.(508) 362-381

BOURNE

MACO'S INC. *
3173 CRANBERRY HIGHWAY (508) 759-9836
RED TOP SPORTING GOODS *
265 MAIN ST (508) 759-3371
MACO'S BAIT AND TACKLE AT
MONUMENT BEACH *
4 BARLOWS LANDING RD #7 (508) 759-6555

CHATHAM

CHATHAM BAIT AND TACKLE 1082 ORLEANS RD (508) 292-332

DENNIS

SPORTSMAN'S LANDING	
313 MAIN ST	(508) 398-4125
NORTH SIDE MARINA	
357 SESUIT NECK RD	(508) 385-3936

EASTHAM BLACKBEARD'S BAIT & TACKLE SHOP *

FALMOUTH

Dockage available

 Close to fishing grounds Bait & tackle shop nearby

 Fuel & ice Short walk to town

EASTMAN'S SPORT AND TACKLE * 783 MAIN ST.(508) 548-6900 FALMOUTH BAIT & TACKLE * 258 TEATICKET HWY.....(508) 457-0700

0	R & R MARINE 87A WATER ST., WOODS HOLE(508) 548-6976
	HARWICHPORT
0	HARWICHSPORT BAIT AND TACKLE
	431 ROUTE 28(508) 430-4117
	HYANNIS
	SPORTS PORT * 149 WEST MAIN ST
-	HYLINE BAIT & TACKLE 110 OCEAN ST(508) 771-2551
1	ORLEANS
_	GOOSE HUMMOCK SHOP *
6	15 ROUTE 6A (508) 255-0455
'1	OSTERVILLE
	OSTERVILLE ANGLER'S CLUB * 72 CROSBY CIRCLE
5	PROVINCETOWN
_	FLYER'S BOAT RENTAL 131A COMMERCIAL ST
3	SAGAMORE
	CANAL BAIT & TACKLE *
	101 CRANBERRY HIGHWAY (508) 833-2996
5	SANDWICH
6	FORESTDALE BAIT & TACKLE * 48 RT. 130, FORESTDALE(508) 539-8952
_	WELLFLEET
9	BAY SAILS MARINE
	2568 ROUTE 6 (508) 349-3840

N. FALMOUTH HARDWARE & MARINE

91 COUNTY RD. (508) 564-6160

YARMOUTH

RIVERVIEW BAIT AND TACKLE * 1273 ROUTE 28 (508) 394-1036

Your Sport Fishing Destination

Hyannis has boundless in-shore fishing. Our local waters are home to a wide variety of famous species.

It's an easy run to the east of Cape Cod and south to the Canyons. From Hyannis Marina you can enjoy some of the greatest world renown tuna and sword fishing.







1 Willow St., Hyannis MA • 508-790-4000 ext. 146 www.hyannismarina.com

The Islands

CHILMARK

MENEMSHA TEXACO 60 BASIN RD.	(508) 645-2641	
EDGARTOWN		
COOP'S BAIT AND TACKLE * 147 WEST TISBURY RD.	(508) 627-3909	
LARRY'S TACKLE SHOP * 258 UPPER MAIN ST	(508) 627-5088	
TRADER FRED'S 249D EDGARTOWN- VINEYARD HAVEN RD	(508) 627-8004	1
NANTUCKET		
BILL FISHER TACKLE 127 ORANGE ST.	(508) 228-2261	
ANTUCKET TACKLE CENTER 41 SPARKS AVE	(508) 228-4081	

OAK BLUFFS

VINEYARD HAVEN

SHIRLEY'S HARDWARE 374 STATE RD......(508) 693-3070

Western Massachusetts

ASHLAND

LUNKERS	
159 MAIN ST	
MILFORD	

JERRY'S BAIT & TACKLE	
22 BRAGG SLIP	(508) 473-9748



Directory - Charter & Head Boats

Northshore	Ν	or	th	sh	10	re
------------	---	----	----	----	----	----

THE SUNKEN SHIP

BEVERLY	
FOOLISH FANTASEA (24') ERIC PICA	(978) 778-8834
MOLLIE MATT (27') MICHAEL SWEENEY	(617) 721-8402
REELY HOOKED (25') ANTONIO FILHO	(508) 304-3989
ROCK SALT (31') EDWARD HALEY	(617) 775-2495
SOMETHIN'S FISHY (25') JONATHAN COSTA	(978) 304-3452
WHIPLASH (27') MARK KOOSKALIS	(978) 210-3117
BOSTON	
AMBERJACK II (36') JOAQUIM ANTUNES	(617) 571-0567
ANGELINA ELLIE (24') VINCENT SCHETTINO	(617) 593-0830
EEC KARAVI (30') VAN CHRISTIE	(617) 898-8944
ENDEAVOR (38') KEVIN SHEA	(781) 545-6832
EUREKA (27') QUENTIN VAN HEERDEN	(978) 992-1228
FISH TALES (23') ENRICO LAFRATTA	(617) 479-6367
FISHBUCKET (32') MICHAEL DELZINGO	(339) 368-1346
FISHING FRENZY (29') SCOTT CAMPBELL	(617) 275-6670
JIMMY RIG (26') ERIC VARGAS	(401) 486-9922
LABRADOR (32') DONALD CAMPBELL	(508) 498-4716
LUCKY 7 (39') JARON FRIEDEN	(781) 710-1190
LUCKY STRIKE (28') JAMES BRENNAN	(781) 789-4092

NERVOUS WATER (20') WEBSTER THOMPSON	(617) 899-9065	A
PROFISHENT (26') ROGER KARR	(508) 769-0892	A
REEL ISSUES (24') JOE HENNESSEY	1 1 1 1 1 1 1 1 1 1 1 1 1 1 1 1 1 1 1	E
REEL PURSUIT (34') PAUL DIGGINS		C
SWEET AND SALTY (32') JASON M PONTE	a state of the second	0
TANGLES (20') ANDREW LEBRUN		۲ ۲
		N F
THE 4 SOLLS (23) BERNARD O'SULLIVAN THE FORCAST (20')		K
TRINACRIA (35')	(617) 782-2614	k
RICCARDO BUZZANGA	(617) 283-7533	F
JONATHAN FOLEY	(617) 909-7675	F
BRAINTREE	and the second	0
ELEANOR M (36') JEFF RANDALL	(781) 829-0550	H OJ
ESSEX		ŀ
FISHIN IMPOSSIBLE (28') JUSTIN MOORE	(315) 416-6501	J
MEGABITE V2.0 (25') JASON SAWICKI	(617) 620-7254	C M
REEL THRILLS TOO (25') EDWARD MARSHALL		
STRIPER (18') ERIC NELSON		
GLOUCESTER		
AMANDA MARIE (35')	AND A STATE	N
MATTHEW PARISI		L
ROBERT ANDERSEN	(978) 290-2095	L
ANNIE M (37') IRA SHANK	(978) 729-5467	V

ARTYS PARTY II (30') MATTHEW STANDLEY	(978) 844-3791
AVERY (23') THOMAS LUKEGOOD	(978) 235-5411
BLUE HORIZON (32') GENE SOPER	(603) 944-2241
CHARLIE'S CHARTERS (23')	
GEORGE STORY	(978) 281-8992
CONNEMARA BAY II (37') KEVIN O'MALEY	(978) 283-0197
F/V JANET MARIE (27') MARK LAMOTHE	
F/V THE WHISTLER (35')	
KEVIN GRANFIELD	(603) 494-8600
FASTBREAK (35') KURT HUNZIKER	(070) 000 0705
FOUR C'S (35') ROBERT CAVENDER JR	(781) 640-2642
FV PRODUCER II (24')	
MILES SCHLICHTE	(978) 836-8016
GALE WINS (29') DANIEL CAHOON	(508) 574-1222
HIT LIST (42')	(070) 570, 0700
STEVEN MSCISZ	(978) 578-2793
HURRICANE (42') MARK HEALEY	(781) 864-4244
JULIA NICOLE (46')	
DANIEL SMITH	(978) 375-5858
KAREN LYNN (43') COLLIN MACKENZIE	(500) 010 0004
	(508) 212-3364
<i>L.A.G. TIME (25')</i> DANA DE CARO	(978) 491-8660
LADY J (42')	
DAVID JEWELL	(978) 290-1359
LADY SEA (72') MICHAEL MANN	(978) 559-1978
LILY (25')	(070) 000 5 5
WILLIAM MUNIZ	(978) 290-6174
LINE CHANGES (28') WILLIAM STEADMAN	(617) 529-1986

Directory - Charter & Head Boats

LOBSTER TALES (35') JOHN DEMARCO
LYLA ROSE (28') MATTHEW COONEY(978) 325-0161
MEREDITH JEAN (34') MATTHEW COONEY(978) 479-4250
MORINGA (25') JOHN HERRICK
NIGHT HERON (31') NAT MOODY(978) 808-2578
NOT NAMED (17') SCOTT PRENTISS(978) 853-6713
PAULINE (20') DAVID MOCERI
REEL EZ (27') JAMES PIRAINO(978) 423-9819
SHARK V (35') ANTONIO MARCHETTI(781) 953-1142
SILVER LINING (42') KELLEN O'MALEY
SWEET DREAM (35') BRUCE SWEET
T-SEA (28') THOMAS CIULLA(781) 820-7000
THE LADY D (35') NICHOLAS DANIKAS(508) 284-2909
TIME FLIES (32') JACKSON PATRICAN
TUNA HUNTER (36') GARY CANNELL
TUNA POUNDAH (38') RICHARD BAYLY(518) 281-3741
VOODOO (32') STEVE DAVIS
WEJACK (49') JEFFREY BROWN(978) 515-0484
WINDFISH (25') DANIEL SANFILIPPO(978) 270-3177
WINDOG (26') SCOTT PRENTISS(978) 853-6713
YANKEE CLIPPER (65') JONATHAN MORNEAU(978) 283-0313
IPSWICH
GREASY BEAKS (23') ELIOT JENKINS
OSPREY (23') JOHN PIRIE
LYNN
AMERICAN CLASSIC (77') JAMES WALSH(781) 658-7958
MANCHESTER
FULMAR (34') TIMOTHY BRADY (617) 733-3365
MOLLY JEAN (24') PETER YUKINS
MARBLEHEAD
AHI (24')

KRISTOFER ENSCOE	(781) 718-3900
KEEPER (27') SCOTT EDWARDS	(781) 962-6897
LINE DRIVE (25') GREGORY KATZ	(781) 307-6828
LIZZY T (37') THOMAS JACOBS	(781) 492-1230
ON THE FLY (24') JAMES SIGLER	(617) 459-1798
ONE SMALL STEP (24') ANTHONY SANTOSUS	(978) 337-9934

STUFF IT (25') RICHARD CASSIDY(978) 423-7302	
SUMMER SCHOOL (23') JEFFREY J. TROTSKY(508) 596-9417	s
SUMMER SON (25')	J
JACOB V ABBISSO(617) 594-0624 TITAN (33')	S
FAXON MICHAUD	N 7
WATERCOLOR (23') DANIEL RAND (978) 429-6364	C
MEDFORD	E
GERTRUDE H (20') JEREMY FURTADO(339) 215-4146	F
NEWBURY	R
LEADING STAR (25') LEO STEVENS	F
UNNAMED (MARKS) (22') GABRIEL MARKS (978) 317-2886	
NEWBURYPORT	9
ABRIANA ALISIA (33')	c
JEFFREY CRONSTROM(978) 835-3617 ADRIA J (34')	P C
MATTHEW ABEL(978) 815-6404	P
CAPT GEORGE (58') CHRISTOPHER CHAROS (978) 462-3141	J
CAPTAIN'S LADY (65') CHRISTOPHER CHAROS(978) 462-3141	K
CAPTAIN'S LADY II (76') CHRISTOPHER CHAROS(978) 462-3141	C J
EASTERN AMBITIONS (22') PATRICK HAMILTON	P
ERICKA SEA (42') ALEXANDER GRAHAM	R
FAST PACE (34') JOHN DIFILIPPO(978) 420-7901	9
FATHOM 1 (31') KRISTIAN ZOELLER	E
GIA MARIE (32') RANDY DRAGO	E
HOGG TIDE (31') PAUL HOGG	G
IDA MARY (33')	K
DAN HARRIS	K
ARIOCH K MONKIEWICZ(978) 462-2017 JULIA JANE (25')	F
JOHN PARKHURST(978) 961-3084	K
MARK BOYNTON	J
MANOLIN (24') CHRISTOPHER VALASKATGIS(978) 314-9397	V
MARY D (26') DANIEL DOUMANI(978) 361-5945	A J
MARYLEE (25') PETER MURRAY(978) 510-1081	C F
MISTIE C (30') CHARLES CROCKER(978) 420-2112	F J
NO NAME (GOODHART) (22') JAMES GOODHART(978) 463-7755	F
NO NAME (WELCH) (20') JOSEPH WELCH	G
NOT NAMED (WILSON) (30') ROBERT WILSON(978) 518-9070	h
OBSESSED (24') PETER MURRAY(978) 510-1081	K
POLARIS (21')	L
JAMES LYNCH (978) 888-3585 REEL EASY (31')	J
JEFFREY FONTES (978) 360-3245	C

2	RUFFIN IT (24') JAKE SHACTMAN
7	SILLY FOX (28') JOSEPH CIFUNI
1	SUMMER JOB (23') SCOTT MAGUIRE
	SUNDANCE (31') MARK DOYLE(978) 891-7341
1	TIDECHARTERS.COM (20') CHRISTOPHER HUSGEN(978) 376-4736
	ROCKPORT
5	NEW HORIZONS (44') ROBERT BELOFF (978) 852-1731
	ROCK RUNNER (18') EDMUND MONTELLO
)	ROWLEY
5	NOT NAMED (NELSON) (21') NORMAN NELSON
	SALEM
7	CITY HAWK (25') PAUL LYNCH(781) 307-1871
1	CITY HAWK (27') PAUL LYNCH(781) 307-1871
	HOOK'D AGAIN (24') JUDD BERMAN(781) 248-1590
	KAITLIN A (26') ALEX JOSELOW(603) 770-7541
	OFF DUTY (22') JOSEPH DUNN
	PLAYIN' HOOKY (23') STEPHEN VOLPE
	REEL OBSESSION (32') SCOTT PASZKOWSKI
'	30011 FA32R0VI3R1(978) 414-3444
	SALISBURY
	BOOMER (25')
	BOOMER (25') MICHAEL FALLON
3	BOOMER (25') MICHAEL FALLON BREAKAWAY (35') JOSEPH EIRAS (978) 935-0906 GOSSAMER (35') KENNETH LATHAM (978) 912-1653 KETTIE S (23') RUSSELL LAKY RELENTLESS (25')
3 3 7 1	BOOMER (25') MICHAEL FALLON BREAKAWAY (35') JOSEPH EIRAS (978) 935-0906 GOSSAMER (35') KENNETH LATHAM (978) 912-1653 KETTIE S (23') RUSSELL LAKY RELENTLESS (25') KYLE FREY KYLE FREY
3	BOOMER (25') MICHAEL FALLON BREAKAWAY (35') JOSEPH EIRAS (978) 935-0906 GOSSAMER (35') KENNETH LATHAM (978) 270-6278 GUNNAR (31') CHRIS ZARRELLA (978) 912-1653 KETTIE S (23') RUSSELL LAKY RELENTLESS (25') KYLE FREY
3 3 9 7 1 3	BOOMER (25') MICHAEL FALLON (978) 729-4690 BREAKAWAY (35') JOSEPH EIRAS (978) 935-0906 GOSSAMER (35') (978) 935-0906 (978) 935-0906 GOSSAMER (35') (978) 935-0906 (978) 935-0906 GOSSAMER (35') (978) 912-06278 (978) 912-06278 GUNNAR (31') (978) 912-1653 (978) 912-1653 KETTIE S (23') (617) 347-7877 (617) 347-7877 RELENTLESS (25') (774) 313-1026 (774) 313-1026 STAND SURE (29') JONATHAN CAREY (978) 241-0486 WINTHROP A LITTLE TO CLOSE (32') (37)
3 3 7 1	BOOMER (25') MICHAEL FALLON BREAKAWAY (35') JOSEPH EIRAS JOSEPH EIRAS (978) 935-0906 GOSSAMER (35') KENNETH LATHAM (978) 912-1653 KETTIE S (23') RUSSELL LAKY (617) 347-7877 RELENTLESS (25') KYLE FREY JONATHAN CAREY JOSEPH CIAMPA (978) 241-0486 WINTHROP A LITTLE TO CLOSE (32') JOSEPH CIAMPA (857) 544-9240 C J VICTORIA (32')
3 3 9 7 1 3 5	BOOMER (25') MICHAEL FALLON (978) 729-4690 BREAKAWAY (35') JOSEPH EIRAS (978) 935-0906 GOSSAMER (35') (978) 935-0906 KENNETH LATHAM (978) 937-06278 GUNNAR (31') (978) 912-1653 CHRIS ZARRELLA (978) 912-1653 KETTIE S (23') (617) 347-7877 RELENTLESS (25') (774) 313-1026 STAND SURE (29') JONATHAN CAREY JONATHAN CAREY (978) 241-0486 WINTHROP (857) 544-9240 C J VICTORIA (32') (857) 544-9240 ROBERT SAVINO (617) 283-5801 FISH TALES (31') (617) 283-5801
3 3 7 4 3 5 1 2	BOOMER (25') MICHAEL FALLON (978) 729-4690 BREAKAWAY (35') JOSEPH EIRAS (978) 935-0906 JOSEPH EIRAS (978) 935-0906 GOSSAMER (35') KENNETH LATHAM (978) 270-6278 GUNNAR (31') CHRIS ZARRELLA (978) 912-1653 KETTIE S (23') RUSSELL LAKY (617) 347-7877 RELENTLESS (25') KYLE FREY (774) 313-1026 STAND SURE (29') JONATHAN CAREY (978) 241-0486 WINTHROP A LITTLE TO CLOSE (32') JOSEPH CIAMPA (857) 544-9240 C J VICTORIA (32') ROBERT SAVINO (617) 283-5801 FISH TALES (31') JOSEPH DORSI (617) 549-2439 FOR REEL (54') FOR REEL (54') 500
3 3 7 1 3 7 5 1 2 5	BOOMER (25') MICHAEL FALLON (978) 729-4690 BREAKAWAY (35') JOSEPH EIRAS (978) 935-0906 GOSSAMER (35') (978) 935-0906 KENNETH LATHAM (978) 270-6278 GUNNAR (31') (978) 912-1653 CHRIS ZARRELLA (978) 912-1653 KETTIE S (23') (617) 347-7877 RELENTLESS (25') (774) 313-1026 STAND SURE (29') JONATHAN CAREY JONATHAN CAREY (978) 241-0486 WINTHROP (978) 241-0486 A LITTLE TO CLOSE (32') JOSEPH CIAMPA JOSEPH CIAMPA (857) 544-9240 C J VICTORIA (32') (617) 283-5801 FISH TALES (31') (617) 549-2439 JOSEPH DORSI (617) 549-2439 FOR REEL (54') LYNWOOD HIPPERT LYNWOOD HIPPERT (954) 854-5552 GET TIGHT (25') (954) 854-5552
33 33 33 33 33 33 37 77 44 33 35 55 55 50	BOOMER (25') MICHAEL FALLON (978) 729-4690 BREAKAWAY (35') JOSEPH EIRAS (978) 935-0906 GOSSAMER (35') (978) 935-0906 KENNETH LATHAM (978) 270-6278 GUNNAR (31') (978) 912-1653 CHRIS ZARRELLA (978) 912-1653 KETTIE S (23') (617) 347-7877 RELENTLESS (25') (774) 313-1026 STAND SURE (29') JONATHAN CAREY JONATHAN CAREY (978) 241-0486 WINTHROP (978) 241-0486 A LITTLE TO CLOSE (32') JOSEPH CIAMPA JOSEPH CIAMPA (857) 544-9240 C J VICTORIA (32') (617) 283-5801 FISH TALES (31') JOSEPH DORSI JOSEPH DORSI (617) 549-2439 FOR REEL (54') (17) 549-2439 LYNWOOD HIPPERT (954) 854-5552 GET TIGHT (25') BRIAN COOMBS BRIAN COOMBS (781) 866-3367
3 3 7 1 3 7 5 1 2 5	BOOMER (25') MICHAEL FALLON (978) 729-4690 BREAKAWAY (35') JOSEPH EIRAS (978) 935-0906 GOSSAMER (35') (978) 935-0906 KENNETH LATHAM (978) 912-1653 KENNETH LATHAM (978) 912-1653 KETTIE S (23') (617) 347-7877 RELENTLESS (25') (774) 313-1026 STAND SURE (29') JONATHAN CAREY JONATHAN CAREY (978) 241-0486 WINTHROP (857) 544-9240 C J VICTORIA (32') (857) 544-9240 ROBERT SAVINO (617) 283-5801 FISH TALES (31') (617) 549-2439 JOSEPH DORSI (617) 549-2439 FOR REEL (54') (954) 854-5552 LYNWOOD HIPPERT (954) 854-5552 GET TIGHT (25') BRIAN COMBS BRIAN COMBS (781) 866-3367 HOOKED UP (26') (339) 440-3274
33 33 7 7 4 4 33 5 5 5 1 1 2 2 5 5 1	BOOMER (25') MICHAEL FALLON (978) 729-4690 BREAKAWAY (35') JOSEPH EIRAS (978) 935-0906 GOSSAMER (35') (978) 935-0906 GOSSAMER (35') KENNETH LATHAM (978) 912-06278 GUNNAR (31') CHRIS ZARRELLA (978) 912-1653 KETTIE S (23') RUSSELL LAKY (617) 347-7877 RELENTLESS (25') KYLE FREY (774) 313-1026 STAND SURE (29') JONATHAN CAREY (978) 241-0486 WINTHROP A LITTLE TO CLOSE (32') JOSEPH CIAMPA (857) 544-9240 C J VICTORIA (32') (617) 283-5801 FISH TALES (31') JOSEPH DORSI (617) 549-2439 FOR REEL (54') LYNWOOD HIPPERT (954) 854-5552 GET TIGHT (25') BRIAN COOMBS (781) 866-3367 HOOKED UP (26') GINO MELE (339) 440-3274 KARMA (30') ERNEST SORDILLO (617) 771-4508 LITTLE Z (25')
33 33 33 33 33 33 37 77 44 33 35 55 55 50	BOOMER (25') MICHAEL FALLON (978) 729-4690 BREAKAWAY (35') JOSEPH EIRAS (978) 935-0906 JOSEPH EIRAS (978) 935-0906 GOSSAMER (35') (978) 935-0906 KENNETH LATHAM (978) 270-6278 GUNNAR (31') (978) 912-1653 KETTIE S (23') (617) 347-7877 RUSSELL LAKY (617) 347-7877 RELENTLESS (25') (774) 313-1026 STAND SURE (29') JONATHAN CAREY JONATHAN CAREY (978) 241-0486 WINTHROP (978) 241-0486 A LITTLE TO CLOSE (32') JOSEPH CIAMPA JOSEPH CIAMPA (857) 544-9240 C J VICTORIA (32') (617) 283-5801 FISH TALES (31') JOSEPH DORSI JOSEPH DORSI (617) 549-2439 FOR REEL (54') LYNWOOD HIPPERT LYNWOOD HIPPERT (954) 854-5552 GET TIGHT (25') BRIAN COOMBS BRIAN COOMBS (781) 866-3367 HOOKED UP (26') (339) 440-3274 KARMA (30') ERNEST SORDILLO

40 Massachusetts Recreational Saltwater Guide

SHE DEVIL (26') STEPHEN BORELLI	
STORMBUSTER (24') VINCENT SIMEONE	(781) 760-5958
TOOK A SHOT (31') BRADLEY M DELZINGO	(339) 368-3974
VERONICA (36') ROY KRATMAN	(978) 821-7676

South Shore

COHASSET	
NOT NAMED (FEIN) (23') JUSTIN FEIN	(781) 738-0822
DUXBURY	
AQUAHOLIC (21') SCOTT WEST	(781) 834-2395
BAYMEN (22') DAVID BITTERS	(781) 934-2838
HIGH HOOK (30') WILLIAM WOODRUFF	(781) 934-7478
HIGH HOOK II (25.5') WILLIAM WOODRUFF	(781) 291-1304
NOT NAMED (NICHOLS) (28') SETH NICHOLS	(339) 832-3016
SKIPPY 4 (25') JOHN BUNAR	(781) 910-0747
SWAMP YANKEE (25') GLEN SOULE	(508) 989-4132
HINGHAM	
72 HOURS (19') JAMES HARRINGTON	(774) 223-1480
HOT PURSUIT (28') HAROLD F SCHILB	(781) 789-9841

HAROLD F SCHILB	(781) 789-9841
NAUTI DOG (23') DAVID HORTE	(781) 749-0654
WINE DOWN (28')	
WILLIAM SILVA	(508) 930-3112

HULL

GANNET (23') CHARLES PETERSON	(781) 254-2955
KERRI JEAN (21') MICHAEL ANGELLIS	(617) 803-7861
REEL JAKE (24') JAKE FLEMING	(857) 939-0748

KINGSTON

FLATLINER (28') TYLER PUTNEY	(339) 832-5505
MARSHFIELD	
ASHLEY MARTHA (35') KEVIN SCOLA	(781) 771-6235
BAY RUNNER (24')	


BRIAN FLANNRY	(774) 229-6578
BIG FISH III (38') THOMAS DEPERSIA	(781) 706-9444
BIGFISH (24') THOMAS DEPERSIA	(781) 834-7504
CHASIN TAIL II (42') JEFF DEPERSIA	(781) 706-2565
DEE VI US (27') ROBERT COOKE	(508) 400-0095
INSTIGATOR (25') PAUL DEVITT	(617) 678-0221
LOW KEY (25') VINCENT PIMENTAL	(508) 942-4385

DANIEL MORRELL

ROSE COREY (34')	SAWDUST (31')
GREGORY DECESARE(781) 831-0459 SANDPIPER (25')	JOHN HOLMES JR(508) 274-7072 THEOTOKOS (33')
WILLARD BOULTER (781) 389-4548 SURVIVAL (42')	MICHAEL BOUSALEH
KEVIN SCOLA	SAM STREUBEL
PLYMOUTH	SCITUATE
BLACK ROSE (25') RICHARD ANTONINO(508) 269-1882	
BLUE ROSE (28') STEPHEN WOOD	WHITE CAP
CAPTAIN JOHN & SON (77') JOSEPH HUCKEMEYER(508) 746-2643	CHARTERS _{LLC}
CAPTAIN JOHN & SON II (80') JOSEPH HUCKEMEYER(508) 746-2643	49+ Years ~ Cape Cod & MA Bays
CAPTAIN JOHN & SON IV (100') JOSEPH HUCKEMEYER(508) 746-2643	Sport Fishing Whale Watching
CUZ (29')	Sunset Cruises Burials at Sea
EDWARD KISLAUSKIS(508) 269-2074 ELIZABETH ANNE (23')	Departs from Scituate Harbor
BRIAN KELLY	New -
ESCAPADES (33') TOM SMITH	
FIRE ESCAPE (35') MARK PETITT	
FLYIN FINN (43') THOMAS LUNDY(617) 480-2157	USCG Licensed
FOR DAZE OUT (36') ERIK LAUDERMILK	(781) 834.7500
GOLDEN HOUR (23') RICHARD GOLDEN	WhiteCapCharters.com
ITS TIME (28')	
JACOB SMITH	DAY BREAK (26') RYAN HILL(508) 299-9809
CHUCK KADLIK(774) 248-4282	ELIZABETH MARIE (32') ROBERT GREEN JR
KTB (31') DOUG BARTLETT (781) 813-1081	EVENTIGHTER (31') PATRICK KEARNEY
LOBSTER TALES (44') MARK PETITT (508) 326-3185	FIRST PIC (35') ANTHONY DIMARE(941) 400-2694
MAL DE MER (26') WILLIAM MITCHELL (774) 454-3540	FISH TALES (35')
MARGARET O. (35') ALAN FLETCHER(781) 831-1665	FRANCIS MURRAY
MISS BEHAVIOR (23') GEORGI VASILEV(508) 951-5144	MARK ROWELL(781) 204-0786
MISS JULIETTE (30')	TAYLOR SEARS(781) 545-6516
JONAH PETITT(774) 219-2320 REEL FIN ADDICT (33')	LINE SHY (28') BRYAN SEARS(781) 545-6516
ROLAND LIZOTTE III	MEANT TO BE (28') JOHN C FERNANDES
MICHAEL MILLER (774) 930-9389	OFF-PISTE (36') JOHN KREMIDAS(617) 549-0192
RUSTY SCUPPA TOO (32') RENALDO CATALDO(508) 942-2511	PENALTY BOX (22') ROY EVENSEN
SASHAMY (36') DOUGLAS AMORELLO(774) 766-8781	POLAR BEAR (38') STANLEY GLASKIN
THAT GIRL (31') DOUGLAS AMORELLO(774) 766-8781	POWER PLAY (31')
WAVE LENGTH II (24') DAVID HOBSON	ROY EVENSEN (781) 696-0876 <i>REAPER (28')</i>
QUINCY	CONOR DOHERTY (781) 733-7451 REEL BUZZ (29')
AVE MARIA II (30') MICHAEL BOUSALEH	ALEX DEFREITAS
CAOIHME (24') TIMOTHY EGENRIEDER (781) 285-8862	PATRICK KEARNEY(781) 690-7923 WHITE CAP (33')
FLOUNDAH POUNDAH (26')	BRAD WHITE
DAVID BARTELS	WEYMOUTH
RONALD MUNAFO (508) 326-9287 NICE KID (35')	SLAPSHOT (26') KEVIN O'BRIEN

(508) 274-7072
H(781) 400-0400
(617) 750-9458

SCITUATE



DAY BREAK (26')

RYAN HILL
ELIZABETH MARIE (32') ROBERT GREEN JR(781) 864-7154
EVENTIGHTER (31') PATRICK KEARNEY(781) 690-7923
FIRST PIC (35') ANTHONY DIMARE
FISH TALES (35') FRANCIS MURRAY
FOILED (30') MARK ROWELL(781) 204-0786
FOR-2-NA (35') TAYLOR SEARS(781) 545-6516
LINE SHY (28') BRYAN SEARS
MEANT TO BE (28') JOHN C FERNANDES
OFF-PISTE (36') JOHN KREMIDAS(617) 549-0192
PENALTY BOX (22') ROY EVENSEN
POLAR BEAR (38') STANLEY GLASKIN
POWER PLAY (31')
ROY EVENSEN
CONOR DOHERTY(781) 733-7451 REEL BUZZ (29')
ALEX DEFREITAS
PATRICK KEARNEY(781) 690-7923 WHITE CAP (33')
BRAD WHITE
WEINOUTH

....(617) 438-9103

Directory - Charter & Head Boats

South Coast

ACUSHNET	
SHARK (24') ERIC ARABIAN	(508) 294-2359
FAIRHAVEN	
777 (21') DANIEL SMITH	(774) 613-1777
BOUNTY HUNTER (60') ERIC MORROW	(508) 748-3474
ISLAND OASIS (25') PETER PHILLIPS	(508) 728-4287
JUST DO IT (34') MARC GENTHNER	(508) 228-7448
MAC-ATAC (26') TODD MACGREGOR	(508) 243-8559
MAJOR LOOK (31') TIM MAJOR	(508) 287-0836
RAGNAROK (29') REILLY WRIGHT	(508) 728-7858
SALACIA (30') MATTHEW WOOD	(508) 802-7145
SHADY GRADY (19') DAVID MEDEIROS	(508) 858-1830
STRIKE II (30') BRUCE CALVIN	(508) 558-0004
WORTH THE WEIGHT (25') RONALD MOLLICA	(508) 274-8108
WORTH THE WEIGHT (23') RONALD MOLLICA	(508) 274-8108

FALL RIVER

BLUE HIGHWAYS (27') TYLER LIMA	(508) 642-0001
SECOND CHANCE (30') EARL POOLER	(401) 787-1501

MARION

EMILY ELLEN (21') CLAUS GEORGES	(508) 916-7795
GUNSMOKE (42') LAWRENCE HALL	(508) 577-2409
TONNO (30') CHARLES COOK	(857) 342-0127

MATTAPOISETT

AT EASE (24') CHRISTOPHER GONSALVES	
BOTTOM LINE (28') ROBERT MACALLISTER	(508) 221-8991
CYNTHIA C2 (38') ROBERT MACALLISTER	(508) 221-8991
IRIE MON (25') COREY PIETRASZEK	(508) 509-3978
MAJOR WAY (20') BILL MAJOR	(774) 991-1928

NEW BEDFORD

CODY PICARO	(774) 279-4540
LINDA LUCILLE (28.5') DANIEL SMITH	(774) 613-1777
MAJ YA WAY (28') BILL MAJOR	(774) 991-1928
MY LITTLE RUNAWAY (36') LOUIE MEDEIROS	(508) 636-6882
PERSEVERANCE (31') MICHAEL PIERDINOCK	(617) 291-8914

SMOKIN REELS (25') STEPHEN MEDEIROS	(508) 542-9441
SWANSEA	
BRAGA BOUTIT (23') CHAD BRAGA	(508) 989-6552
FARACHER (21') STEVEN ABDOW	(508) 542-1477
TELECASTER (20') NEAL VITULLO	
WAREHAM	
GIRLFRIEND (25') SEBASTIAN MACMILLIAN	(817) 717-3474
HARDHAT (31') SEBASTIAN MACMILLIAN	(817) 717-3474
LIBERTY 3 (23') ERIC WADE	
MADELYN E (34') GEORGE ENOS	
MAUREEN ANN (31') KEVIN SLATTERY	
MAVIS BROWN (31') JASON THOMPSON	
MISS CHRIS (61') CHRISTOPHER WHITTON	
REEL TIGHT (32') BRANDON OWEN	
SEAS THE DAY (32')	
JOSEPH SPEARIN	
MIKE CASEY WITNESS (30')	
JOSEPH LEBLANC	(508) 326-3175

Cape Cod

BARNSTABLE ANGLER (75') AQUARIUS (35') JEFFREY KADESH (781) 603-9081 BAD FISH (36') BLACK AND BLUE (23') JASON ALGER......(774) 487-0524 ECLIPSE (23') SHAUN RUGE......(508) 414-9045 ELIZABETH B (24') ROBERT BETTI..... (508) 776-0350 EMILY S (31') ESCAPE (35') EXTRAVAGANZA (28') GAELIC WAKE (26') HENRY OSHAUGHNESSY (508) 776-4034 **GRAVY** (20') AVERY REVERE (508) 362-5482 GYPSY (35') THOMAS RYSHAVY(508) 776-1732 HELEN H (100') JOSEPH HUCKEMEYER (508) 790-0660 HELL ON REELS II (26') BRIAN WILSON (508) 737-6069 ISABELLA H (35') JOSEPH HUCKEMEYER(508) 790-0660 KIDS FISHING (35') KELLY BRITTON (508) 790-2111

	LADY J (37') PHILIP CALIRI	(508) 317-0016
	LUCKY LADY II (37') JOHN CARTY	(508) 362-1249
2	MARY ES (19') RICHARD LAY	(508) 735-8689
	MISS ANDREA (38')	
	BRIAN WILSON MONOMOY (46')	
5	JOSEPH HUCKEMEYER NANTUCKET SOUND (65')	
	JOSEPH HUCKEMEYER	(508) 790-0660
-	DEMETRIOS KOUTALAKIS	(617) 721-7886
+	TODD FEDELÉ	(508) 326-3403
,	PARADISE (21') CHARLES BILEZIKIAN	(508) 364-8206
3	PREDATUNA (38') DENNIS CHAPRALES	(508) 648-8411
ł	REEL TIME (23') EMMERSON TORRES	(508) 364-5745
;	REEL TIME (25') EMMERSON TORRES	(508) 364-5745
2	ROSEY S (37') LESLIE SHWOM	
,	SEA HAWK (30') JOSEPH HUCKEMEYER	(508) 790-0660
3	SEA LEGS (31') MARK BULMAN	(508) 326-5193
5	SEA QUEEN II (62') ROBERT ROGEAN	
	SEA SWAN (57') DANIEL ALMAS JR	
	SLAINTE (26')	
	HENRY OSHAUGHNESSY	
	RON MURPHY TASMANIAN DEVIL (32')	(508) 364-8192
)	DAVID GANNON	(508) 747-7246
	TY ANDERSON	(508) 423-5126
5	WINGMAN (26') STEVE LEARY	(774) 238-1011
	BOURNE	
	COMMON CENTS (31') CHRISTOPHER GORDON	(508) 380-8601
)		

COMMON CENTS (31') CHRISTOPHER GORDON	(508) 380-8601
GET THE NET II (23') THOMAS MOTTA	(508) 808-1670
GREY GHOST II (23') JOHN CURRY	(508) 209-7741
LEMKE ANN (28') ROBERT BELEKEWICZ	
NOT NAMED (WALKINSHAW) (28') ROSS WALKINSHAW	
SIMON SEZ (41') KEVIN SIMON	
SURREEL (27') KEVIN DAILIDA	
BREWSTER	(000) 001 0210
STELLA WAGGIN' (23') ROBERT LOWELL	(508) 364-8016
СНАТНАМ	A Streets
AFISHINSEA (35') MATTHEW MENDOZA	(508) 737-7915
AFISHINSEA II (39')	

MATT MENDOZA...... (508) 737-7915

ANDIAMO (30') KEVIN STROTHER(703) 980-4460	
BACK LASH (23') SAMUEL LUCARELLI(508) 922-6002	
BRANDI ELLEN (23') DALE TRIPP	
BUNKER-DOWN (28') KENNETH ZWIRKO	
CAROLINA (29')	
GREGORY WIESEL(508) 237-0785 DROPPIN SKIRTZ (32')	
MATT CODY(508) 247-7938	
FREISI (21') JAMES ASPELL	
KERNEL (27') DANIEL COMEAU(774) 358-0237	
LIVELINER (26') RUSSEL PERTERSON(508) 346-6606	
LOB STAR (21')	
WILLIAM HOLLAND (508) 945-6871	
MAGIC (35') MICHAEL ABDOW(508) 737-3367	
MAGIC FINGERS (26') KURT GOTTSCHALL	
MOXIE (27') PAUL POTASH	
NOT NAMED (LEPAGE) (21')	
VICTOR LEPAGE	
PURGATORY (32') SAMUEL LUCARELLI	
RAIN MAKER (33') DEVIN KAHN	
REEL LUCKY (25') RALPH SILVESTER(508) 237-2571	
SHEARWATER (38') JOHN CLOTHIER	
SIN BIN (25')	
CONNOR SULLIVAN(774) 364-4075	
SKIFF 2 (20') JOSEPH FITZBACK	
STARSTRUCK (34') WILLIAM HOLLAND(508) 945-6871	
TUNAMI (25') JAMES BAKANOWSKI(774) 258-0510	
Y.O.L.O. (28') VICTOR LEPAGE(508) 237-2483	
ZEN (27') JEFFREY CRAIG(508) 292-9674	
DENNIS	

ALBATROSS (52') CHARLES CARROLL	(508) 863-2533
BASS THUMB (22') GEORGE SYLVESTRE	(781) 488-8642
EL TORO (30') SHANE QUENNEVILLE	(774) 212-0016
FIRST LIGHT (37') JEFFREY PERRY	(508) 360-3475
GREY DOLPHIN (31') JOHN CICCARIELLO	(508) 277-4352
JAK'L (29') KEVIN GRIGNON	(774) 212-1551
JANINE B (35') WAYNE BERGERON	(774) 212-0538
KRISTA MARI (26') JAMES EGAN	(508) 380-1084
MAYHEM (26') NICHOLAS CALBRESE	
MISS JENNY (25') DIOGO GODOI	
	(000) 100 0101

(518) 810-7657	
(508) 364-8016	
(508) 902-7603	
(508) 776-8808	
(,,	
S	
(413) 427-9551	
	(508) 364-8016

BHOOKEND (25')	
ERIC NEWHOUSE	(413) 427-9551
DOUBLE DRAGGIN (23') CHARLES AGRO	(508) 274-0442
FAIR LADY (38') CHARLES CATALDO	(508) 274-4353
FLYING MIST (31') JOHN MEAD	(508) 280-8121
JENNIFER ANN (26') DOUGLAS BROWN	(508) 237-4915
ROI (26') SCOTT YELLE	(774) 722-9411
FALMOUTH	



Family Fishing Fun on the Calm Waters of	
Martha's Vineyard and Nantucket Sound	

Sportfishing & Deep Sea Fish

Patriot Boats 508-548-26 **PatriotPartyBoats.com**

AFTER HOURS (35') JON SCHEDLBAUER	(508) 904-9358
BLUE FIN (28') BRIAN COURVILLE	(508) 292-3244
CHALLENGER (21') JOHN LOCKE	(508) 265-6262
DANCING SQUID (25') WILLIAM NUNES	(617) 230-3589

	1
FISH BANDIT (25') John Bandini	.(781) 439-4732
ISLANDER (53') JAMES TIETJE	(508) 548-2626
ISLANDER (31') CHARLES LAMBERT	.(508) 847-6025
JAKAMO II (39') WILLIAM CURLEY	(978) 460-4932
KEEP SMILIN (23') AARYN BRIGGS	.(774) 269-2361
KEY TO LIFE (28') MICHAEL TANIONOS	(508) 360-4314
MACHACA (36') WILLIAM HATCH	(508) 360-4613
MINUTE MAN (40') JAMES TIETJE	(508) 548-2626
NO NAME (STAPELFELD) (27') ERIC STAPELFELD	
OBSESSION (32') LUKE CANTELLA	
PATRIOT TOO (47') JAMES TIETJE	
PESCE (31') JAMES SILVESTRO	
SAGIATT (28') MICHAEL NETTO	
SCRIMSHAW (29') PETER COLLINS	
SEA DOG (31') BRUCE CRANSHAW	
TUNACIOUS (28') BILL MANTHORNE	
HARWICH	
2ND2NUN (37') DAVID LONG	.(415) 706-5433
ALOHOMORA (35') CARL SCHOOTE	
CAP'N KID (50') CARL SCHOOTE	
CAPT'N & TONAIRE (35')	

R	ARTHUR BROSNAN	
	COASTER (23') MATTHEW BLETZER	
	GOT STRYPER (23') KELLY ZIMMERMAN	(207) 701-7184
-	HAYWIRE (36') CHRISTOPHER PISTEL	(508) 246-0980
- 10	JACKAL (28') SEAN BURKE	(774) 487-0612
	JAIL BREAK (42') SEAMUS MULDOON	(508) 237-3962
's of	LIL JAX (28') CAROLINE SCOTTI	(203) 536-9567
ind	MAGELLAN (35') FRANK GREINER	(508) 237-9823
ing	MAGNANIMOUS (26') MARK HALEY	(774) 353-6132
26	MISS JO-ANN (25') JAMES WEBSTER	(774) 406-0645
	NOT NAMED (CASSIDY) (20') PATRICK CASSIDY	(508) 246-3757
	PERFECT CATCH (35') THOMAS SZADO	(508) 237-4999
4-9358	JAMES WEBSTER	(774) 406-0645
2-3244	SURE THING (20') WILLIAM RAYE	
5-6262	2 TAKE IT EZ (23') ROLAND BISKI	
0 0500		

Directory - Charter & Head Boats

TAKEN A CHANCE (35') SAMUEL CRAFTS	(774) 534-1464
TRIPLEPLAY (31') MARC P HAUSER	(508) 889-8965
WHOLE HOG (35') JEFFREY FORESMAN	(617) 877-5035
MASHPEE	
BLOODLINE (26')	
JACK GOULD	(774) 313-6722
GODSPEED (28') MICHAEL ZAMMITO	(774) 268 0240
NORTHERN BELLE (23')	(774) 308-0340
RONALD SIGNS	(774) 313-0218
WHO-AH! (20')	
ROSS GOSLIN	(508) 280-6582
ORLEANS	
BLUE BANDIT (27') WILLIAM ILKOVICH	(774) 700 1504
CATATONIC (22')	(774) 722-1564
PAUL P GARGANIGO	(508) 237-0801
COLUMBIA (42') MARC COSTA	
DRAGONFLY (23')	(508) 255-1111
MIKE BOSLEY	(774) 212-0712
EXECUTOR (21')	
JOHN HARVEY	(413) 695-8290
LUAU (35') JOHN SHAKLIKS	(508) 255-4527
OSPREY (35')	
DON VIPRINO	(774) 722-2691
ROCKIN ROBIN (30') GLEN SOUTHWICK	(774) 722-0974
SEADATION (34')	
CHARLES GALLAGHER	(508) 237-5177
SLACK TIDE (32') DAVID PARRY	(781) 858-5549
STUNMAI II (35') WALTER FARRELL	(508) 240-8267
TRITON (38') STEPHEN PETERS	(508) 237-4015
UNCHAINED (26') NOAH PETERS	(774) 722-1817
UNCLE CHARLEY (23') CHARLES SPENCER	(903) 268-9993

PROVINCETOWN

AHI MAHI II (28') DAVID L LAURICELLA	(410) 212-2410
BETH ANN (38') RICHARD WOOD	(860) 716-0202
BETHIE (29') RICHARD WOOD	(860) 716-0202
CAPE TIP'N (31') NICO PACE-TEUBNER	(508) 277-0840
CEE JAY (48') VAUGHN CABRAL	(508) 487-4330
GINNY G (34') DAVID GIBSON	(508) 246-3656
HOOK (25') STEPHEN HERBERT	(508) 681-9490
ODYSEA (31') RALPH WILKINS	(917) 440-0934
RAGAMUFFIN (30') DAVID L LAURICELLA	(410) 212-2410

SANDWICH

JACKIE LU II (25') BARRY BADER(774) 217-445	2 Y
LAURA JAY (31') DONALD CIANCIOLO	3
DONALD CIANCIOLO(508) 888-403	3 M

PAMELA ANN (30')	500) 504 0040	1
WILLIAM HERNDON(508) 524-2242	(
RACHAEL M (34')		1
ROY MCKENZIE	508) 364-3067	ł
SURE SHOT (26')	1	1
DANIEL DEANE	(774) 994-7454	0
TRURO		I
INUNU		1
DONE DEAL (32')	1000	1
ROBERT RICE	(508) 487-3767	(
HOT MESS (25')	1000 2000	1
ETHAN HUTCHINSON	(917) 331-2636	F
KAIMI ROSE (25')		1
JOSHUA ZACHARIAS	(774) 722-2223	(
LISA ZEE (28')	OF STREET	1
RUSSELL ZAWADUK	508) 241-3469	[
LO MALO (23')		
GEORGE DRISCOLL	508) 572-0860	
MISS ELLIE (25')		
DAVID COSTA	508) 487-3208	
NOT NAMED (DEAMBROSE) (23')		
MATTHEW DEAMBROSE	978) 604-9602	1
REEL DEAL (23')		
ROBERT RICE	(508) 487-3767	i
REEL DEAL II (26')		
ROBERT RICE	508) 487-3767	(
SCHOONEY (28')		
ERIC MOREA	508) 274-7963	
SCULLY JOE 2 (23')	,,	
JAMES MEADS JR	(508) 331-7575	
		1
WELLFLEET	100 1 1 1 1 1 1 1 1 1 1 1 1 1 1 1 1 1 1	-

WELLFLEET

CLINTON 'D' (23') JERRE AUSTIN	(774) 353-7385
D-TAILS (29') DAVID STAMATIS	(781) 706-0145
DON GATO (27') DAN CATALDO	(617) 794-2692
DRIFTER (25') PATRICK ORDUNG	(978) 870-6445
ERIN H (36') ROBERT HUSSEY	(508) 349-9663
JAC'S MATE (35') GEORGE MINISTERI	(508) 237-3289
MOLLY SUE (32') KEVIN COAKLEY	(508) 450-5705
SEA-ESTA (26') ROBERT ROMEO	(802) 274-0461
WEST ARROW (26') JOHN FITZGERALD	(508) 349-9227

WESTPORT

GRACEFUL DRIFTER (28') JAMES TURNER	(774) 251-4236
HAT TRICK (20') PARKER MAUCK	(508) 496-8682
LADY (23') RAY JARVIS	(401) 269-1563
LITTLE SISTER (31') JASON COLBY	(617) 755-3740
MAUS (20') MICHAEL RICHARDSON	(781) 708-6158
SHECAST (23') WILLIAM HASSAN	(617) 538-5262
WESTPORT RIVER OUTFITTER	S (241)
CARL MOBERG	
WHITE HORSE (26')	The state of the second
KYLE VIVEIROS	(774) 271-8156
YARMOUTH	
TANINOUTH	

3 DUKES (25')	
MARK SIMONDS(413)	750-8655


ALI J (20') CHRISTIAN HAYES (774) 836-55	544
ANTE MERIDIEM (23') KYLE WILEY(914) 443-70	643
AURORA ZAQ (35') SHANE QUENNEVILLE	016
EMMAJACK (35') MICHAEL HARNEY (508) 737-03	363
KATIE B (31') GORDON CAMPBELL	407
LYNDSY LIZ (33') RAYMOND RANSOM III(508) 737-3	162
MISS SAVANNAH (26') CORY FARRELL JR	399
PYTHIAS (25') DAMON BURDEN(305) 896-0	674
SAVAGE (23') JACK HARNEY(774) 328-0	016
SAVAGE (31') JACK HARNEY(774) 328-0	116
ST. PETE (23') DOUGLAS R. KLIMAVICH(508) 284-8	511
STEELN' TIME II (32') MICHAEL WOLINSKY	768
WENDY JEAN (35') CORY FARRELL JR	399

The Islands

AQUINNAH

QUICK PICK (31') BRIAN VANDERHOOP	(508) 645-9278
TOMAHAWK (35') WILLIAM VANDERHOOP	(508) 645-3201
CHILMARK	
FEATHER WEDGE (25') NICHOLAS WARBURTON	(774) 563-0181
FEMME FATALE (39') JENNIFER CLARKE	(508) 776-7286
MARY SEA (31') JONATHAN BOYD	(508) 645-3778
NOT NAMED (SCHNEIDER) (18') NATHANIEL SCHNEIDER	(508) 274-1102

EDGARTOWN



Guided Fishing Trips and Charters for Striped Bass • Bluefish • Bonito False Albacore • Fluke • Shark • Tuna



508-627-3909 • CoopsBaitandTackle.com

44 Massachusetts Recreational Saltwater Guide

(508) 627-2128	
(508) 415-1540	
(610) 587-0830	
(774) 563-9799	
(508) 274-1660	
(508) 962-7959	
	(508) 415-1540 (610) 587-0830 (774) 563-9799 (508) 274-1660

GOSNOLD

LISA G (23')	
RUSSELL WRIGHT	(208) 965-7362
WAHINI (23')	
IAV BORGES	(508) 801-4557

NANTUCKET

ABSOLUTE (40') BRIAN BORGESON	(508) 325-4000
ALBACORE (35') ROBERT DECOSTA	(508) 228-5074
ALTHEA K (35') PETER KAIZER	
HERBERT T (24') FRED TONKIN	
JUST DO IT TOO (34') MARC GENTHNER	
LILY (23') HAROLD HERRICK	
LISA LYNN (35')	
JONATHAN HOLDGATE	
JONATHAN HOLDGATE	
JOSH ELDRIDGE SAND BAR EXAM (19')	
MATTHEW REINEMO	(508) 221-4272
TYLER SCHULZ STARR FISH (35')	(508) 332-8117
JAMES STARR	(508) 221-0298
CARL BOIS	(508) 246-6210

OAK BLUFFS

MY BROTHER (38') HARVEY RUSSELL	(774) 836-7465
SKIPPER (45') JOHN POTTER	(508) 693-1238
TISBURY	
BEAMISH BOY (35') EDWARD RICE	(617) 869-9135

FISHSTICKS (26') KURT FREUND	(508) 951-5288
JO-B (32') LIAM MURPHY	(774) 563-9799
LOFTY (27') JOHN M. HOBBY JR.	(508) 654-0170

In-State (No Homeport)

UNKNOWN	
ANNALEE (22')	
ANNETTE CINGLE	(508) 524-3982



ATS A KEEPA (29') BARRY FRASER(508) 367-228	33
BABY (20') RAY JARVIS(401) 269-156	3
BETWEEN ALARMS (26') DOUGLAS EDMUNDS	16
BLACK DEVIL (23') DANIEL KEENAN	
BON TEMPS (27') NICHOLAS KATHMANN(508) 936-347	
BOONDOGGLE (19') ERIK CHRISTIANSEN	
CASSIDY MAE (25')	
CRAIG THATCHER	
DAMON SACCO	
GEORGE SILVEIRA(508) 922-511 DIG IT (23')	0
DAVID LOWELL(781) 363-915 FISHBONE (25')	2
JOHN CROBAR	70
FISHNET (26') MERRILL TRUE JR(508) 951-999	1
FISHON (26') RICHARD A BACON(617) 592-513	34
FISHUES 3 (21') ANTHONY FORTE(781) 951-408	80
FISHWORKS (23') RANDALL ROBERTS(413) 530-270	03
FLOUNDAH POUNDAH (24') CAMDEN FARIA(508) 525-192	22
JOANN LOUIE (26') EDWARD HOOD(781) 267-008	30
KELLY ANN (35') KEITH BAKER	
LAUREN C (35') SCOTT MCDOWELL	
LIVE WIRE (32') RICHARD J MARSHALL	
MATANZA (26')	
ANTHONY FORTE(781) 951-408 MEAT WAGON (35')	
CHRISTOPHER JAMES(774) 212-093 NAUSET (28')	6
JOE FRANCIS(508) 246-18 NOT NAMED (CUNNINGHAM) (24')	11
ALAN CUNNINGHAM	
ANDREW STEVENSON(781) 718-264	5
OUZO (20') NICK FONDULIS (781) 233-806	5
SHANTI (31') ROBERT HALLORAN (508) 246-002	22

SHOCKER (35') ANTHONY BELCULFINE(508) 735-3996
SNAPSHOT (28')
KIM ERIC KULIN
JOHN CHRISTIAN
TALECHASER (28') SCOTT BLAZIS
TRITON (31') STEVE CAMARA(508) 989-4852
UNREEL (27') NICK CANNATA(774) 238-8780
WINDER (30') DOMENIC PETRARCA(401) 207-4095

Out of State

ARCHANGEL (31') MICHAEL LITTLEFIELD	(401) 406-9555
B-HAGZ BAITS & ADVENTURES (24') BRANDON HAGOPIAN	
BEAST MOAD (23') KURT RIVARD	(401) 787-6921
C-DEVIL II (37') KELLY SMITH	(401) 374-1439
CHILLIN (32') SPENCER BODE	(508) 264-2176
CLASSY HOOKER (29') DARRIN HOWARD	
FISH4U (21') DANIEL BEDFORD	
FLIPPIN OUT (25') ROBERT SILVIA	(401) 529-2267
GAIL FRANCES (72') FRANCIS W BLOUNT	(401) 783-4988
GAMMY 1 (25') PETER FALLON	
ISLAND CURRENT III (64') CHRISTOPHER CULLEN	.(917) 417-7557
JACK HAMMER (32') JOHN CARPENTER	
LADY FRANCES (83') FRANCIS W BLOUNT	(401) 783-4988
NICE DAY TOO (59') TE-MING CHEN	
OLIVIA LEIGH (26') JON PERETTE	(781) 254-2821
PINWHEEL (55') TYLER MCLAUGHLIN	(603) 860-9010
REEL EZ (35') ROBERT TAYLOR	
SEVEN B'S V (80') RUSSEL BENN	

why get to save towing? the day

With 600+ boats in 300+ locations across the country, we're ready to rush to your aid when you need help on the water. One call and we're on the way to save your day.



owBoatU.S

Å

Details of services provided can be found online at BoatUS.com/Agree. TowBoatU.S. is not a rescue service. In an emergency situation, you must contact the Coast Guard or a government agency immediately.